



## TN - IAMWARM PROJECT

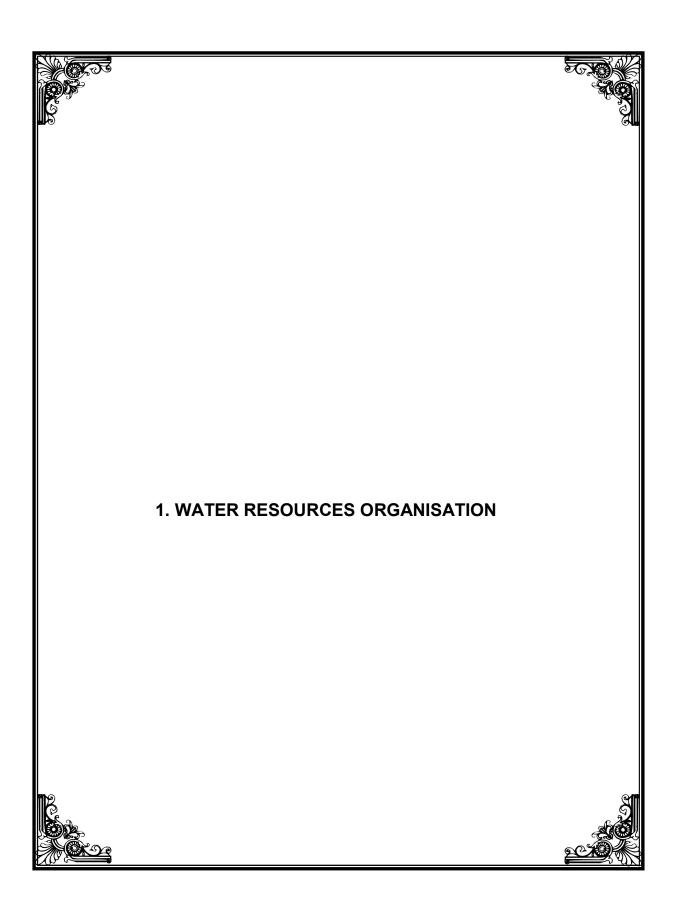
# **ARANIYAR SUB BASIN**


**DETAILED PROJECT REPORT** 



**WATER RESOURCES DEPARTMENT** 







#### 1.1 INTRODUCTION

#### 1.1.1 General

Agriculture is the dominant sector in the Indian economy. Tamil Nadu depends largely on the surface water irrigation as well as ground water irrigation. The state has used the surface and ground water potentials to the maximum limit and hence the future development and expansion depends only on the efficient and economical use of water potential and resources.

To achieve higher water use efficiency, it is necessary to improve and upgrade the existing conveyance system and also to introduce modern irrigation methods.

With the above objective, a comprehensive programme has been proposed with a Multi Disciplinary Approach.

### 1.1.2 Description of the Araniyar Sub Basin

The Araniar River is one of the sub basin in Chennai basin which is located in the Northen part of Chennai basin and Pulicat lake. The Araniar river originates near Karnetnagar in Nagiri hills of Chittur District of Andhra Pradesh at an altitude of 600m above MSL. The river runs in Andhra Pradesh for a distance of 65.20 Km up to Suruttapalli Anicut before entering into Tamil Nadu. Beyond this the river runs in Tamil Nadu is 66.40Km and finally confluence into Bay of Bengal near Pulicat. The river basin spreads with a total extent of 1470Sq.Km and out of which 763 Sq.Km lies in Tamil Nadu. This river segment in Tamil Nadu irrigates 174 irrigation tanks to an extent of 22319.115 Hectares.. The Araniyar sub basin is located between latitude of 13° 25 to 13° 15 and longitude of 79° 45 to 80° 20°.

## 1.1.3 Description of the Araniyar Sub-Basin

There is one Anicut and one dam in Andhra Pradesh state boundary and two anicuts in Tamilnadu namely Annappanaicken Kuppam Anicut (A.N.Kuppam) and Lakshmipuram Anicut across Araniyar. The total actual dependable run –off is 20.04 T.M.Cft/Sq.Mile. There is seasonal flow in the river during monsoon seasons. The Maximum discharge of the river so far measured is 22,224 cusecs.

Araniyar Sub Basin area in Tamil Nadu is 763 Sq km. The Taluks covered in this sub basin are Ponneri , Gummidipoondi and Uthukottai of Tiruvallur district.

												nnexur														
				<del></del>			Clu	sterwis	se/Infra	astr	ucturewis	se/villa	gewise	e- Con	vergen	ce 7	Γable □	<u> </u>	Τ		Т	Т				
CI	Infrastructure/T	Name of the	Tota	al Ayac	cut area in	n Ha.		Total	Area in Ha	la.	WRI	 D	Agrica	ulture	Horti cı	ulture	AE	D D	TN	AU	Agri.	Mark.	AH	ID	Fishe	eries
SI. No.	Infrastructure/T ank/Anicut	Cluster No.Revenue Villages	FI	PI	Gap Area	Permane nt Gap	Ayacut	WOP	WP	(Fo cus Cro p)	Activities	Nos. & Length	Activities	Nos./Ha.	Activities	Nos./ Ha.	Activities	Nos./H a.	Activities	Nos./H a.	Activities	Nos./Ha.	Activi ties	Nos ./Ha	Activiti es	Nos./ Ha.
	Name of Clust	ster : CLUSTER	NO .1																						,	
1	Ammambakkam Tank	Ammambakkam	14.325		1.955		16.280	14.325	16.280	0	Bund Sluice Recon Sluice Repair Weir Recon Weir Repair Sup. Channel Demarcation Culvert/ Inlet	760m 2 0 0 1 400m 1 1			AE V	15	ROTO Sp V Sp Pu	1 2 1	SRI RFP	2 5						
2	Ammambakkam Chellamma Tank	Ammambakkam	38.190		2.160		40.350	38.190	40.350	0	Bund Sluice Recon Sluice Repair Weir Recon Weir Repair Sup.Channel Demarcation Culvert/ Inlet	750m 1 0 0 1 500m 1					PTP Sp V	1 2	SRI RFP	10 10	Trainin g to WUA	1/ ( 0.50 lakhs )				
3	Avicheri Chitheri	Avicheri	51.530		4.705		56.235	51.530	56.235	0	Bund Sluice Recon Sluice Repair Weir Recon Weir Repair Sup.Channel Demarcation Culvert/ Inlet	700m 2 0 0 1 400m 1			AE V	5	DP Sp Pu	1 1	SRI RFP	15 15	Exposu re visit	1 ( 1.00 lakhs )				
4	Seethanjeri Tank	Ammambakkam	57.470		3.565		49.820	64.115	67.680	0	Bund Sluice Recon Sluice Repair Weir Recon Weir Repair Sup.Channel Demarcation Culvert/ Inlet	735m 2 0 0 1 300m 1 -			AE V	15	PT Sp V	1 2	SRI RFP GMD PFS	10 10 5 2						
5	Chellamakandigai Kanigalagunda	Ammambakkam			Joint						Bund Sluice Recon Sluice Repair Weir Recon Weir Repair Sup. Channel Demarcation Culvert/ Inlet	690m 1 0 0 1 400m 1 -					ROTO	1								

6 K	Kunipalayam Peddha Cheruvu	Gunipalayam	42.620	2.965	45.585	42.620	45.585	0	Bund Sluice Recon Sluice Repair Weir Recon Weir Repair Sup.Channel Demarcation Culvert/ Inlet	1067m 1 0 0 1 1000m 1		AE FR	10	Dr Fr	2	SRI RFP GMD GLP PFS	15 15 5 5 2						
7	Gunipalayam East Tank	Gunipalayam	45.960	6.210	52.170	45.960	52.170	0	Bund Sluice Recon Sluice Repair Weir Recon Weir Repair Sup.Channel Demarcation Culvert/ Inlet	1000m 2 0 0 1 1000m 1				PTP	1	SRI RFP GMD GLP PFS	15 15 5 5 2			CO 3	0.4		
8 Pe	ennalurpettai ninna Cheruvu	Pennalurpettai	59.605	10.06	79.665	69.605	79.665	0	Bund Sluice Recon Sluice Repair Weir Recon Weir Repair Sup.Channel Demarcation Culvert/ Inlet	1100m 2 0 0 1 1200m 1		AE FL	15	PT	1	SRI RFP GMD GLP IPTGN PFS	25 25 5 5 2	Comm odity group training	1/ ( 0.50 lakhs )				
9 Pe	ennalurpettai Big Tank	Pennalurpettai	102.87 5	24.54 0	127.41	102.87 5	127.41 5	0	Bund Sluice Recon Sluice Repair Weir Recon Weir Repair Sup.Channel Demarcation Culvert/ Inlet	712m 1 0 0 1 1100m 1 -		AE FR	10	MCT	1	SRI RFP GMD GLP IPTGN	10 10 5 5 5			CO 3	0.4	FSR	1
10 S	Srinivasapuram sthuri Naidukunda	Pennalurpettai							Bund Sluice Recon Sluice Repair Weir Recon Weir Repair Sup.Channel Demarcation Culvert/ Inlet	512m 1 0 0 1 700m 1 -				PT	1								
11 Sri	rinivasapuram Putheri	Pennalurpettai							Bund Sluice Recon Sluice Repair Weir Recon Weir Repair Sup.Channel Demarcation Culvert/ Inlet	700m 1 0 0 1 700m 1 -				PT	1								

12	Pudhucheri Tank	Pudhucheri	65.715	30.37	96.085	65.715	96.085	0	Bund Sluice Recon Sluice Repair Weir Recon Weir Repair Sup.Channel Demarcation Culvert/ Inlet	1707m 2 0 0 1 800m 1				FP PTP SpPu	1 1 1	SRI RFP GMD GLP IPT GN	50 50 10 5 5	Comm odity group training	1 ( 0.50 lakhs )	CO 3	0.4	FP	1
13	Athilivakkam Tank & Perumal odai	Athilivakkam	24.500	0.900	43.400	42.500	43.400	0	Bund Sluice Recon Sluice Repair Weir Recon Weir Repair Sup.Channel Demarcation Culvert/ Inlet	914m 2 0 0 1 1000m 1		AE V & AE FL	20 & 10	PT SpV	1 2	SRI RFP GMD GLP IPT GN	25 25 5 5 5						
14	Mamandur Kottavakkam Tank	Velakapuram	18.260	9.750	36.610	30.260	40.010	0	Bund Sluice Recon Sluice Repair Weir Recon Weir Repair Sup.Channel Demarcation Culvert/ Inlet	700m 2 0 0 1 1100m 1				PTP DP	1	SRI RFP GLP IPT GN PFS	15 15 5 5 2						
15	Mambakkam Tank	Mambakkam	188.36 5	16.52 0	204.885	188.36 5	204.88 5	0	Bund Sluice Recon Sluice Repair Weir Recon Weir Repair Sup.Channel Demarcation Culvert/ Inlet	1890m 6 0 0 1 1000m 1		AE FL	10	FP ROTO	1	SRI RFP GMD GLP IPTGN	10 10 5 5 5	Stiorag e godow n	1/ (4.00 lakhs)	F.C hola m	0.1	FP	1
16	Kalavai Tank	Kalavai	39.125	2.365	61.490	59.125	61.490	0	Bund Sluice Recon Sluice Repair Weir Recon Weir Repair Sup.Channel Demarcation Culvert/ Inlet	470m 1 0 0 1 1000m 1 -		AE V	20	PTP SPV	1 2	SRI RFP GLP IPTGN	10 10 5 5						
17	Peritivakkam Large & Small Tank	Perittivakkam	32.160	2.255	44.415	42.160	44.415	0	Bund Sluice Recon Sluice Repair Weir Recon Weir Repair Sup.Channel Demarcation Culvert/ Inlet	1640m 3 0 0 1 1000m 1		AE V	25	ROTO Sp V	1 2	SRI RFP GLP IPTGN	10 10 5 5						

18	Katchur Natteri	Katchur	377.94 0		13.91 5		391.855	377.94 0	391.85 5	0	Bund Sluice Recon Sluice Repair Weir Recon Weir Repair Sup.Channel Demarcation Culvert/ Inlet	2590m 3 0 0 1 6000m 1	40.01	AE V	20	PW Sp V	1 2	SRI RFP GMD GLP IPT GN	50 50 10 5	Collecti on centre	1/ (3.00 lakhs)	F.C hola m	0.4		
19	Pondavakkam Mukkani Thangal	Katchur	Joint	Joint	Joint		Joint	Joint	joint	0	Bund Sluice Recon Sluice Repair Weir Recon Weir Repair Sup.Channel Demarcation Culvert/ Inlet	680m 1 0 0 1 400m 1		AE FL	35										
20	Velekapuram Big Tank	Velakapuram	69.300		15.47 0		124.770	109.30	124.77 0	0	Bund Sluice Recon Sluice Repair Weir Recon Weir Repair Sup.Channel Demarcation Culvert/ Inlet	1100m 3 0 0 1 1300m 1		AE V	30	PT PW Sp V	1 1 2	SRI RFP GMD GLP IPTGN	15 15 5 5 5	Trainin g to WUA	1/ (0.50 lakhs)			AIT	1
21	Velekapuram Nagaleri	Velakapuram	68.700		13.27 5		81.975	68.700	81.975	0	Bund Sluice Recon Sluice Repair Weir Recon Weir Repair Sup.Channel Demarcation Culvert/ Inlet	1646m 1 0 0 2 1200m 1		AE FL	20	ROTO	1	SRI RFP GLP IPTGN	10 10 5 5			F.C hola m	0.2		
	Total	1574.265	1296.6 40		160. 980	0.000	1553.0 05	1413. 285	1574. 265	0. 00 0	Bund Sluice Recon Sluice Repair Weir Recon Weir Repair Sup.Channel Demarcation Culvert/ Inlet	22063m 40 0 0 22 22500m 21 4		AE, V , FL&FR	230	PT PW Sp V ROTO	44	SRI RFP GMD GLP PFV OF IPT GN	312 312 75 75 30 15 75	Storag eGodo wn,Co mmodit y grouptr aining, Trainin gtoWU A	6	Co 3 &F. Cho lam	1.9	FSR AIT FP	4
	Name of Clus	ter : CLUSTER	NO .2																						
1	Suruttapalli Anicut		-	-	-	-	-	-	-	-	Sup.channel Sup.chl lining Demarcation Culvert/ Inlet	14000m 900m 1 2													

														ı	1										
2	Latchivakkam Tank	Latchivakkam			11.39 0	171.	940	160.55 0	171.94 0	0	Bund Sluice Recon Sluice Repair Weir Recon Weir Repair Sup.Channel Demarcation Culvert/ Inlet	2012m 3 0 0 2 200m 1		AE FR,V,FL	3+13 +5= <b>2</b> <b>1</b>	FP PT DP Dr Fr Sp V	1 1 1 2 2							FP	1
3	Perandur Tank	Perandur			34.08 5	268.	390	234.30 5	268.39 0	0	Bund Sluice Recon Sluice Repair Weir Recon Weir Repair Sup.Channel Demarcation Culvert/ Inlet	2426m 5 0 0 2 900m 1		AE FR,V,FL	2+13 +3= <b>1</b> <b>8</b>	FP ROTO PT Sp V	1 1 1 2			Exposu re visit	1/ (1.00 lakhs)	CO 3	0.1	FP	1
4	Senjiagaram Tank	Senjiagaram	58.320		28.45 0	136.	770	108.32 0	136.77 0	0	Bund Sluice Recon Sluice Repair Weir Recon Weir Repair Sup.Channel Demarcation Culvert/ Inlet	945m 1 0 0 1 1700m 1		AE	8+15	PTP PW Sp V	1 1 2	SRI RFP GMD GLP PFV OF IPT GN	30 30 5 5 2 1 5	Comm odity group training	1/(0.50 lakhs)			-	
5	Senjiagaram Odai Thangal										Bund Sluice Recon Sluice	1067m 2 0		FR,V,FL	+2= <b>2</b> <b>5</b>										
6	Senjiagaram Singilikuppam Tank	Senjiagaram	Joint	Joint	Joint	Jo	nt	Joint	Joint	Joi nt	Repair Weir Recon Weir Repair Sup.Channel Demarcation Culvert/ Inlet	0 2 1700m 2 2				SpV	2								
7	Uthukottai Hissa Tank	Uthukottai, Tharatchi, Perandur			27.84 5	342.	290	314.44 5	342.29 0	0	Bund Sluice Recon Sluice Repair Weir Recon Weir Repair Sup.Channel Demarcation Culvert/ Inlet	1910m 6 0 0 1 3400m 1		AE FR,V,FL	5+28 +10= <b>43</b>	ROTO PT Dr Fr	1 1 2					CO 3	0.4	AIT	1
8	Kakkavakkam Hissa Tank	Kakkavakkam, Vannankuppam, Thottaredykuppa m, Tholavedu, paruthimenikuppa m, Thandalam.	56.155		100.8	540.	955	440.15 5	540.95 5	0	Bund Sluice Recon Sluice Repair Weir Recon Weir Repair Sup.Channel Demarcation Culvert/ Inlet	2652m 4 0 0 2 800m 1		AE FR,V,FL	10+2 5+5= <b>40</b>			SRI RFP GMD GLP PFV OF IPT GN	50 50 10 5 2 1 5			F.C hola m	0.4	FP AIT	1 1
9	Soolaimeni Thudapatheri	Soolaimeni	22.605		17.68 5	40.2	90	22.605	40.290	0	Bund Sluice Recon Sluice Repair Weir Recon Weir Repair Sup.Channel Demarcation Culvert/ Inlet	1265m 1 0 0 1 600m 1		AE FR,V	5+15 = <b>20</b>	FP PTP PT DP Dr Fr Sp Ja Sp V	1 1 1 1 2 2 2	SRI RFP GMD GLP OF PFV IPT GN	30 30 10 5 1 2 5						

10 Seng	garai Hissa Tank	Sengarai	181.34 0		56.52 0	281.86	225.34 0	281.86 0	0	Bund Sluice Recon Sluice Repair Weir Recon Weir Repair Sup.Channel Demarcation Culvert/ Inlet	2499m 3 0 0 1 600m 1		AE	4+20	ROTO PTP Dr Fr	1 1 2	SRI RFP GMD GLP OF PFV IPT GN	30 30 10 5 1 2	Cluster level training	1/ (1.00 lakhs)		AIT	1
11 Se Amm	engarai naneri Tank	Sengarai	Joint	Joint	Joint	Joint	Joint	Joint	0	Bund Sluice Recon Sluice Repair Weir Recon Weir Repair Sup.Channel Demarcation Culvert/ Inlet	314m 1 0 0 1 500m 1		FR,V	=24	MCT Dr Fr	1 2							
12 Se Ayya	engarai aneri Tank	Sengarai	Joint	Joint	Joint	Joint	Joint	Joint	0	Bund Sluice Recon Sluice Repair Weir Recon Weir Repair Sup.Channel Demarcation Culvert/ Inlet	762m 1 0 0 1 2800m 1												
	avakkam ssa Tank	Palavakkam	32.160		10.89 5	103.05	92.160	103.05 5	0	Bund Sluice Recon Sluice Repair Weir Recon Weir Repair Sup.Channel Demarcation Culvert/ Inlet	1707m 2 0 0 2 1200m 1						SRI RFP GMD GLP IPT GN	50 50 10 5				FSR	1
14 Errak	Sirunai kulam Tank	Palavakkam	Joint	Joint	Joint	Joint	Joint	Joint		Bund Sluice Recon Sluice Repair Weir Recon Weir Repair Sup.Channel Demarcation Culvert/ Inlet	360m 1 0 0 1 700m 1		AE FR,V,FL	±2− <b>2</b>	ROTO PT Dr Fr	1 1 2							
15 K	avakkam (uppam Thangal	Palavakkam	Joint	Joint	Joint	Joint	Joint	Joint		Bund Sluice Recon Sluice Repair Weir Recon Weir Repair Sup.Channel Demarcation Culvert/ Inlet	550m 2 0 0 1 700m 1								Collecti on centre	1/ (3.00 lakhs)			

	Total	1885.550	350.58 0	287 670		1885.5 50	1597. 880	1885. 550	0. 00 0	Bund Sluice Recon Sluice Repair Weir Recon Weir Repair Sup.Channel sup.chl lining Demarcation Culvert/ Inlet	18469m 32 0 0 18 29800m 900m 15 16		AE, V , FL&FR	218	FP PTP PT DP Dr Fr Sp Ja Sp V	43	SRI RFP GMD GLP PFV OF IPT GN	200 200 25 25 10 5 25	Expo.Vi sit,Com modity grouph training , Clus. Levl.Tr aining & colln. Centr.	4	Co 3 &F. Cho lam	0.5	FSR AIT FP	7
	Name of Clust	er : CLUSTER	NO .3																					
1	82. Panapakkam Tank	82. Panapakkam	79.250	20.00	77.275	176.525	79.250	99.250	77 .2 75	Bund Sluice Recon Sluice Repair Weir Recon Weir Repair Sup.Channel Demarcation Culvert/ Inlet	2735m 2 0 0 2 300m 1		AE FR,V	2+15 = <b>17</b>	PT DR Fr Sp Pu	1 2 1	SRI RFP GLP IPTGN	10 10 5 5	District level training	1/ (1.00 lakhs)			FSR	1
2	Alapakkam Tank	Alapakkam	36.705	1.84	)	74.545	72.705	74.545	0	Bund Sluice Recon Sluice Repair Weir Recon Weir Repair Sup.Channel Demarcation Culvert/ Inlet	760m 2 0 0 1 1200m 1		AE V	5	PT Sp V	1 2	SRI RFP GLP IPTGN	10 10 5 5						
3	Enambakkam Tank	Enambakkam	19.215	3.26	5	72.480	69.215	72.480	0	Bund Sluice Recon Sluice Repair Weir Recon Weir Repair Sup.Channel Demarcation Culvert/ Inlet	1567m 3 0 0 1 2000m 1		AE V,FL	21+1 0= <b>31</b>	ROTO PW Sp Ja	1 1 2	SRI RFP GMD GLP IPT GN	50 50 10 5						
4	Kalpattu Tank	Kalpattu		7.70	)	92.570	84.870	92.570	0	Bund Sluice Recon Sluice Repair Weir Recon Weir Repair Sup.Channel Demarcation Culvert/ Inlet	1360m 4 0 0 4 1700m 1		AE V,FL	12+5 = <b>17</b>	DP Sp Pu	1								
5	Malandur Tank	Malandur		12.8 0	3	108.085	95.205	108.08 5	0	Bund Sluice Recon Sluice Repair Weir Recon Weir Repair Sup.Channel Demarcation Culvert/ Inlet	900m 2 0 0 1 1200m 1		AE V	10	PT Sp V	1 2								

6	Panapakkam Chitheri	82. Panapakkam	45.360	:	22.60		77.960	55.360	77.960	0	Bund Sluice Recon Sluice Repair Weir Recon Weir Repair Sup.Channel Demarcation Culvert/ Inlet	2422m 3 0 0 1 2400m 1				ROTO	1	SRI RFP GMD GLP IPTGN	15 15 5 5						
7	Vadamadurai Tank	Vadamadurai	383.01 0		127.9 90		601.000	473.01 0	601.00		Bund Sluice Recon Sluice Repair Weir Recon Weir Repair Sup.Channel Demarcation Culvert/ Inlet			AE V	3	FP MCT SPV	1 1 2	SRI RFP GLP IPTGN	10 10 5 5	district level training	1/ (1.00 lakhs)	CO 3	0.4	FP AIT	1 1
8	Manjankaranai Tank	Manjankaranai	55.200		10.85	2.00	89.030	76.180	87.030	2	-	-				PTP Sp gr	1 1								
9	Ariyapakkam Tank	Athupakkam		,	9.050		53.700	44.650	53.700		Bund Sluice Recon Sluice Repair Weir Recon Weir Repair Sup.Channel Demarcation Culvert/ Inlet			AE V,FL,	16+1 0= <b>26</b>	ROTO	1								
10	Athupakkam Tank	Athupakkam		:	20.10		119.250	99.150	119.25 0	0	Bund Sluice Recon Sluice Repair Weir Recon Weir Repair Sup.Channel Demarcation Culvert/ Inlet			AE V,FL	6+18 = <b>24</b>	PW SpJa	1 2	SRI RFP GMD GLP PFV OF IPT GN	50 50 10 5 2 1 5					FSR	1
11	Kannigaipair Tank	Kannigaipair	438.20 0	,	40.00	81.53	559.730	438.20 0	478.20 0	81 .5 3	Bund Sluice Recon Sluice Repair Weir Recon Weir Repair Sup.Channel Demarcation Culvert/ Inlet	1		AE V,FL	6+15 = <b>21</b>	PTP MCT	1 1	SRI RFP GMD GLP PFV OF IPT GN	50 50 10 5 2 1 5	Storag e godow n	1/ (4.00 lakhs)			AIT	1
12	Manjankaranai Small Tank	Manjankaranai	16.770	;	20.00	19.65	116.420	76.770	96.770	19 .6 5	Bund Sluice Recon Sluice Repair Weir Recon Weir Repair Sup.Channel Demarcation Culvert/ Inlet	1 1500m 1				PT	1	SRI RFP GMD GLP OF PFV IPT GN	30 30 10 5 1 2 5			F.C hola m	0.1		

13	43. Panapakkam Tank	43. Panapakkam	139.55 5	10.6 5	9	150.250	139.55 5	150.25 0	0	Bund Sluice Recon Sluice Repair Weir Recon Weir Repair Sup.Channel Demarcation Culvert/ Inlet	2256m 4 0 0 1 3000m 1		AE V	10	FP PTP	1 1	SRI RFP GMD GLP OF PFV IPT GN	30 30 10 5 1 2 5					FP AIT	1 1
14	Sennankaranai Tank	Sennankaranai	37.285	8.54	)	125.825	117.28 5	125.82 5	0	Bund Sluice Recon Sluice Repair Weir Recon Weir Repair Sup.Channel Demarcation Culvert/ Inlet	1244m 2 0 0 1 3200m 1		AE V,FL	11+6 = <b>1</b> 7	ROTO Sp gr	1	SRI RFP GMD GLP OF PFV IPT GN	30 30 10 5 1 2						
	Total	2417.370	1250.5 50	315 510		2417.3 70	1921. 405	2236. 915	18 0. 45 5	Bund Sluice Recon Sluice Repair Weir Recon Weir Repair Sup.Channel Demarcation Culvert/ Inlet	24551m 36 0 0 21 26700m 14 14		AE, V , FL&FR	181	FP PTP PT DP Dr Fr Sp Ja Sp V	34	SRI RFP GMD GLP PFV OF IPT GN	270 270 45 45 18 9 45	Storag e Godow n & Dist. Level training	3	Co 3 &F. Cho lam	0.5	FSR AIT FP	7
	Name of Clust	ter : CLUSTER	NO .4																					
1	Arani Tank	Arani	148.05 0	35.5 0	3	245.630	210.10	245.63 0	0	Bund Sluice Recon Sluice Repair Weir Recon Weir Repair Sup. Channel Demarcation Culvert/ Inlet	3565m 2 2 0 2 3000m 1		AE FR,V	5+13 0= <b>13</b> <b>5</b>			SRI RFP GMD GLP PFS	15 15 5 5 2	Officer' s level training	1/ (1.00 lakhs)	CO 3	0.5		
2	Chinnambedu Large Tank	Chinnambedu	446.78 0	64.5	3	670.620	606.09	670.62 0	0	Bund Sluice Recon Sluice Repair Weir Recon Weir Repair Sup.Channel Demarcation Culvert/ Inlet	5820m 3 4 0 2 4600m 1 5		AE FR, V	10+4 0= <b>50</b>	PT Dr Fr	1 4	SRI RFP GMD GLP PFS	15 15 5 5 2	Storag e godow n	1/ (4.00 lakhs)	F.C hola m	0.5		
3	Chinnambedu Small Tank	Chinnambedu	28.070	6.92	)	46.140	39.220	46.140	0	Bund Sluice Recon Sluice Repair Weir Recon Weir Repair Sup.Channel Demarcation Culvert/ Inlet	1385m 0 2 0 1 500m 1		AE FR, V	5+32 = <b>37</b>	PTP Dr Fr	1 4	SRI RFP GMD GLP IPTGN PFS	25 25 5 5 5 2	Agri busines s centre	1/(25.00 lakhs)				

4	Durainallur Tank	Durainallur	44.980	18.85 0		79.630	60.780	79.630	0	Bund Sluice Recon Sluice Repair Weir Recon Weir Repair Sup.Channel Demarcation Culvert/ Inlet	1995m 0 2 0 1 2000m 1		AE FR, V	10+3 9= <b>49</b>	DP	1	SRI RFP GMD GLP IPTGN	15 15 5 5	Collecti on centre	1/(3.00 lakhs)			
5	Peravallur Tank	Peravallur	48.080	8.860	3.00	73.375	68.270	77.130	3	Bund Sluice Recon Sluice Repair Weir Recon Weir Repair Sup.Channel Demarcation Culvert/ Inlet	-				ROTO Dr Fr	1 2	SRI RFP GLP IPTGN	10 10 5 5				AIT	1
6	Kilmeni Tank	Kilmeni	46.250	13.84 5		79.005	65.160	79.005	0	Bund Sluice Recon Sluice Repair Weir Recon Weir Repair Sup.Channel Demarcation Culvert/ Inlet	1630m 0 2 0 2 1700m 1		AE FR, V	5+29 = <b>34</b>	ROTO	1	SRI RFP GLP IPT GN PFS	15 15 5 5 2					
7	Perunjeri Tank	Perunjeri	25.630	37.27 5		73.375	36.100	73.375	0	Bund Sluice Recon Sluice Repair Weir Recon Weir Repair Sup.Channel Demarcation Culvert/ Inlet	590m 2 0 0 1 500m 1		AE V	28			SRI RFP GMD GLP IPTGN	10 10 5 5 5					
8	Pondavakkam Pudhu Eri	Pondavakkam	30.960	7.590		50.590	43.000	50.590	0	Bund Sluice Recon Sluice Repair Weir Recon Weir Repair Sup.Channel Demarcation Culvert/ Inlet	1435m 2 0 0 1 500m 1		AE FR, V	5+14 3= <b>14</b> 8	FP PTP Sp V	1 1 2	SRI RFP GLP IPTGN	10 10 5 5	Village meetin g	1/(0.50 lakhs)		FP	1
9	Vadakkunallur Tank	Vadakkunallur	52.990	1.685		81.655	79.970	81.655	0	Bund Sluice Recon Sluice Repair Weir Recon Weir Repair Sup.Channel Demarcation Culvert/ Inlet	1845m 1 0 0 1 500m 1		AE FR, V	5+30 = <b>35</b>	PTP SP Pu	1	SRI RFP GMD GLP IPT GN	25 25 5 5 5					
10	Vairavankuppam Tank	Vairavankuppa m	22.420	1.245		18.240	39.995	41.240	0	Bund Sluice Recon Sluice Repair Weir Recon Weir Repair Sup.Channel Demarcation Culvert/ Inlet	1675m 1 1 1 0 500m 1		AE V	15	PW	1	SRI RFP GLP IPT GN PFS	15 15 5 5 2	Village meetin g	1/(0.50 lakhs)			

11	Akkarapakkam Tank	Akkarapakkam	106.60 5	26. <sup>-</sup> 0	6	174.275	148.11 5	174.27 5	0	Bund Sluice Recon Sluice Repair Weir Recon	2580m 3 1 1		AE FR,V	20+1 0= <b>30</b>	Sp PU	2	SRI RFP GMD GLP	10 10 5 5						
										Weir Repair Sup.Channel Demarcation Culvert/ Inlet Bund	1500m 1 -						IPTGN	5						
12	Rallapadi Tank	Rallapadi	42.760	7.40	5	66.785	59.380	66.785	0	Sluice Recon Sluice Repair Weir Recon Weir Repair Sup.Channel Demarcation Culvert/ Inlet	1075m 0 1 0 1 600m 1		AE V,FL,FR	25+2 +2= <b>2</b> <b>9</b>	ROTO	1	SRI RFP GLP IPTGN	10 10 5 5	Village meetin g	1/(0.50 lakhs)				
13	Thirunilai Tank	Thirunilai	57.855	11.3	7	93.635	82.365	93.635	0	Bund Sluice Recon Sluice Repair Weir Recon Weir Repair Sup.Channel Demarcation Culvert/ Inlet	2560m 1 1 0 1 400m 1		AE FR,V,FL	12+1 0+1= <b>23</b>	PTP	1	SRI RFP GMD GLP IPTGN	10 10 5 5 5	Village meetin g	1/(0.50 lakhs)			-	
14	Pudhuvoyal Tank	Pudhuvoyal	87.880	5.20	0 28.08	145.345	112.06 5	117.26 5	28 .0 8	Bund Sluice Recon Sluice Repair Weir Recon Weir Repair Sup.Channel Demarcation Culvert/ Inlet	1705m 1 0 0 1 1800m 1		AE FR	25	PT Dr Fr	1 2	SRI RFP GMD GLP PFS	15 15 5 5 2						
	Total	1928.055	1189.3 10	24/ 36		1898.3 00	1650. 610	1896. 975	31 .0 80	Bund Sluice Recon Sluice Repair Weir Recon Weir Repair Sup.Channel Demarcation Culvert/ Inlet	27860m 16 16 2 15 18100m 13 7		AE, V , FL&FR	638	FP PTP PT DP Dr Fr Sp Ja Sp V	29	SRI RFP GMD GLP PFV OF IPT GN	280 280 70 70 28 14 70	Off.leve I Trai.,St orage Godow n,Agri. Buisn. Cent., collecti on cetr.& Vill. Meet.	8	Co 3 &F. Cho lam	1	AIT FP	2
	Name of Clus	ter : CLUSTER	NO 5																					
1	Bandikavanur Big Tank	Bandikavanur	29.435	21.	6	55.105	33.945	55.105	0	Bund Sluice Recon Sluice Repair Weir Recon Weir Repair Sup.Channel Demarcation Culvert/ Inlet	1405m 0 2 1 1 300m 1		AE V	20	ROTO Dr Fr	1 2	SRI RFP GMD GLP PFS	15 15 5 5 2					-	

2	Bandikavanur Chitheri	Bandikavanur	37.380	5.090	58.490	53.400	58.490	0	Bund Sluice Recon Sluice Repair Weir Recon Weir Repair Sup.Channel Demarcation Culvert/ Inlet	585m 0 1 0 1 500m 1	AE, V	10	PT Dr Fr	1 2	SRI RFP GMD GLP PFS	15 15 5 5 2					 
3	Maduravasal Tank	Maduravasal	110.22 5	39.10 0	196.525	157.42 5	196.52 5	0	Bund Sluice Recon Sluice Repair Weir Recon Weir Repair Sup.Channel Demarcation Culvert/ Inlet	3210m 3 1 0 1 1700m 1	AE FR,V	8+10 = <b>18</b>	PTP Sp Pu	1 1	SRI RFP GMD GLP IPTGN PFS	25 25 5 5 5 2					 
4	Panayancheri Tank	Panayancheri	122.92 0	28.70 5	184.305	155.60 0	184.30 5	0	Bund Sluice Recon Sluice Repair Weir Recon Weir Repair Sup.Channel Demarcation Culvert/ Inlet	3710m 1 2 0 1 4300m 1	AE FR,V,FL	4+15 +3= <b>2</b> <b>2</b>	MCT	1	SRI RFP GMD GLP PFS	15 15 5 5 2	Village meetin g	1/(0.50 lakhs)			 
5	Velapakkam Tank	Velapakkam	54.875	32.60 5	108.820	76.215	108.82	0	Bund Sluice Recon Sluice Repair Weir Recon Weir Repair Sup.Channel Demarcation Culvert/ Inlet	1680m 0 1 1 0 1100m 1	AE FR,V	2+10 = <b>12</b>	ROTO	1	SRI RFP GMD GLP IPTGN PFS	25 25 5 5 5 2	Village meetin g	1/(0.50 lakhs)	F.C hola m	0.5	 
6	Karani Tank	Karani	47.680	3.280	74.070	70.790	74.070	0	Bund Sluice Recon Sluice Repair Weir Recon Weir Repair Sup.Channel Demarcation Culvert/ Inlet	1905m 2 1 0 1 2000m 1	AE FR	10	PT	1							 
7	Mangalam Tank	Mangalam	20.280	1.160	42.550	41.390	42.550	0	Bund Sluice Recon Sluice Repair Weir Recon Weir Repair Sup.Channel Demarcation Culvert/ Inlet	1950m 0 2 0 1 500m 1	AE V,FR	26+1 0 <b>=36</b>	DP Sp gr	1 1	SRI RFP GMD GLP PFS	15 15 5 5 2					 

8	Nelvoy Tank	Nelvoy	86.285	21.58	144.675	123.09 5	144.67 5	0	Bund Sluice Recon Sluice Repair Weir Recon Weir Repair Sup.Channel Demarcation Culvert/ Inlet	1980m 0 2 0 1 1615m 1	AE FL,FR	40+2 0 <b>=60</b>	PTP Dr Fr	1 2	SRI RFP GMD GLP PFS	15 15 5 5 2	Village meetin g	1/(0.50 lakhs)			 
9	Paleswaram Tank	Paleswaram	47.315	0.650	67.295	66.645	67.295	0	Bund Sluice Recon Sluice Repair Weir Recon Weir Repair Sup.Channel Demarcation Culvert/ Inlet	1100m 2 0 0 1 500m 1	AE V,FR	26+5 <b>=31</b>	ROTO	1	SRI RFP GMD GLP IPTGN PFS	25 25 5 5 5 2					 
10	Serpedu Tank	Serpedu	72.580	12.81	85.390	72.580	85.390	0	Bund Sluice Recon Sluice Repair Weir Recon Weir Repair Sup.Channel Demarcation Culvert/ Inlet	900m 0 1 0 1 500m 1	AE V,FR	19+4 0 <b>=59</b>	PW Dr Fr Sp V	1 2 2	SRI RFP GMD GLP IPT GN	25 25 5 5 5					 
11	Kadanallur Tank	Kadanallur	34.745	5.070	52.895	47.825	52.895	0	Bund Sluice Recon Sluice Repair Weir Recon Weir Repair Sup.Channel Demarcation Culvert/ Inlet	1200m 1 0 0 1 500m 1	AE FR,V,FL	3+4+ 1= <b>8</b>	PT Sp Pu	1	SRI RFP GLP IPT GN PFS	15 15 5 5 2					 
12	Amirthanallur Tank	Amirthanallur	87.330	16.56 0	146.040	129.48	146.04 0	0	Bund Sluice Recon Sluice Repair Weir Recon Weir Repair Sup.Channel Demarcation Culvert/ Inlet	2285m 3 2 0 1 500m 1	AE FR,V,FL	6+4+ 1= <b>11</b>	Dr Ro Sp Ja	5 2	SRI RFP GMD GLP IPTGN	10 10 5 5 5					 
13	Mukkarambakka m Tank	Mukkarambakka m	112.42 0	12.79 0	171.040	158.25 0	171.04 0	0	Bund Sluice Recon Sluice Repair Weir Recon Weir Repair Sup.Channel Demarcation Culvert/ Inlet	803m 2 0 2 2 1500m 1	AE V,FL,FR	21+3 8+20 = <b>79</b>	PTP Dr FR	1 2	SRI RFP GLP IPTGN	10 10 5 5	Village meetin g	1/(0.50 lakhs)	CO 3	1	 

	Total	1387.200	863.47 0	2	200. 560	0.000	1387.2 00	1186. 640	1387. 200	0. 00 0	Bund Sluice Recon Sluice Repair Weir Recon Weir Repair Sup.Channel Demarcation Culvert/ Inlet	22713m 14 15 2 13 15515m 13 3		AE, V , FL&FR	306	FP PTP PT DP Dr Fr Sp Ja Sp V	34	SRI RFP GMD GLP PFV OF IPT GN	160 160 55 55 22 11 55	Village meetin g	4	Co 3 &F. Cho lam	1.5	-	-
	Name of Clust	er : CLUSTER	NO .6																						
1	A.N. Kuppam Tank	A.N. Kuppam	116.06 0	1	7.37 5		133.435	116.06 0	133.43 5	0	Bund Sluice Recon Sluice Repair Weir Recon Weir Repair Sup.Channel Demarcation Culvert/ Inlet	2440m 1 0 0 2 2500m 1 3		AE V,FR	42+1 2= <b>54</b>	FP PTP	1 1	SRI RFP GMD GLP IPT GN	25 25 5 5 5					FP	1
2	Erukkuvoy Tank	Erukkuvoy, Manali	510.80 0		253.8 65		764.665	510.80 0	764.66 5	0	Bund Sluice Recon Sluice Repair Weir Recon Weir Repair Sup.Channel Demarcation Culvert/ Inlet	1770m 1 0 0 1 1500m 1		AE V,FL,FR	41+6 +65= <b>112</b>	PTP Dr Fr Dr Ro	1 2 5	SRI RFP GMD GLP IPT GN	25 25 5 5 5						
3	Gummidipoondi Hissa Large	GPD, Verkadu	165.47 0	3.	5.75 0		501.220	465.47 0	501.22	0	Bund Sluice Recon Sluice Repair Weir Recon Weir Repair Sup.Channel Demarcation Culvert/ Inlet	3750m 2 0 0 2 6000m 1		AE FR	25	MCT Sp gr	1 1	SRI RFP GLP IPT GN PFS	15 15 5 5 2			CO 3	0.5	AIT	1
4	Gummidipoondi Perumanjaneri	Palaya GPD	62.370	2	2.040	6.040	80.450	72.370	74.410	6. 04	Bund Sluice Recon Sluice Repair Weir Recon Weir Repair Sup.Channel Demarcation Culvert/ Inlet	700m 1 0 0 1 800m 1 -				PW	1	SRI RFP GMD GLP IPTGN	10 10 5 5 5						
5	Kannalur Pudhu Eri	Kannalur	24.430	2	3.38 5		67.815	44.430	67.815	0	Bund Sluice Recon Sluice Repair Weir Recon Weir Repair Sup.Channel Demarcation Culvert/ Inlet	1920m 1 0 0 1 1000m 1				Sp Pu	1	SRI RFP GLP IPTGN	10 10 5 5						

6	Kanagambakka m Tank	Kanagambakka m				40.500	40.500	40.500	0	Bund Sluice Recon Sluice Repair Weir Recon Weir Repair Sup.Channel Demarcation Culvert/ Inlet	1100m 2 0 0 1 -		AE V	3	DP	1					
7	Kollur Tank	Kollur				42.110	42.110	42.110	0	Bund Sluice Recon Sluice Repair Weir Recon Weir Repair Sup.Channel Demarcation Culvert/ Inlet	1300m 1 0 0 1 - -		AEV	3							
8	Kilikodi Tank	Kilikodi	53.980	85.00 0		204.980	119.98 0	204.98	0	Bund Sluice Recon Sluice Repair Weir Recon Weir Repair Sup.Channel Demarcation Culvert/ Inlet	2480m 1 0 0 1 - -				ROTO	1	SRI RFP GMD GLP IPT GN	25 25 5 5 5			
9	Kilmudalambedu Tank	Kilmudalambed u	140.06	30.00 0	30.005	210.065	150.06 0	180.06 0	30 .0 05	Bund Sluice Recon Sluice Repair Weir Recon Weir Repair Sup.Channel Demarcation Culvert/ Inlet	3800m 2 0 0 1 500m 1 2		AE FR	14	PTP Dr Su	1 2	SRI RFP GLP IPT GN PFS	15 15 5 5 2		AIT	1
10	Panpakkam Large Tank	Downstalland	29.410	34.90 0		139.810	104.91 0	139.81 0	0	Bund Sluice Recon Sluice Repair Weir Recon Weir Repair Sup.Channel Demarcation Culvert/ Inlet	2740m 1 0 0 1 - 2		AE ED	45	Dr Su	2	SRI RFP GLP IPT GN PFS	15 15 5 5 2			
11	Panpakkam Small Tank	- Panpakkam	5.000			45.000	45.000	45.000	0	Bund Sluice Recon Sluice Repair Weir Recon Weir Repair Sup.Channel Demarcation Culvert/ Inlet	1000m 1 0 0 1 1000m 1 -		AE FR	15	Dr Fr	2	SRI RFP GMD GLP IPTGN	10 10 5 5 5			
12	Peruvoyal Tank	Peruvoyal		13.00 0		123.000	110.00 0	123.00 0	0	Bund Sluice Recon Sluice Repair Weir Recon Weir Repair Sup.Channel Demarcation Culvert/ Inlet	2330m 1 0 0 1 - 1 1		AE FR	18	ROTO	1					

13	Peruvoyal Putheri	Peruvoyal			3.000		66.070	63.070	66.070	0	Bund Sluice Recon Sluice Repair Weir Recon Weir Repair Sup.Channel Demarcation Culvert/ Inlet	1580m 1 0 0 1 - 1		AE FR	10	PT Sp Pu	1 1								
14	Melmudalambed u Tank	Melmudalamb edu	124.20 0		32.55 0		203.000	170.45 0	203.00	0	-	-				ROTO	1	SRI RFP GMD GLP IPT GN	25 25 5 5 5						
15	Palavakkam Tank	Palavakkam	109.45 0		29.65		185.750	156.10 0	185.75 0	0	-	-				PT SpPu	1	SRI RFP GLP IPT GN PFS	15 15 5 5 2					AIT	1
	A.N. KUPPAM ANICUT		-	-	-	-	-	-	-	-	Anicut repair Sup.Channel Demarcation	1 16000m 1													
	Total	2807.870	1341.2 30		560.5 15	36.045	2807.87 0	2211.3 10	2771.8 25	36 .0 45	Bund Sluice Recon Sluice Repair Weir Recon Weir Repair Sup.Channel Demarcation Culvert/ Inlet Anicut repair	26910m 16 0 0 15 28300m 14 7		AE, V , FL&FR	254	FP PTP PT DP Dr Fr Sp Ja Sp V	29	SRI RFP GMD GLP PFV OF IPT GN	200 200 50 50 20 10	-	-	Co 3	0.5	AIT FP	4
	Name of Clus	ter : CLUSTER	NO .7																						
1	Athupakkam Large Tank		124.00		10.00		175.955	104.07	475.05		Bund Sluice Recon Sluice Repair Weir Recon Weir Repair Sup.Channel Demarcation Culvert/ Inlet	670m 2 0 0 1 -		45	20.0	MCT Sp V	1 2								
2	Athupakkam kanna Putheri	Athupakkam	134.92 0		10.98 5		Joint	164.97 0	175.95 5	0	Bund Sluice Recon Sluice Repair Weir Recon Weir Repair Sup.Channel Demarcation Culvert/ Inlet	930m 1 0 0 2 1500m 1		AE V,FR	20+2 0 <b>=40</b>										

3	Ayyanallur Large Tank	Ayyanallur	124.52 5	18.38 0	258.905	240.52 5	258.90 5	0	Bund Sluice Recon Sluice Repair Weir Recon Weir Repair Sup.Channel Demarcation Culvert/ Inlet	3480m 2 0 0 3 1000m -		AE FR,V,FL	14+7 +4=2 5	PW Dr Su	1 2	SRI RFP GMD GLP IPT GN	25 25 5 5 5					
4	Ayyanallur Small Tank	Ayyanallur	78.340	11.06 5	157.405	146.34 0	157.40 5	0	Bund Sluice Recon Sluice Repair Weir Recon Weir Repair Sup.Channel Demarcation Culvert/ Inlet	1460m 1 0 0 1 1000m 1 -		AE FR,V,FL	9+7+ 5= <b>21</b>	ROTO Dr Fr	1 2	SRI RFP GLP IPT GN PFS	15 15 5 5 2		CO 3	0.5		
5	Chinnacholiambakka m Ochan Thangal	Peria Choliambakkam	47.720	3.865	83.585	79.720	83.585	0	Bund Sluice Recon Sluice Repair Weir Recon Weir Repair Sup.Channel Demarcation Culvert/ Inlet	900m 1 0 0 1 3000m 1		AE FL	9	PTP	1	SRI RFP GMD GLP IPTGN	10 10 5 5 5					
6	Kuruviagaram Tank	Kuruviagaram	44.150	138.5 10	272.660	134.15 0	272.66 0	0	Bund Sluice Recon Sluice Repair Weir Recon Weir Repair Sup.Channel Demarcation Culvert/ Inlet	2190m 2 0 0 1 2000m 1		AE V	20	DP Sp V	1 2	SRI RFP GLP IPTGN	10 10 5 5					
7	Melakalani Hissa Tank	Melakalani	143.77	34.74 5	198.515	163.77 0	198.51 5	0	Bund Sluice Recon Sluice Repair Weir Recon Weir Repair Sup.Channel Demarcation Culvert/ Inlet	1830m 2 0 0 1 2500m 1				PTP SpPu	1	SRI RFP GLP IPT GN PFS	15 15 5 5 2					
8	Rettambedu Tank	Rettambedu	75.580	23.57 5	215.155	191.58 0	215.15 5	0	Bund Sluice Recon Sluice Repair Weir Recon Weir Repair Sup.Channel Demarcation Culvert/ Inlet	3340m 1 0 0 1 - 1		AE FR	20	ROTO PTP Sp V	1 1 2	SRI RFP GMD GLP IPT GN	25 25 5 5 5				FSR	1
9	Palaya Gummidipoondi Thamarai	Palaya GPD	-	-	Joint	con	acut Area overted to lential Area	а.	Bund Sluice Recon Sluice Repair Weir Recon Weir Repair Sup. Channel Demarcation Culvert/ Inlet	1140m 1 0 0 1 1 1000m 1												

10	Sennavaram Tank	Sennavaram	30.090	5.595	51.685	46.090	51.685	0	Bund Sluice Recon Sluice Repair Weir Recon Weir Repair Sup.Channel Demarcation Culvert/ Inlet	800m 1 0 0 - - 1		AE V	20	ROTO Sp V	1 2	SRI RFP GMD GLP IPT GN	25 25 5 5 5				
11	Thervali Kuttankulam Thangal & Thamarai	Thervazhi	23.080	7.095	46.365	39.270	46.365	0	Bund Sluice Recon Sluice Repair Weir Recon Weir Repair Sup.Channel Demarcation Culvert/ Inlet	1475m 2 0 0 2 - 1		AE FR,FL & AE FL	48+1 2=60 & 14	PT Dr Fr Sp Ja	1 2 1	SRI RFP GLP IPT GN PFS	15 15 5 5 2				
12	Vazhudalambed u Large & Small	Vazhudalambed u	44.600	14.58 5	83.185	68.600	83.185	0	Bund Sluice Recon Sluice Repair Weir Recon Weir Repair Sup.Channel Demarcation Culvert/ Inlet	820m 1 0 0 1 - 1		AE FL,V	7+16 = <b>23</b>	PT	1	SRI RFP GMD GLP IPTGN	10 10 5 5 5				
13	Paranambedu Tank	Paranambedu		49.34 0	98.230	48.890	98.230	0	Bund Sluice Recon Sluice Repair Weir Recon Weir Repair Sup.Channel Demarcation Culvert/ Inlet	1790m 1 0 0 1 - - 1		AE V	5	Sp V	2						
14	Sombattu Tank	Sombattu	110.06 0	189.3 05	463.365	274.06 0	463.36 5	0	Bund Sluice Recon Sluice Repair Weir Recon Weir Repair Sup.Channel Demarcation Culvert/ Inlet	3200m 2 0 0 2 - 1		AE V,FL,FR	5+2+ 1 <b>=8</b>	PT	1	SRI RFP GMD GLP IPT GN	25 25 5 5 5			AIT	1
15	Enathimelpakka m Tank	Enathimelpakka m	70.110	23.54	153.650	130.11 0	153.65 0	0	Bund Sluice Recon Sluice Repair Weir Recon Weir Repair Sup.Channel Demarcation Culvert/ Inlet	1490m 2 0 0 2 - 1				PTP Sp Gr	1	SRI RFP GLP IPT GN PFS	15 15 5 5 2				

	Total	2258.660	926.94 5	530. 585	0.000	2258.6 60	1728. 075	2258. 660	0. 00 0	Bund Sluice Recon Sluice Repair Weir Recon Weir Repair Sup.Channel Demarcation Culvert/ Inlet	25515m 22 0 0 20 12000m 13 3		AE, V , FL&FR	265	FP PTP PT DP Dr Fr Sp Ja Sp V	32	SRI RFP GMD GLP PFV OF IPT GN	220 220 60 60 28 12 55	-	-	Co 3	0.5	FSR AIT	2
	Name of Clust	ter : CLUSTER	8. ON																					
1	Aladu Peria Thangal	Aladu	12.465	12.46 0		62.320	49.860	62.320	0	Bund Sluice Recon Sluice Repair Weir Recon Weir Repair Sup.Channel Demarcation Culvert/ Inlet	1030m 2 0 0 1 500m 1		AE V	3	PT Dr Su	1 2	SRI RFP GMD GLP IPT GN	25 25 5 5 5						
2	Erisivan Tank	Erisivan	5.595	3.625		39.620	37.575	41.200	0	Bund Sluice Recon Sluice Repair Weir Recon Weir Repair Sup.Channel Demarcation Culvert/ Inlet	775m 4 0 0 1 2000m -		AEV	5	DP Dr Su	1 2	SRI RFP GLP IPT GN PFS	15 15 5 5 2						
3	Kummangalam Tank	Ponneri		9.930	29.810	96.085	56.345	66.275	29 .8 1	Bund Sluice Recon Sluice Repair Weir Recon Weir Repair Sup.Channel Demarcation Culvert/ Inlet	2830m 2 0 0 1 3000m 1				PT	1								
4	Lakshmipuram Tank	Lakshmipuram	2.785	12.35 0		28.135	27.785	40.135	0	Bund Sluice Recon Sluice Repair Weir Recon Weir Repair Sup.Channel Demarcation Culvert/ Inlet	720m 4 0 0 1 1500m -		AE V	10			SRI RFP GMD GLP IPT GN	25 25 5 5 5						
5	Manopuram Tank	Aladu		10.03 5		50.180	40.145	50.180	0	Bund Sluice Recon Sluice Repair Weir Recon Weir Repair Sup.Channel Demarcation Culvert/ Inlet	910m 3 0 0 1 1500m 1		AE FR,V,FL	2+8+ 2= <b>12</b>	ROTO DR Fr	1 2								

6	Kumarasirulapak kam Tank	Aladu		36.56 0	129.400	0 92.840	129.40	0	Bund Sluice Recon Sluice Repair Weir Recon Weir Repair Sup.Channel Demarcation Culvert/ Inlet	2335m 3 0 0 3 - 1		AE FR,V	1+3= <b>4</b>	PT Dr Su	1 2						
7	Perumbedu Tank	Perumbedu	200.00	37.24 0	318.440	0 281.20	318.44	0	Bund Sluice Recon Sluice Repair Weir Recon Weir Repair Sup.Channel Demarcation Culvert/ Inlet	4300m 4 0 0 2 5000m 1 -		AE V,FL	8+2= <b>10</b>	PTP Dr Fr	1 2	SRI RFP GLP IPT GN PFS	15 15 5 5 2		F	AIT	1
8	Asanapudhur Tank	Asanapudhur	24.530	1.660	99.790	98.130	99.790	0	Bund Sluice Recon Sluice Repair Weir Recon Weir Repair Sup.Channel Demarcation Culvert/ Inlet	3885m 4 0 0 2 2000m 1				ROTO Sp Pu	1 1	SRI RFP GMD GLP IPTGN	10 10 5 5 5		,		
9	Eliambedu Tank	Eliambedu		3.400	97.055	5 93.655	97.055	0	Bund Sluice Recon Sluice Repair Weir Recon Weir Repair Sup.Channel Demarcation Culvert/ Inlet	3020m 2 0 0 1 2000m -		AE V	3	FP ROTO Dr Su	1 1 2				F	FP	1
10	Guduvanjeri Hissa Tank	Guduvanjeri	60.000	37.31 5	1 136.630	0 99.315	136.63	0	Bund Sluice Recon Sluice Repair Weir Recon Weir Repair Sup.Channel Demarcation Culvert/ Inlet	2940m 6 0 0 2 1000m -		AE V	3			SRI RFP GLP IPT GN PFS	15 15 5 5 2				
11	Kattavur Hissa Tank	Kattavur	179.63 5	45.21 5	314.850	0 269.63	314.85	0	Bund Sluice Recon Sluice Repair Weir Recon Weir Repair Sup.Channel Demarcation Culvert/ Inlet	3860m 6 0 0 1 1250m 1		AE V	6	MCT Dr Fr	1 2	SRI RFP GMD GLP IPTGN	10 10 5 5 5				

12 Thadaperumbak kam Tank	Thadaperumbakk am	135.88 0		16.67 0	7.5	208.410	184.24 0	200.91	7. 5	-	-				PTP	1	SRI RFP GLP IPT GN PFS	15 15 5 5 2						
13 Aladu Tank	Aladu	63.585		13.79 5	4.5	113.310	95.015	108.81	4. 5	-	-				PTP Spgr	1 1	SRI RFP GMD GLP IPTGN	10 10 5 5 5						
14 LAKSHMIPUR	AM ANICUT	-	-	-	-	-	-	-	-	Anicut repair Sup.Channel Culvert/ Inlet	1 4600m 1													
Total	1707.805	684.47 5		240. 255	41.81 0	1694.2 25	1425. 740	1665. 995	41 .8 10	Bund Sluice Recon Sluice Repair Weir Recon Weir Repair Sup.Channel Demarcation Culvert/ Inlet Anicut repair	26605m 40 0 0 16 24350m 7 -		AE, V , FL&FR	56	FP PTP PT DP Dr Fr Sp Ja Sp V	28	SRI RFP GMD GLP PFV OF IPT GN	105 105 45 45 18 9 45	-	-	-	-	AIT FP	2
Name of Clus	ter : CLUSTER	NO .9																						
1 Onbakkam Tank	Thirupalaivana m	60.100		9.030		79.130	70.100	79.130	0	Bund Sluice Recon Sluice Repair Weir Recon Weir Repair Sup.Channel Demarcation Culvert/ Inlet	1570m 4 0 0 2 - 1				FP PTP	1 1	SRI RFP GLP IPT GN PFS	15 15 5 5 2					FP	1
2 Sitrarasur Tank	Arasur	22.400		6.400		43.800	37.400	43.800	0	Bund Sluice Recon Sluice Repair Weir Recon Weir Repair Sup.Channel Demarcation Culvert/ Inlet	1530m 1 0 0 1 -		AE V,FL	3 + 2 <b>=5</b>	PT Dr Fr	1 2	SRI RFP GMD GLP IPT GN	25 25 5 5 5						
3 Thirupalaivanam Tank	Thirupalaivana m	121.53 0		11.09 5		152.625	141.53 0	152.62 5	0	Bund Sluice Recon Sluice Repair Weir Recon Weir Repair Sup.Channel Demarcation Culvert/ Inlet	2615m 4 0 0 3 1500m 1				FP PTP	1	SRI RFP GLP IPT GN PFS	15 15 5 5 2					FP	1

4 Ve	embedu Tank	Vembedu	39.485	4.125	73.610	69.485	73.610	0	Bund Sluice Recon Sluice Repair Weir Recon Weir Repair Sup.Channel Demarcation Culvert/ Inlet	2735m 4 0 0 1 2000m 1				PT Sp Pu	1 1	SRI RFP GMD GLP IPTGN	10 10 5 5 5						
5 Vid	idathandalam Tank	Medur	5.610	9.900	65.970	56.070	65.970	0	Bund Sluice Recon Sluice Repair Weir Recon Weir Repair Sup.Channel Demarcation Culvert/ Inlet	2100m 4 0 0 1 500m 1		AE FR,V	2 + 3 <b>=5</b>	DP	1	SRI RFP GLP IPTGN	10 10 5 5			CO 3	0.4		
6	Applavaram Tank	Arasur	14.430	18.69 5	53.125	34.430	53.125	0	Bund Sluice Recon Sluice Repair Weir Recon Weir Repair Sup.Channel Demarcation Culvert/ Inlet	1555m 2 0 0 2 1500m 1		AE V	6	ROTO SpV	1 2	SRI RFP GMD GLP IPT GN	25 25 5 5 5						
7 An	ndavoyal Tank	Arasur	28.000	1.475	49.475	48.000	49.475	0	Bund Sluice Recon Sluice Repair Weir Recon Weir Repair Sup.Channel Demarcation Culvert/ Inlet	2635m 3 0 0 2 1200m 1				PT	1	SRI RFP GMD GLP PFS	15 15 5 5 2						
8 A	Arasur Tank	Arasur	65.795	5.520	91.315	85.795	91.315	0	Bund Sluice Recon Sluice Repair Weir Recon Weir Repair Sup.Channel Demarcation Culvert/ Inlet	4590m 3 0 0 1 1700m		AE V	3	ROTO SpV	1 2	SRI RFP GMD GLP PFS	15 15 5 5 2						
9	Medur large Tank	Medur	345.37	121.0 80	811.820	690.74 0	811.82 0	0	Bund Sluice Recon Sluice Repair Weir Recon Weir Repair Sup.Channel	7645m 10 0 0 3 10000m				FP PTP	1 1	SRI RFP GMD GLP IPTGN PFS	25 25 5 5 5 2	Storag e godow n	1/ (4.00 lakhs)			FP	1
10 Me	edur Krishnan Thangal				Joint	0.000	0.000	0	Demarcation Culvert/ Inlet	2 -				ROTO MCT Sp Pu	1 1 1								

	Total	1420.870	702.72 0	187. 320	0.000	1420.8 70	1233. 550	1420. 870	0. 00 0	Bund Sluice Recon Sluice Repair Weir Recon Weir Repair Sup.Channel Demarcation Culvert/ Inlet	26975m 35 0 0 16 18400m 9		AE, V , FL&FR	19	FP PTP PT DP Dr Fr Sp Ja Sp V	22	SRI RFP GMD GLP PFV OF IPT GN	180 180 45 45 18 9 45	Storag e Godow n	1	Co 3	0.4	FP	3
	Name of Clust	ter : CLUSTER	NO .10																					
1	Annamalaicheri Large Tank	Annamalaicheri	92.745	28.63 0		121.375	92.745	121.37 5	0	Bund Sluice Recon Sluice Repair Weir	4730m 5 0				PTP	1	SRI RFP GMD GLP PFS	15 15 5 5 2						
2	Annamalaicheri Small Tank					Joint	0.000	0.000	0	Recon Weir Repair Sup.Channel Demarcation Culvert/ Inlet	2 1500 2 -						SRI RFP GMD GLP PFS	15 15 5 5 2						
3	Avurivakkam Tank	Avurivakkam	37.115	3.910		39.025	37.115	41.025	0	Bund Sluice Recon Sluice Repair Weir Recon Weir Repair Sup.Channel Demarcation Culvert/ Inlet	2865m 3 0 0 1 1000 1				PW Sp gr	1	SRI RFP GMD GLP IPT GN	25 25 5 5 5						
4	Kanchivoyal Tank	Thirupalaivana m	38.095	2.530		44.855	42.325	44.855	0	Bund Sluice Recon Sluice Repair Weir Recon Weir Repair Sup.Channel Demarcation Culvert/ Inlet	1170m 3 0 0 1 2000m 1				ROTO	1	SRI RFP GLP IPT GN PFS	15 15 5 5 2						
5	Kolur Small Tank	Kolur	114.73 0	12.75 0		127.480	114.73 0	127.48 0	0	Bund Sluice Recon Sluice Repair Weir Recon Weir Repair Sup.Channel Demarcation Culvert/ Inlet	2805m 4 0 0 1 500m 1 -		AE V	15	PTP Dr Fr	1 2	SRI RFP GMD GLP IPTGN	10 10 5 5 5						

6	Kolur Large Tank	Kolur	177.52 0	41.0° 0	)	268.610	227.52	268.61 0	0	Bund Sluice Recon Sluice Repair Weir Recon Weir Repair Sup.Channel Demarcation Culvert/ Inlet	3320m 6 0 0 1 1000m 1				FP PT MCT Sp V	1 1 1 2	SRI RFP GLP IPTGN	10 10 5 5					FP AIT	1 1
7	Poovamai Large Tank	Poovamai	80.285	3.25	5	135.540	132.28 5	135.54 0	0	Bund Sluice Recon Sluice Repair Weir Recon	3810m 3 0 0 2				ROTO	1	SRI RFP GLP IPT	15 15 5						
8	Poovamai Small Tank					Joint	0.000	0.000	0	Weir Repair Sup.Channel Demarcation Culvert/ Inlet	3500m 2 -				PT	1	GN PFS	5 2						
9	Pakkam Large Tank	Pakkam	64.500	15.4 5	3	84.985	69.500	84.985	0	Bund Sluice Recon Sluice Repair Weir Recon Weir Repair Sup.Channel Demarcation Culvert/ Inlet	2560m 3 0 0 1 1000 1				PT SP Pu	1	SRI RFP GMD GLP IPT GN	25 25 5 5 5						
10	Sirulapakkam Large Tank	Sirulapakkam	77.310	52.1 <sup>1</sup>	)	129.410	77.310	129.41 0	0	Bund Sluice Recon Sluice Repair Weir Recon	3450m 6 0 0 2		AE V	7	ROTO	1	SRI RFP GLP IPT	15 15 5						
11	Sirulapakkam Small Tank					Joint	0.000	0.000	0	Weir Repair Sup.Channel Demarcation Culvert/ Inlet	2500 2 -				Sp Ja	1	GN PFS	5 2						
12	Avoor Large Tank	Avoor	130.79	42.5 0	)	283.290	240.79 0	283.29 0	0	Bund Sluice Recon Sluice Repair Weir	5445m 8 0 0 2		AE FR,V,FL	1+ 8+ 2 = <b>11</b>	FP PTP	1 1	SRI RFP GLP	15 15 5			F.C hola m	0.4	FP AIT	1 1
13	Avoor Chitheri		19.150	4.61	)	30.760	26.150	30.760	0	Recon Weir Repair Sup.Channel Demarcation Culvert/ Inlet	30000m 2 -				Sp V	2	IPT GN PFS	5 2						
	Total	1267.330	832.24 0	206 860	0.000	1265.3 30	1060. 470	1267. 330	0. 00 0	Bund Sluice Recon Sluice Repair Weir Recon Weir Repair Sup.Channel Demarcation Culvert/ Inlet	30155m 41 0 0 13 16000 13		AE, V , FL&FR	33	FP PTP PT DP Dr Fr Sp Ja Sp V	22	SRI RFP GMD GLP PFV OF IPT GN	195 195 65 65 26 13 65	-	_	F.C hola m	0.4	AIT FP	4

Name of Clust	ter : CLUSTER	NO 11				,														
1 Ilupakkam Tank	llupakkam	42.195	4.185	96.380	92.195	96.380	0	Bund Sluice Recon Sluice Repair Weir Recon Weir Repair Sup.Channel Demarcation Culvert/ Inlet	2350m 3 0 0 2 1300m 1		AE V,FL	7 + 2 = <b>9</b>			SRI RFP GMD GLP IPT GN	25 25 5 5 5		FP	1	
2 Kanganimedu Tank	Kanganimedu	27.275		37.275	40.275	40.275		Bund Sluice Recon Sluice Repair Weir Recon Weir Repair Sup.Channel Demarcation Culvert/ Inlet	1250m 2 0 0 2 500 1		AE V	3	FP ROTO Sp gr	1 1 1	SRI RFP GLP IPT GN PFS	15 15 5 5 2				
3 Kudinelvoyal Tank	Agaram	27.980	9.345	62.325	52.980	62.325	0	Bund Sluice Recon Sluice Repair Weir Recon Weir Repair Sup.Channel Demarcation Culvert/ Inlet	2775m 5 0 0 1 3000m 1		AE FR,V,FL	1+ 6+ 2= <b>9</b>			SRI RFP GMD GLP IPT GN	25 25 5 5 5				
4 Kumaranjeri Tank	Kumaranjeri	25.185	0.930	66.115	65.185	66.115	0	Bund Sluice Recon Sluice Repair Weir Recon Weir Repair Sup.Channel Demarcation Culvert/ Inlet	2670m 2 0 0 2 1500m 1		AE V	5	PT Dr Fr	1 2	SRI RFP GLP IPT GN PFS	15 15 5 5 2		FP	1	
5 Panapakkam Tank	Panapakkam	44.955	4.435	99.390	94.955	99.390	0	Bund Sluice Recon Sluice Repair Weir Recon Weir Repair Sup.Channel Demarcation Culvert/ Inlet	3105m 3 0 0 1 1500m 1				FP	1	SRI RFP GMD GLP IPTGN	10 10 5 5 5				
6 Periyaveppathur Large	Sirulapakkam	123.22	5.280	138.500	133.22 0	138.50 0	0	Bund Sluice Recon Sluice Repair Weir Recon	4420m 7 0 0 3						SRI RFP GLP	10 10		FP	1	
7 Periyaveppathur Thangal		0			0.000	0.000	0	Weir Repair Sup.Channel Demarcation Culvert/ Inlet	3000m 2 -				FP PTP	1	IPTGN	5 5				

										Bund												
8	Periyakarumbur Hissa Tank	Periakarumbur	95.025	17	.64 )	202.665	185.02 5	202.66 5	0	Sluice Recon Sluice Repair Weir Recon Weir Repair Sup.Channel Demarcation Culvert/ Inlet	4225m 6 0 0 2 5000m 1						SRI RFP GMD GLP PFS	15 15 5 5 2				
9	Periyakarumbur Small Tank	Periakarumbur	21.920	8.0	000	44.320	36.320	44.320	0	Bund Sluice Recon Sluice Repair Weir Recon Weir Repair Sup.Channel Demarcation Culvert/ Inlet	715m 1 0 0 1 500 1				PT	1	SRI RFP GMD GLP PFS	15 15 5 5 2				
10	Seliambedu Aleri	Devambedu	44.300		.32	71.625	57.300	71.625	0	Bund Sluice Recon Sluice Repair Weir Recon Weir Repair Sup.Channel Demarcation Culvert/ Inlet	1555m 2 0 0 1 500 1		AE FR,V,FL	2+ 10+ 2 = <b>14</b>	ROTO DR Fr	1 2	SRI RFP GMD GLP PFS	15 15 5 5 2				
11	Seganyam Large Tank	Sekanyam	78.020	33	.91	166.190	132.28 0	166.19 0	0	Bund Sluice Recon Sluice Repair Weir Recon	4550m 5 0 0				PW Sp V	1 2	SRI RFP GMD GLP	25 25 5 5				
12	Seganyam Small Tank					Joint	0.000	0.000	0	Weir Repair Sup.Channel Demarcation Culvert/ Inlet	3600m 2 -		AE FR,V,FL	1+ 7+	FP PT	1 1	IPTGN PFS	5 2			FP	1
13	Umipedu Tank	Sekanyam	46.865	1.	155	88.020	86.865	88.020	0	Bund Sluice Recon Sluice Repair Weir Recon Weir Repair Sup.Channel Demarcation Culvert/ Inlet	1495m 4 0 0 1 1000 1 -		TIN,V,FL	2=10			SRI RFP GMD GLP PFS	15 15 5 5			FP	1
14	Keerapakkam Tank	Keerapakkam	40.540	I	.01		57.570	67.580	0	-	-		AEV	5	FP PTP Sp V	1 1 2						
15	Kallur Tank	Kallur	109.51 0	29	.20		153.31 0	182.51 0	0	-	-				ROTO	1	SRI RFP GMD GLP PFS	15 15 5 5 2				

16	Uppunelvoyal Tank	Uppunelvoyal	71.140	17.5 0	5		101.02	118.57 0	0	-	-				MCT Sp gr	1	SRI RFP GMD GLP PFS	15 15 5 5 2						
17	Pallipalayam Tank	Pallipalayam	55.120	11.4	)		80.460	91.860	0	-	-				ROTO Sp Pu	1	SRI RFP GMD GLP IPTGN PFS	25 25 5 5 5 2						
	Total	1536.325	853.25 0	167 365		1072.8 05	1368. 960	1536. 325	0. 00 0	Bund Sluice Recon Sluice Repair Weir Recon Weir Repair Sup.Channel Demarcation Culvert/ Inlet	29110m 40 0 0 18 21400m 13		AE, V , FL&FR	55	FP PTP PT DP Dr Fr Sp Ja Sp V	27	SRI RFP GMD GLP PFV OF IPT GN	225 225 75 75 30 15 75	-	-	-	-	FP	4
	Name of Clust	or : CI IISTED	NO 12																					
	Name of Clust	ei . CLUSTER	NO 12							Bund	1150													
1	Anuppampattu Thangal	Anuppampattu	85.355	125. 15	3	234.670	109.35 5	234.67	0	Sluice Recon Sluice Repair Weir Recon Weir Repair Sup.Channel Demarcation Culvert/ Inlet	1150m 1 1 1 0 1050m 1		AE FR,V	2 + 2 =4	PT	1	SRI RFP GMD GLP IPT GN	25 25 5 5 5						
2	Athreyamangala m Tank	Aladu	48.375	2.72	) 1.505	122.600	118.37 5	121.09 5	1. 50 5	Bund Sluice Recon Sluice Repair Weir Recon Weir Repair Sup.Channel Demarcation Culvert/ Inlet	1625m 2 2 0 1 - 1		AE V	5	ROTO Dr Su	1 2	SRI RFP GLP IPT GN PFS	15 15 5 5 2						
3	Devadanam Tank	Devadanam	88.205	88.2 5	63.140	273.550	122.20 5	210.41	63 .1 4	Bund Sluice Recon Sluice Repair Weir Recon Weir Repair Sup.Channel Demarcation Culvert/ Inlet	2355m 2 2 1 1 1350m 1		AE V	5	PT Dr Fr	1 2	SRI RFP GMD GLP IPTGN	10 10 5 5 5						
4	Kadapakkam Small Tank	Kadapakkam	22.785	3.27	)	26.055	22.785	26.055	0	Bund Sluice Recon Sluice Repair Weir Recon Weir Repair Sup.Channel Demarcation Culvert/ Inlet	1875m 2 1 0 1 - 1		AE FR,V	1 + 6 =7	Dr Fr	2	SRI RFP GLP IPTGN	10 10 5 5						

5	Pralayambakka m Tank	Pralayambakka m	194.35 5		0.71	196.455	195.74 5	195.74 5	0. 71	Bund Sluice Recon Sluice Repair Weir Recon Weir Repair Sup.Channel Demarcation Culvert/ Inlet	2800m 2 2 0 1 1250m 1				PTP Sp gr	1 1	SRI RFP GLP IPT GN PFS	15 15 5 5 2			
6	Sirupalaverkadu Seepaneri	Sirupalaverkadu	30.100	2.215		32.315	30.100	32.315	0	Bund Sluice Recon Sluice Repair Weir Recon Weir Repair Sup.Channel Demarcation Culvert/ Inlet	2105m 2 2 1 - - 1		AE	1 + 3	PW Dr Fr	1 2	SRI RFP GMD GLP IPTGN	10 10 5 5 5			
7	Sirupalaverkadu Araneri	Sirupalaverkadu	17.705	2.855		24.560	21.705	24.560	0	Bund Sluice Recon Sluice Repair Weir Recon Weir Repair Sup.Channel Demarcation Culvert/ Inlet	900m 1 2 0 1 - 1		FR,V	=4			SRI RFP GMD GLP PFS	15 15 5 5 2			
8	Thangal Perumbulam Tank	Thangal Perumbulam	184.51 5		11.220	195.735	184.51 5	184.51 5	11 .2 2	Bund Sluice Recon Sluice Repair Weir Recon Weir Repair Sup.Channel Demarcation Culvert/ Inlet	2780m 2 1 1 0 - 1				PTP	1	SRI RFP GMD GLP PFS	15 15 5 5 2			
9	Velur Palleri	Velur	29.825			53.825	53.825	53.825	0	Bund Sluice Recon Sluice Repair Weir Recon Weir Repair Sup.Channel Demarcation Culvert/ Inlet	3040m 2 1 1 0 1300m 1		ΑE	1 +	ROTO Dr Fr DR Su	1 2 2	SRI RFP GMD GLP IPTGN PFS	25 25 5 5 5 2			
10	Velur Ammaneri	Velur	159.33 5			199.335	199.33 5	199.33 5	0	Bund Sluice Recon Sluice Repair Weir Recon Weir Repair Sup.Channel Demarcation Culvert/ Inlet	1640m 1 1 0 1 2000 1 -		FR,V	9 =10	PT Dr Su	1 2	SRI RFP GMD GLP PFV OF IPT GN	50 50 10 5 2 1 5			
11	Vanjivakkam Large & Small Tank	Vanjivakkam	222.64 5	1.525		224.170	222.64 5	224.17 0	0	Bund Sluice Recon Sluice Repair Weir Recon Weir Repair Sup.Channel Demarcation Culvert/ Inlet	6445m 3 2 0 2 5950m 2 2		AE FR,V,FL	1+ 4+ 2= <b>7</b>	FP MCT Dr Fr	1 1 2	SRI RFP GMD GLP PFS	15 15 5 5 2			


12 Kadapakkam Large Tank	Kadapakkam	48.500	12.2	0	26.055	69.140	81.340	0	-	-						SRI RFP GMD GLP IPTGN PFS	25 25 5 5 5 2					
13 Elavambedu Tank	Elavambedu	125.99	36.3	3	262.320	225.99	262.32 0	0	Bund Sluice Recon Sluice Repair Weir Recon Weir Repair Sup.Channel Demarcation Culvert/ Inlet	1370m 3 0 1 0 - -		AE FR,V	1+2=	PTP	1	SRI RFP GMD GLP PFV OF IPT GN	50 50 10 5 2 1 5			F.C hola m	0.4	
14 Vannipakkam Large Tank	Vannipakkam	120.88 5			200.885	200.88	200.88	0	Bund Sluice Recon Sluice Repair Weir Recon Weir Repair Sup.Channel Demarcation Culvert/ Inlet	6455m 1 2 0 1 3050m - 2		AE FR,V	2 +9	PT Sp V	1 2	SRI RFP GMD GLP OF PFV IPT GN	30 30 10 5 1 2 5					
15 Vannipakkam Small Tank	Vannipakkam		Joir	t					Bund Sluice Recon Sluice Repair Weir Recon Weir Repair Sup.Channel Demarcation Culvert/ Inlet	950m 1 1 0 1 - 1		FR,V	=11	DP	1							
Total	2127.815	1378.5 75	274 638	. 76.57 5 5	2072.5	1776. 605	2051. 240	76 .5 75	Recon	35490m 25 20 6 10 12950m 13 4		AE, V , FL&FR	45	FP PTP PT DP Dr Fr Sp Ja Sp V	32	SRI RFP GMD GLP PFV OF IPT GN	350 350 70 70 28 14 70	-	-	F.C hola m	0.4	
REFERENCE																						
FP- Farm Pond	(No)	Dr Fr- Drip	for Fruit cr	ops (Ha)		AIT- Aqu	ı ıaculture i	in Irrig	⊥ gation tank													
ROTO Rotovato	or	Dr Su- Drip							in cages													
PTP -	Paddy	Dr. Do. Della	o for Door	(Ha)		FP- Farr	m Ponds															
PT-Power	anter(No)	Dr Ro- Drip	o for Rose	(на)		AE- Area	<u> </u>															
Tiller(No)		Sp Ja- Spr	inkler for J	asmine (Ha	a)	Expansi																
MCT-Multicrop T	hresher (No)	SpV -Sprii	nkler for Ve	getables (l	На)	FL- Flower																

PW-Power weeder (No)	Sp pu -Sprinkler for Pulses (Ha)	FR- Fruits
DP -Disc Plough (No)	Spgr-Sprinkler for groundnut(Ha)	V- Vegetables
(***)	PTP- Self Propelled Paddy Transplanter for SRI (no)	F-Cholam - Fodder Cholam
	ROTO- Tractor drawn Rotovators (no)	CO3 -
SRI – System of Rice Intesification	PT-Power Tiller (no)	
PFV – Precision Farming Vegetables	DP-Discplough (no)	
PFB – Precision Farming Banana	PW-Power weeder (no.)	
PFS – Precision Farming Sugarcane	MCT-Multi Crop Thresher (no.)	
RFP – Rice Fallow Pulses		
GMD – Green Manure Demo		
GLP – Garden Land Pulses		
OF – Organic Farming		
IPT GN – Improved Production Ted	chnology for Ground Nut	

						Clı	uster Co	onvergence	- ABSTF	RACT												
		Total A	yacut area	in Ha.	Tot	tal Area in Ha	 1.	WRD	)	Agric	ulture	Horti cu	ılture	AEC	)	TNA	<u> </u> .U	Agri. N	lark.	AHD	Fishe	ries
Cluster No.	Ayacut total	FI	PI	Gap area	WOP	WP	(Focus Crop)	Activities	Nos. & Length	Activ ities	Nos./ Ha.	Activities	Nos./ Ha.	Activities	Nos ./Ha	Activities	Nos./ Ha.	Activitie s	Nos./ Ha.	A c t i V Nos./Ha. t i e s	Activities	Nos./ Ha.
Cluster 1	1574.265	1296.640	116.645	160.980	1413.285	1574.265	0.000	Bund Sluice Recon Sluice Repair Weir Recon Weir Repair Sup.Channel Demarcation Culvert/ Inlet	22063m 40 0 0 22 22500m 21 4	0	0	AE, V , FL&FR	230	PT PW Sp V ROTO	44	SRI RFP GMD GLP PFV OF IPT GN	312 312 75 75 30 15 75	Storage Godown ,Comm odity grouptra ining,Tr ainingto WUA	6	C o 3 & F . C h o l a m 2	FSR AIT FP	4
Cluster 2	1885.550	350.580	1247.300	287.670	1597.880	1885.550	0.000	Bund Sluice Recon Sluice Repair Weir Recon Weir Repair Sup.Channel sup.chl lining Demarcation Culvert/ Inlet	18469m 32 0 0 18 29800m 900m 15 16	0	0	AE, V , FL&FR	218	FP PTP PT DP Dr Fr Sp Ja Sp V	43	SRI RFP GMD GLP PFV OF IPT GN	200 200 25 25 10 5 25	Expo.Vi sit,Com modity grouph training, Clus. LevI.Tra ining & colln. Centr.	4	C o 3 & F . C h o l a m 1	FSR AIT FP	7
Cluster 3	2417.370	1250.550	670.855	315.510	1921.405	2236.915	180.455	Bund Sluice Recon Sluice Repair Weir Recon Weir Repair Sup.Channel Demarcation Culvert/ Inlet	24551m 36 0 0 21 26700m 14 14	0	0	AE, V , FL&FR	181	FP PTP PT DP Dr Fr Sp Ja Sp V	34	SRI RFP GMD GLP PFV OF IPT GN	270 270 45 45 18 9 45	Storage Godown & Dist. Level training	3	C o 3 & F . C h o 1	FSR AIT FP	7

																				l a m			
Cluster 4	1928.055	1189.310	461.300	246.365	1650.610	1896.975	31.080	Bund Sluice Recon Sluice Repair Weir Recon Weir Repair Sup.Channel Demarcation Culvert/ Inlet	27860m 16 16 2 15 18100m 13 7	0	0	AE, V , FL&FR	638	FP PTP PT DP Dr Fr Sp Ja Sp V	29	SRI RFP GMD GLP PFV OF IPT GN	280 280 70 70 28 14 70	Off.level Trai.,St orage Godown ,Agri.Bu isn. Cent., collectio n cetr.& Vill. Meet.	8	C o 3 & F . C h o I a m	1	AIT FP	2
Cluster 5	1387.200	863.470	323.170	200.560	1186.640	1387.200	0.000	Bund Sluice Recon Sluice Repair Weir Recon Weir Repair Sup.Channel Demarcation Culvert/ Inlet	22713m 14 15 2 13 15515m 13 3	0	0	AE, V , FL&FR	306	FP PTP PT DP Dr Fr Sp Ja Sp V	34	SRI RFP GMD GLP PFV OF IPT GN	160 160 55 55 22 11 55	Village meeting	4	C o 3 & F . C h o l a m	2	-	-
Cluster 6	2807.870	1341.230	870.080	560.515	2211.310	2771.825	36.045	Bund Sluice Recon Sluice Repair Weir Recon Weir Repair Sup.Channel Demarcation Culvert/ Inlet Anicut repair	26910m 16 0 0 15 28300m 14 7 1	0	0	AE, V , FL&FR	254	FP PTP PT DP Dr Fr Sp Ja Sp V	29	SRI RFP GMD GLP PFV OF IPT GN	200 200 50 50 20 10	-	-	C 0 3	1	AIT FP	4
Cluster 7	2258.660	926.945	801.130	530.585	1728.075	2258.660	0.000	Bund Sluice Recon Sluice Repair Weir Recon Weir Repair Sup.Channel Demarcation Culvert/ Inlet	25515m 22 0 0 20 12000m 13 3	0	0	AE, V , FL&FR	265	FP PTP PT DP Dr Fr Sp Ja Sp V	32	SRI RFP GMD GLP PFV OF IPT GN	220 220 60 60 28 12 55	-	<u>-</u>	C 0 3	1	FSR AIT	2

Cluster 8	1707.805	684.475	741.265	240.255	1425.740	1665.995	41.810	Bund Sluice Recon Sluice Repair Weir Recon Weir Repair Sup.Channel Demarcation Culvert/ Inlet Anicut repair	26605m 40 0 0 16 24350m 7 - 1	0	0	AE, V , FL&FR	56	FP PTP PT DP Dr Fr Sp Ja Sp V	28	SRI RFP GMD GLP PFV OF IPT GN	105 105 45 45 18 9 45	-	-	-	-	AIT FP	2
Cluster 9	1420.870	702.720	530.830	187.320	1233.550	1420.870	0.000	Bund Sluice Recon Sluice Repair Weir Recon Weir Repair Sup.Channel Demarcation Culvert/ Inlet	26975m 35 0 0 16 18400m 9	0	0	AE, V , FL&FR	19	FP PTP PT DP Dr Fr Sp Ja Sp V	22	SRI RFP GMD GLP PFV OF IPT GN	180 180 45 45 18 9 45	Storage Godown	1	C o 3	0	FP	3
Cluster 10	1267.330	832.240	228.230	206.860	1060.470	1267.330	0.000	Bund Sluice Recon Sluice Repair Weir Recon Weir Repair Sup.Channel Demarcation Culvert/ Inlet	30155m 41 0 0 13 16000 13	0	0	AE, V , FL&FR	33	FP PTP PT DP Dr Fr Sp Ja Sp V	22	SRI RFP GMD GLP PFV OF IPT GN	195 195 65 65 26 13 65	-	-	F.Chol	0	AIT FP	4
Cluster 11	1536.325	853.250	515.710	167.365	1368.960	1536.325	0.000	Bund Sluice Recon Sluice Repair Weir Recon Weir Repair Sup.Channel Demarcation Culvert/ Inlet	29110m 40 0 0 18 21400m 13	0	0	AE, V , FL&FR	55	FP PTP PT DP Dr Fr Sp Ja Sp V	27	SRI RFP GMD GLP PFV OF IPT GN	225 225 75 75 30 15 75	-	-	-	-	FP	4
Cluster 12	2127.815	1378.575	398.030	274.635	1776.605	2051.240	76.575	Bund Sluice Recon Sluice Repair Weir Recon Weir Repair Sup.Channel Demarcation Culvert/ Inlet	35490m 25 20 6 10 12950m 13 4	0	0	AE, V , FL&FR	45	FP PTP PT DP Dr Fr Sp Ja Sp V	32	SRI RFP GMD GLP PFV OF IPT GN	350 350 70 70 28 14 70	-	-	F . C h o l a m	0	-	-
Total	22319.115	11669.985	6904.545	3378.620	18574.530	21953.150	365.97	Bund Sluice Recon Sluice Repair Weir Recon Weir Repair Sup.Channel Sup Chl linin Demarcation Culvert/ Inlet Anicut repair	316416 357 51 10 197 246015 900 158 58 2		0	AE, V , FL&FR	2300	FP PTP PT DP Dr Fr Sp Ja Sp V	376	SRI RFP GMD GLP PFV OF IPT GN	2700 2700 900 900 360 180 900	Off.leve I Trai.,St orage Godow n,Agri. Buisn. Cent., collecti on cetr.& Vill. Meet.	26	F.Choolam,COO3	8	AIT,FP,F SR	39



### **GENERAL**

### 1.2.1 LOCATION

Araniyar Sub Basin area is 763Sq km. The Taluks covered in this sub basin are Ponneri, Gummidipoondi and Uthukottai of Tiruvallur district.

### 1.2.2 CATCHMENT AREA OF ARANIYAR SUB-BASIN

The Araniyar Sub Basin has a typical climate, owing to the marginal catchments area in the Nagari Hills and extensive major catchments area in plains. Araniyar Sub Basin enjoys the benefits of mostly North East monsoon and moderately in South West Monsoon.

### 1.2.3 HYDRO METEOROLOGY

The Hydro Meteorology parameters include rainfall, temperature, humidity, wind velocity, evaporation and duration of sun shine which determine the climate of the basin.

#### 1.2.4 RAIN FALL

Average annual rainfall of gauging stations influencing this sub basin is as follows

SI	Name of Rain	North East	Summer	Winter	South west	Annual	
No	gauge Station	Monsoon	Julililei	VVIIILEI	monsoon	Ailliual	
1.	Ponneri	816	46	25	434	1321	

#### a. CLIMATE

The Araniyar Sub Basin lies in a Medium rainfall belt having an annual average weighted rainfall of 1321 mm. Southwest monsoon contribute 434 mm, while NE monsoon contributes 277 mm. This basin receives a major share of its rainfall during NE monsoon. This monsoon helps to build up storage in the reservoirs and tanks both system and Non system. This basin has Nagari hills on Western side only. For the measurement of Hydro meteorological parameters in the basin area, there is one weather station at Minjur; its data is taken for the study.

# b. SOIL CLASSIFICATION

In this sub basin, due to different stages, Weathering & parent material, the soil types are met with in combination of Inceptisol, Alfisol, and Entisol. More prominent type is Inceptisol.

Inceptisol	Red or brown or grey soil with	Suited for commonly
	surface horizon more developed	grown crops with
	than sub surface. They are	exceptions
	developing soils, moderately	
	deep, coarse loamy to loam	
	moderately drained to well	
	drained	
Alfisol	The red or brown soils having	Annual crops with
	accumulation of alleviated clay in	shallow roots systems
	sub surface horizon it well	cum up wells
	drained, poor water and nutrient	
	holding capacity.	
Entisol	Reddish brown to red,light to	Dry cultivatuion with
	medium textured and mostly	millets,pulses and
	non-calcareous soils. Dark	groundnuts
	brown to dark grey soils of fluvial	
	origin, These soils are very	
	deep,freely drained sands and	
	have low water holding capacity.	

### **b.1 LAND HOLDINGS**

The details of farm holdings and size classes prevalent in Araniyar Sub basin are given below:

Category	Size of holdings	Numbers	Percentage
Marginal	Below 1.00 Ha	57437	68.5%
Small	1.00 – 2.00 Ha	15093	18%
Medium	2.00 – 5.00 Ha	9732	11.6%
Big	5.0 ha & above	1588	1.89
Total		83850	

Above table revealed that the marginal farmers alone accounted for 68.5 percent in the sub basin followed by small farmers. Developmental initiatives will need to take the fact into account

### 1.2.5 DEMOGRAPHY

Name of Sub Basin	Total No.	Total No. of	Population in,m Million					
INAME OF SUB-BASIM	of Blocks	Villages	2007	2010	2020			
Araniyar Sub basin	5	235	0.166	0.173	0.200			

# 1.2.7 LIVE STOCK - POPULATION

Name of Sub basin	Cattle	Buffalo	Sheep	Goats	Pigs	Dogs	Others	Poultry
Araniyar Sub basin	53097	33474	24383	27228	2469	11966	138286	253103
Annual requirement				10.	156 Mc	um		

# 1.2.8 INDUSTRIES & ANNUAL WATER DEMAND in Mcum

Name of Sub	Мес	dium Indus	tries	II	Industrie	S	Water Requirement				
basin	2007	2010	2025	2007	2010	2025	2007	2010	2025		
Araniyar Sub basin	68	84	124	9651	12234	18765	131	157	241		

### **CROPPING PATTERN**

Name of the sub Basin : Araniyar 11669.99 На

Fully Irrigated Partially Irrigated District : Thiruvallur 6904.54 На Gap Total Ayacut Registered Ayacut Area 22319.12 Ha. 3744.59 На

Area 22319.12 На

S.No.	Crop		Without	Project			Increas-			
3.NO.	Сгор	FI	PI	RF/G	TOTAL	FI	PI	RF/G	TOTAL	ing
I	Perennial crop									
1	Coconut	1546.00	-	-	1546.00	1725.00	-	-	1725.00	179.00
2	Guava	-	25.00	-	25.00	25.00	-	-	25.00	0
3	Mango	30.00	210.00	-	240.00	570.00	-	-	570.00	330.00
4	Rose	40.00	70.00	-	110.00	200.00	ı	-	200.00	90.00
5	Jasmine	40.00	250.00	-	290.00	545.00	-	-	545.00	255.00
6	Fodder	2.00	4.00	-	6.00	13.00	-	-	13.00	7.00
	Total	1658.00	559.00	0.00	2217.00	3078.00	0.00	0.00	3078.00	861.00
II	Annual Crop									
1	Sugarcane	1000.00	-	-	1000.00	1500.00	-	-	1500.00	500
2	Banana	645.00	1	-	645.00	945.00	ı	-	945.00	300.00
	Total	1645.00	0.00	0.00	1645.00	2445.00	0.00	0.00	2445.00	800.00
Ш	1 <sup>st</sup> crop									
1. a	Paddy	6250.63	4704.54	-	10955.17	-	-	-	0	10955.17
b	Paddy - SRI	-	-	-	0	11000.00	-	-	11000.00	11000.00
2	Maize	-	-	-	0	300.00	-	-	300.00	300.00
3	Pulses	97.00	346.00	-	443.00	1000.00	-	-	1000.00	557.00
4	Groundnut	1188.16	834.00	-	2022.16	2000.00	-	-	2000.00	-22.16
5	Vegetables									
	Bhendi	195.00	-	-	195.00	945.00	-	-	945.00	750.00
	Brinjal	135.00	-	-	135.00	575.00	-	-	575.00	440.00
	Chillies	100.00	-	-	100.00	345.00	-	-	345.00	245.00
	Gourds	50.00	-	-	50.00	258.15	-	-	258.15	208.15
	Greens	130.00	-	-	130.00	-	-	-	0	-130.00
6	Gingely	220.20	460.00	-	680.20	-	-	-	0	-680.20
7	Fodder Cholam	1.00	1.00	-	2.00	7.00	-	-	7.00	5.00
8	Buildings	-	-	365.97	365.97	-	-	365.97	365.97	0.00
9	Fallow	-	-	3378.62	3378.62	-	-	-	0	-3378.62
	Total	8366.99	6345.54	3744.59	18457.12	16430.15	0.00	365.97	16796.12	-1661.00
	Grand Total (I+II+III)	11669.99	6904.54	3744.59	22319.12	21953.15	0.00	365.97	22319.12	0.00
IV	2 <sup>nd</sup> crop									
1. a	Paddy	10955.00	5915.00	-	16870.00	-	-	-	0	16870.00
b	Paddy - SRI	-	-	-	0	15500.00	-	-	15500.00	15500.00

2	Maize	-	-	-	0	2700.00	-	-	2700.00	2700.00
3	Groundnut	688.00	347.00	-	1035.00	4900.00	-	-	4900.00	3865.00
4	Pulses	1097.00	346.00	-	1443.00	2700.00	-	-	2700.00	1257.00
5	Gingely	-	180.00	-	180.00	500.00	-	-	500.00	320.00
6	Vegetables									
	Bhendi	50.00	-	-	50.00	50.00	-	-	50.00	0.00
	Brinjal	50.00	-	-	50.00	50.00	-	-	50.00	0.00
	Chillies	25.00	-	-	25.00	25.00	-	-	25.00	0.00
	Total	12865.00	6788.00	0.00	19653.00	26425.00	0.00	0.00	26425.00	6772.00
V	3rd crop									
1. a	Paddy	13200.00	-	-	13200.00	-	-	-	0	13200.00
b	Paddy - SRI	-	-	-	0	12000.00	-	-	12000.00	12000.00
2	Maize	500.00	-	-	500.00	2300.00	-	-	2300.00	1800.00
3	Groundnut	-	-	-	0	3900.00	-	-	3900.00	3900.00
4	Pulses	3100.00	-	-	3100.00	3600.00	-	-	3600.00	500.00
	Total	16800.00	0.00	0.00	16800.00	21800.00	0.00	0.00	21800.00	5000.00
	Great Grand Total	41334.99	13692.54	3744.59	58772.12	70178.15	0.00	365.97	70544.12	11772.00
	Cropping Intensity				246.55%				314.43%	

# CROP WATER REQUIREMENT WITHOUT PROJECT

Sl. No.	Name of Crop	Area in Ha	Crop water requirement in mm	Total Crop water requirement in Mcm	Irrigation water requirement at source Eff=43%	Total Irrigation requirement in Mcm
I	Perennial Crops					
1	Coconut	1546.00	724	11.193	26.03	26.03
2	Guava	25.00	256	0.064	0.15	0.15
3	Mango	240.00	402	0.965	2.24	2.24
4	Rose	110.00	509	0.560	1.30	1.30
5	Jasmine	290.00	509	1.476	3.43	3.43
6	Fodder	6.00	138	0.008	0.02	0.02
	Sub Total	2217.00		14.27	33.18	33.18
II	Annual Crops					
1	Sugarcane	1000.00	966	9.660	22.47	22.47
2	Banana	645.00	851	5.489	12.77	12.77
	Sub Total	1645.00		15.15	35.23	35.23
III	1st Crop					
1.a	Paddy	10955.18	882	96.625	224.71	224.71
b	Paddy - SRI	0.00	617	0.000	0.00	0.00
2	Maize	0.00	329	0.000	0.00	0.00
3	Pulses	443.00	300	1.329	3.09	3.09
4	Groundnut	2022.16	386	7.806	18.15	18.15
5	Vegetables			0.000	0.00	0.00
	Bhendhi	195.00	462	0.901	2.10	2.10
	Brinjal	135.00	464	0.626	1.46	1.46
	Chillies	100.00	370	0.370	0.86	0.86
	Gourds	50.00	268	0.134	0.31	0.31
	Greens	130.00	197	0.256	0.60	0.60
6	Gingelly	680.20	260	1.769	4.11	4.11
7	Fodder Cholam	2.00	213	0.004	0.01	0.01
8	Buildings	0.00	0	0.000	0.00	0.00
9	Fallow	0.00	0	0.000	0.00	0.00

	Sub Total	14712.54		109.82	255.39	255.39
	Grand Total (I+II+III)	18574.54		139.23	323.80	323.80
IV	2nd Crop					
1.a	Paddy	16870.00	727	122.645	285.22	285.22
b	Paddy SRI	0.00	509	0.000	0.00	0.00
2	Maize	0.00	382	0.000	0.00	0.00
3	Groundnut	1035.00	467	4.833	11.24	11.24
4	Pulses	1443.00	382	5.512	12.82	12.82
5	Gingelly	180.00	260	0.468	1.09	1.09
6	Vegetables			0.000	0.00	0.00
	Bhendhi	50.00	462	0.231	0.54	0.54
	Brinjal	50.00	464	0.232	0.54	0.54
	Chillies	25.00	370	0.093	0.22	0.22
	Sub Total	19653.00		134.01	311.66	311.66
V	3rd Crop					
1.a	Paddy	13200.00	696	91.872	213.66	213.66
ь	Paddy SRI	0.00	487	0.000	0.00	0.00
2	Maize	500.00	382	1.910	4.44	4.44
3	Groundnut	0.00	386	0.000	0.00	0.00
4	Pulses	3100.00	267	8.277	19.25	19.25
	Sub Total	16800.00		102.06	237.35	237.35
	Great Grand Total	55027.54		375.31	872.81	872.81

# **Water Potential without Project**

Surface Water Potential = 223.72 Mcm
Ground Water Potential = 268.10 Mcm
Total Potential = 491.82 Mcm

# **Water Demand without Project**

Domestic = 4.64 Mcm Livestock = 10.16 Mcm

Water Balance		=	-596.11	Mcm	
<b>Total Water Dem</b>	<u>and</u>	=	1087.93	Mcm	
	PU & GW	=	69.32	Mcm	
Irrigation	WRO	=	872.81	Mcm	
Industrial		=	131.00	Mcm	

# CROP WATER REQUIREMENT WITH PROJECT

Sl.No.	Name of Crop	Area in Ha	Crop water requirement in mm	Total Crop water requirement in Mcm	Irrigation water requirement at source Eff=53%	Total Irrigation requirement in Mcm
I	Perennial Crops					
1	Coconut	1550.00	724	11.222	21.17	21.17
2	Guava	25.00	256	0.064	0.12	0.12
3	Mango	570.00	402	2.291	4.32	4.32
4	Rose	200.00	509	1.018	1.92	1.92
5	Jasmine	545.00	509	2.774	5.23	5.23
6	Fodder	13.00	138	0.018	0.03	0.03
	Sub Total	2903.00		17.39	32.81	32.81
II	Annual Crops					
1	Sugarcane	1000.00	966	9.660	18.23	18.23
2	Banana	945.00	851	8.042	15.17	15.17
	Sub Total	1945.00		17.70	33.40	33.40
III	1st Crop					
1.a	Paddy	0.00	882	0.000	0.00	0.00
b	Paddy - SRI	11000.00	617	67.914	128.14	128.14
2	Maize	300.00	329	0.987	1.86	1.86
3	Pulses	1000.00	300	3.000	5.66	5.66
4	Groundnut	2000.00	386	7.720	14.57	14.57
5	Vegetables			0.000	0.00	0.00
	Bhendhi	945.00	462	4.366	8.24	8.24
	Brinjal	575.00	464	2.668	5.03	5.03
	Chillies	345.00	370	1.277	2.41	2.41
	Gourds	258.15	268	0.692	1.31	1.31
	Greens	0.00	197	0.000	0.00	0.00
6	Gingelly	0.00	260	0.000	0.00	0.00
7	Fodder Cholam	7.00	213	0.015	0.03	0.03
8	Buildings	0.00	0	0.000	0.00	0.00
9	_		l .			Ī

9	Fallow	0.00	0	0.000	0.00	0.00
	Sub Total	16430.15		88.64	167.24	167.24
	Grand Total (I+II+III)	21278.15		123.73	233.45	233.45
IV	2nd Crop					
1.a	Paddy	0.00	727	0.000	0.00	0.00
b	Paddy SRI	15500.00	509	78.880	148.83	148.83
2	Maize	2700.00	382	10.314	19.46	19.46
3	Groundnut	4900.00	467	22.883	43.18	43.18
4	Pulses	2700.00	382	10.314	19.46	19.46
5	Gingelly	500.00	260	1.300	2.45	2.45
6	Vegetables			0.000	0.00	0.00
	Bhendhi	50.00	462	0.231	0.44	0.44
	Brinjal	50.00	464	0.232	0.44	0.44
	Chillies	25.00	370	0.093	0.17	0.17
	Sub Total	26425.00		124.25	234.43	234.43
V	3rd Crop					
1.a	Paddy	0.00	696	0.000	0.00	0.00
b	Paddy SRI	12000.00	487	58.464	110.31	110.31
2	Maize	2300.00	382	8.786	16.58	16.58
3	Groundnut	3900.00	386	15.054	28.40	28.40
4	Pulses	3600.00	267	9.612	18.14	18.14
	Sub Total	21800.00		91.92	173.43	173.43
	<b>Great Grand Total</b>	69503.15		339.89	641.30	641.30

# **Water Potential with Project**

**Water Balance** 

Surface Water Po	tential	=	223.72	Mcm
Ground Water Po	tential	=	268.10	Mcm
<b>Total Potential</b>		=	491.82	Mcm
Water Demand v	with Project			
Domestic		=	4.64	Mcm
Livestock		=	10.16	Mcm
Industrial		=	131.00	Mcm
Irrigation	WRO	=	641.30	Mcm
	PU & GW	=	69.32	Mcm
Total Water Den	nand	=	856.42	Mcm

Mcm

-364.60

## ARANIAR SUB BASIN WRITE-UP FOR REMARKS POINTED OUT BY WORLD BANK

The deficit in crop water requirement will be met with following infrastructures

- 1. A Check-dam with 3.5 metre height with an impounding capacity of 128.55 mcft is being constructed across Araniar River @ LS.93.600 Km, This Checkdam will facilitate to divert water from River to the Major tanks such as Chinnambedu Periya Eri and Arani tank through the existing off take channels and thereby it will increase the Storage capacity of surface & ground water potential.
- 2. A Check-dam with 3.0 metre height with an impounding capacity of 133 Mcft is proposed to be constructed during this year across Araniar River @ LS.90.600Km for which Administrative Sanction from Government is awaited shortly. This Check-dam will facilitate to divert water from River to major tanks such as Panayancheri and 82.Panapakkam tank and Maduravasal tank through the existing off take Channels and thereby it will augment the water potential.
- 3. The Check-dam near Kalpattu & 43.Panapakkam village with 1.50 metre height across Araniar River with an impounding capacity of 66 Mcft are proposed to be constructed during this year across Araniar River for which also Administrative Sanction from Government to awaited shortly. This Check-dam will facilitate to divert water from River to Kalpattu Tank and lower tanks and thereby it will augment the surface water potential / Ground water potential.

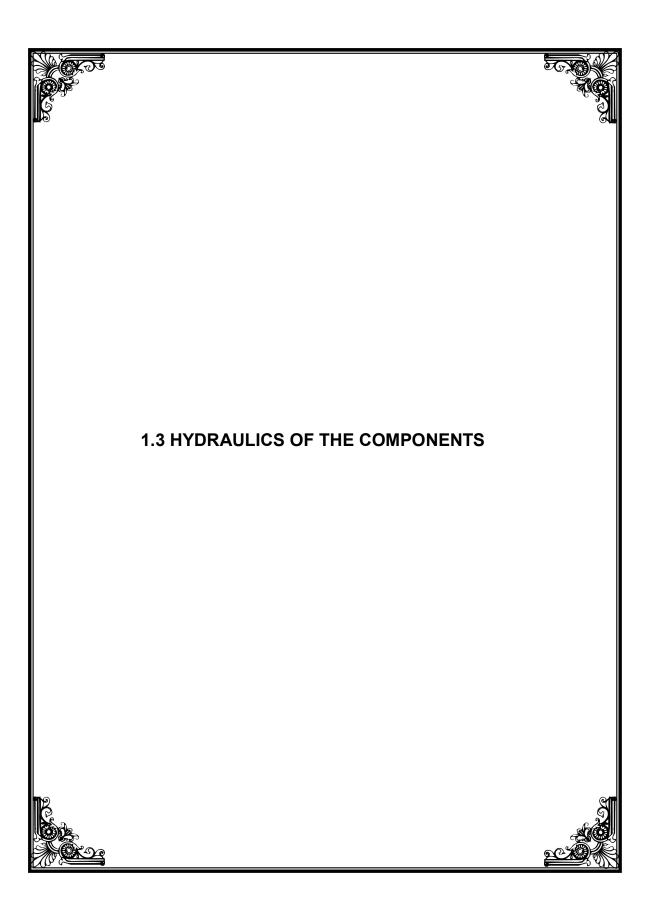
The deficit may be balanced as we are implementing new technologies in Agriculture & Horticulture in IAMWARM Project such as Drip irrigation, sprinkler irrigation etc.

There are about 3000 Deep Bore wells located in Ayacut area having the total yield of about 500 mcft in the Araniar Basin which is meant exclusively for irrigation purpose. The water available from this bore wells will also used to meet the deficit.

The upper basin having a catchment of 270 sq.mile is located just above the Araniar Sub Basin. The yield from the Catchment worked out to 2950Mcft of water in which only 1853 Mcft has been utilized through a reservoir called Araniar Reservoir. The balance quantity of water 1097Mcft is surplused to the Lower down Araniar Sub Basin.

More over the yield of 714 Cusec from the Upper Catchment is supplying through Sruttapalli Anicut to the 15 tanks having a Ayacut of 6066 Acre in the Araniyar Sub Basin. Hence the deficit quantity of water will be balanced from the available yield of upper basin catchment.

Executive Engineer, WRD, Araniyaru Basin Division, Chepauk, Chennai – 5.



### 1.3.1 Anicuts

# SALIENT FEATURES OF SURUTTAPALLI ANICUT

Year of Construction : 1954

Combined Catchment Area : 270 Sq. miles (699.30 Sq. km)

Length of Anicut : 516 ' (157.28 m)

Crest of Anicut : +158.50' ( +48.31 m ) Top of Falling Shutters : +160.50' ( +48.92 m )

Falling Shutter :  $43' \times 12' \times 2'$ 

Bottom level of anicut at average bed level of : +155.50' (+47.40 m)

river

Free Catchment : 173 Sq. miles (448.07 Sq.km)

Maximum flood level : Front 167.77' (51.14 m)

Maximum flood discharge : 35565 cusecs / 1007.07 m³/sec

**Head Sluices of Left Flank** 

No. of Vents : 5

Size of the each Vent :  $8' - 0'' \times 5' - 0''$ 

Sill level of the head sluice : +155.00' ( +47.24 m )

Discharge : 714 Cusecs

Scour Vent at Left Flank

No. of Vents : 4

Size of the each Vent :  $8' - 0'' \times 6' - 60''$ 

Sill of the sand vent : +154.00 (+46.94 m)

Discharge : 1466 cusces

Suruttapalli Anicut Main Supply Channel

Length of Channel : 14.30 km
In Andirpradesh Limits : 1.2 km
In Tamilnadu limits : 13.1 km

Direct Ayacut : Nil

In direct Ayacut : 6066 Acres (2455.87 ha)

No. of tanks Fed : 15

### **SALIENT FEATURES OF A.N. KUPPAM ANICUT**

Year of Construction : 1969

Catchment Area : 954.88 sq.km

Length of Anicut : 103.60 m

Height of Anicut : 2.60 m

Section of Anicut : Ogee curve Crest Level of Anicut : El. 17.84 m

Bottom level of Anicut : El. 15.24 m

Front MFL : El. 21.25 m
Rear MFL : El. 20.00 m

Maximum Discharge : 1,218.48 m3/s

43,036 Cusecs / 1218.48 m³/sec

**Head Sluice (Left side only)** 

No. of Vents : 3

Size of Vents :  $1.5 \text{ m} \times 1.65 \text{ m}$ Sill Level : El. 16.00 m

Discharge : 7.8 m3/s

Canal

Length of Main Canal: 4700 mBed width: 4.50 mSide slopes: 1:01Full supply depth: 1.65 mBed Slope: 1:2000

Design discharge : 7.8 m3/s

Flood Protection bunds (Head Reach)

**Left Side** 

 Length
 : 1.20 km

 Top Bund level
 : El. 22.45 m

 MFL
 : El. 21.25 m

Top Width : 2.00 m

Side slopes : Front 1.5 : 1

Rear 2:1

**Right Side** 

Length : 1.00 km

Top bund level : El. 22.45 m

MFL : El. 21. 25 m

Top width : 2.00 m

Side slopes : Front 1.5 :1

Rear 2:1

Ayacut : 8141.71 Acres (3368.50 ha.)

No. of Tanks Fed : 20

### <u>SALIENT FEATURES OF LAKSHMIPURAM A</u>NICUT

Year of Construction : 1965 Year of Reconstruction : 2003

Combined Catchment Area 973.80 sq.km Free Catchment Area 204.60 Sq.km Capacity 300 Mcft. Crest Level of Anicut + 6.85 m Sill Level of Head Sluices + 6.85 m+ 10.24 m Front M.F.L Rear M.F.L  $+9.45 \, \mathrm{m}$ **Length of Anicut** 116 m Height of Anicut above apron Level 4.15 m + 2.700 m Apron Top Level

Maximum Flood discharge : 50290 Cusecs / 1424.04 m³/sec

Earth Flood Banks:-

Cut Off bottom Level

Total Length of Flood Banks : 0.50 on Anicut d/s side both sides

3.00 km on anicut u/s side bnoth sides 9 for both sides of anicut :

7.00 km)

: - 2.900 m

Top width of bund : 3.00 m

Slops of bund : Front 1 1/2 : 1, Rear 2:1

Top bund level : +11.300 mDeep bed level : +1.000 mMaximum height of bund : 5.00 m **Anicut Portion:** 

Scour Vent Level : +4.500 m

Scour Vent Size : 2.00 m x 2.35 m one at either side

of anicut

No.of Sluices : 3 Nos. on each side
Size of Vents : 1.50 m x 1.20 m, 3 Nos.
Designed Discharge : 160 cusecs on each side

Head over the crest Ogee : 3.35 m Sill level of sluices : 5.640 m

Ayacut : 3724.77 Acres (1541.10 ha.)

No. of Tanks Fed : 4

### **HYDRAULIC PARTICULARS OF SYSTEM TANKS**

	#			ר Ha	n Mcft	ngs	catchment n Sqkm	ed nt in	qkm	metres	etres	Sluices		weir	e in	bund	supply el in es		
SI.No	District	Taluk	Name of Tank	Ayacut in Ha	Capacity in Mcft	No of fillings	Free catchm in Sqkm	Combined catchment in Sqkm	WSA in Sqkm	FTL in me	MWL in metres	No of Slu	soN	Length in Metres	Discharge Cusecs	Length of bund in metres	Length of sup channel in metres	Upper tank	Lower tank
								SU	RUTTA	PALL	I ANI	CUT							
1	Tiruvallur	Uthukottai	Latchivakkam Tank	171.940	24.290	1			0.51	30.480	31.080	3	3	21.50 12.00 33.00	1483.23	2012	200	Palavakkam	Soolaimeni Thudapatheri
2	Tiruvallur	Uthukottai	Perandur Tank	268.390	66.300	1			0.35	50.000	50.600	5	1	14.80	1483.23	2426	006	Uthukottai Hissa Tank	43. Panapakkam Tank
3	Tiruvallur	Uthukottai	Senjiagaram Tank	136.770	7.570	1	4.09	4.09	0.13	40.995	41.445	1	1	23.10	706.30	945	1700	Senjiagaram Odai Thangal	Senjiagaram Singilikuppam Tank
4	Tiruvallur	Uthukottai	Senjiagaram Odai Thangal		0.630	1			0.05	40.535	41.450	1	1	9.15	105.95	427	700	Uthukottai Hissa Tank	Senjiagaram Tank
5	Tiruvallur	Uthukottai	Senjiagaram Singilikuppam Tank		1.370	1	0.98	1.45	0.08	36.650	37.100	1	1	15.60	317.84	640	1000	Senjiagaram Tank	Palavakkam
6	Tiruvallur	Uthukottai	Uthukottai Hissa Tank	342.290	73.720	1	16.57	30.29	1.19	48.500	48.900	6	1	36.60	2260.16	1910	3400	-	Senjiagaram Odai Thangal
7	Tiruvallur	Uthukottai	Kakkavakkam Hissa Tank	540.955	71.550	1	5.85	18.17	1.09	29.210	29.820	4	2	37.80 37.80	2330.79	2652	800	Soolaimeni Thudapatheri	Athupakkam Tank

8	Tiruvallur	Uthukottai	Soolaimeni Thudapatheri	40.290	3.410	1	1.92	1.92	0.16	30.480	30.935	1	1	53.00	1377.29	1265	009	Sengarai Hissa Tank	Kakkavakkam Hissa Tank
9	Tiruvallur	Uthukottai	Sengarai Hissa Tank	281.860	65.760	1			0.93	32.000	32.600	3	1	19.00	2048.27	2499	009	Sirunai Errakulam Tank	Soolaimeni Thudapatheri
10	Tiruvallur	Uthukottai	Sengarai Ammaneri Tank		0.520	1	0.39	0.39	0.03	34.135	35.135	1	1	8.00	176.58	314	200	Sirunai Errakulam Tank	Sengarai Ayyaneri Tank
11	Tiruvallur	Uthukottai	Sengarai Ayyaneri Tank		2.330	1	0.28	0.28	0.08	25.000	25.600	1	1	13.00	176.58	762	2800	Mukkarambakkam	Sengarai Hissa Tank
12	Tiruvallur	Uthukottai	Palavakkam Hissa Tank	103.055	22.080	1			0.51	30.480	31.080	2	1	19.00	847.56	1707	1200	Senjiagaram Tank	Sengarai Hissa Tank
13	Tiruvallur	Uthukottai	Sirunai Errakulam Tank		0.780	1	0.36	0.36	0.05	33.220	33.670	1	1	9.15	141.26	360	700	Palavakkam	Sengarai Hissa Tank
14	Tiruvallur	Uthukottai	Palavakkam Kuppam Thangal		3.470	1	0.85	7.25	0.10	35.125	35.575	2	1	20.50	847.56	550	700	Palavakkam	Sirunai Errakulam Tank
15	Tiruvallur	Gummidipoondi	Mukkarambakkam	171.040	59.710	1.5	3.987	26.77	0.855	31.525	32.135	2	1	40.35	2090	2210	ı	Sengarai ayyaneri	-

								A	.N.KUP	PAM	ANIC	UT							
16	Tiruvallur	Gummidipoondi	Kilikodi Tank	204.980	17.800	2	1.68	1.68	0.73	12.42	12.88	4	1	18.60	374	2286	1400	Panpakkam Large Tank	Sombattu Tank
17	Tiruvallur	Gummidipoondi	Kilmudalambedu	210.065	41.860	2	3.63	3.63	0.71	16.65	17.05	5	1	45.00	627	3815	5200	-	Panpakkam Large Tank
18	Tiruvallur	Gummidipoondi	Panpakkam Large	139.810	59.980	2	3.16	8.8	1.23	15.25	16	5	2	51.92 3.66	029	2660	3200	Kilmudalam bedu Tank	Panpakkam Small Tank
19	Tiruvallur	Gummidipoondi	Panpakkam Small	45.000	1.410	2	0.57	4.66	0.17	14.8	15.55	2	1	40.00	250	730	2200	Panpakkam Large Tank	Enathimelpakk am Tank
20	Tiruvallur	Gummidipoondi	Peruvoyal Tank	123.000	17.070	2	2.59	2.59	0.42	30.48	31.85	4	1	32.30	584	2190	4600	Kilmudalam bedu Tank	Peruvoyal Putheri
21	Tiruvallur	Gummidipoondi	Peruvoyal Putheri	020.99	1.410	2	1.29	1.29	0.21	15.25	15.55	2	1	1.59	246	1585	2500	Peruvoyal Tank	Eliambedu
22	Tiruvallur	Gummidipoondi	Paranambedu Tank	98.230	4.170	2	0.78	0.78	1.82	12.16	12.62	3	1	23.20	462	1800	1200	Panpakkam Small Tank	Enathimelpakk am Tank
23	Tiruvallur	Gummidipoondi	Sombattu Tank	463.365	26.470	2	4.4	5.54	6.91	10.4	10.85	7	2	9.10 33.50	856	2650	1800	Kilikodi Tank	Arasur

24	Tiruvallur	Gummidipoondi	Enathimelpakkam Tank	153.650	11.340	2	3.88	12.38	0.32	10.53	11	5	2	51.80 30.48	1407	1990	2600	Parthambedu	Ayyanallur small
25	Tiruvallur	Ponneri	Asanabudur	99.790	22.620	2	0.725	0.725	0.834	5.335	5.640	4	2	21.3 11.27	356	3885	2000		Vanjivakkam small
26	Tiruvallur	Ponneri	Eliambedu	97.055	0.453	2	2.045	3.366	0.895	30.395	31.800	3	1			3020	2000		
27	Tiruvallur	Ponneri	Guduvanjeri hissa	136.630	15.840	2	5.178	20.038	0.736	8.945	9.405	6	2	63.4 18.3	1640	2940	1000	Kattavur	Medur large
28	Tiruvallur	Ponneri	Kattavur hissa tank	314.850	42.130	2	3.625	9.761	1.618	9.910	10.210	6	2	45.11 22.55	1190	3860	2000		
29	Tiruvallur	Ponneri	Appalavaram	53.125	2.719	2	1.605	7.146	0.155	8.380	8.840	2	2	79.25 12.19	1125	1555	1500		
30	Tiruvallur	Ponneri	Andavoyal	49.475	13.808	2	2.589	12.945	0.803	8.020	8.325	3	2	42.67 121.92	1266	2635	1200	Andavoyal	Ayyanallur
31	Tiruvallur	Ponneri	Arasur	91.315	23.625	2	3.884	3.884	1.062	8.980	9.435	3	1	121.92		4590		Sombattu	Medur
32	Tiruvallur	Ponneri	Medur large	811.820	50.120	2	7.249	11.935	1.522	7.315	7.695	12	3	14.94 50.29 10.50	1472	6875	10000	Guduvanjeri Hissa	

33	Tiruvallur	Ponneri	Medur krishnan thangal		1.120	2	0.207	0.207	0.089	7.450	7.760	3	1	15.24	100	770			Medur large
34	Tiruvallur	Ponneri	Avur large	283.290	28.600	2	5.670	16.621	1.477	5.790	6.400	4	2	30.48 15.24	1808	4835	2500	Andavoyal	llupakkam
35	Tiruvallur	Ponneri	Avur chitheri	30.760	0.850	2	0.518	0.518	0.052	5.790	6.250	2	1	15.24	183	610			Vembedu
36	Tiruvallur	Ponneri	Vanjivakkam large& small	224.170	30.371	2	2.201	2.667	1.517	4.270	4.725	4	2	30.35 11.75	1111	6455	4000	Asnabudur	-
						•		LAI	KSHMIP	URA	M AN	ICUT							
37	Tiruvallur	Ponneri	Kumarasirlapakkam	129.400	6.675	2	1.553	1.553	0.334	5.850	080.9	4	3	10.97 40.23 36.58	356	2035			
38	Tiruvallur	Ponneri	Perumbedu	318.440	49.865	3	5.282	9.320	1.709	5.135	5.595	4	2	21.64 34.14	1120	4300	2000		
		То	tal	6200.880	873.796		99.588	233.006	31.438			131	56	594	33596	88750	71700		

#### HYDRAULIC PARTICULARS OF NON SYSTEM TANKS Length of supply channel in Capacity in Mcft Free catchment Length of bund in metres MWL in metres Combined catchment in Discharge in Cusecs WSA in Sqkm FTL in metres Ayacut in Ha No of fillings No of Sluices weir in Sqkm District Sqkm SI.No Nos Length in Metres Name of Tank **Taluk** Lower tank Upper tank 24.600 24.000 56.630 Ammambakk 494.41 5.110 260 200 Ammambakkam 2 0.47 2 1 Uthukottai Ammambakkam 12.00 am Redgunta Chellamma 117.670 30.900 30.480 282.52 1200 Ammambakkam 750 Beemasamut 2 Uthukottai 2 0.20 1 22.80 Ammambakkam Chellamma hram 30.600 56.235 30.000 317.84 2.460 700 700 0.25 2 3 Uthukottai Avicheri Chitheri 2 25.00 Pudhucheri Tiruvallur 125.000 30.480 30.865 247.21 Chellamma Kandigai 069 Beemasamut 800 4 Uthukottai 2 0.11 1 3.40 Kanigala Kunda hram 45.585 30.480 30.945 9.350 494.41 2100 Gunipalayam Peddha 1067 Gunipalayam 5 Uthukottai 2 0.18 1 30.60 Cheruvu East 30.000 30.450 776.93 4.080 1000 2700 Gunipalayam Gunipalayam East 2 2 Alli eri 6 Uthukottai 0.18 27.10 pudu

7		Uthukottai	Seethanjeri	67.680	4.350	2			0.26	30.000	30.300	2	1	32.20	423.78	735	009	-	Kalavai
8		Uthukottai	Pennalurpettai Chinna Cheruvu	79.665	3.900	2			0.175	30.480	30.780	2	1	38.00	388.47	1100	1700	Reddikulam	Katchur Natteri
9		Uthukottai	Pennalurpettai Big	127.415	30.180	2			0.265	30.500	31.100	1	1	45.00	388.47	712	1200	Srinivasapuram Kasthuri Naidukunda	Katchur Natteri
10		Uthukottai	Pudhucheri Tank	96.085	8.770	2			0.17	30.480	31.090	2	1	21.00	317.84	1707	800	Avicheri	Katchur Natteri
11	Tiruvallur	Uthukottai	Srinivasapuram Kasthuri Naidukunda		2.010	2			0.18	32.000	32.600	1	1	15.60	282.52	512	2200	-	Pennalurpett ai Big
12		Uthukottai	Srinivasapuram Putheri		2.950	2			0.26	30.000	30.600	1	1	12.40	247.21	700	2000	-	Pennalurpett ai Big
13		Uthukottai	Athilivakkam Tank	43.400	2.420	2	0.9 6	2.23	0.16	58.820	59.740	2	1	39.70	388.47	914	2200	Alapakkam Tank	Velekapuram Big Tank
13	allur	Uthukottai	Perumal Odai		2.470	2			0.16	30.480	30.990	1	1	13.40	388.47	915	2200	Katchur Natteri	Velekapuram Big Tank
14	Tiruvallur	Uthukottai	Mamandur Kottavakkam Tank	40.010	5.150	2			1.42	30.480	30.990	1	1	15.00	176.58	700	1100	-	Perumal Odai
15		Uthukottai	Mambakkam Tank	204.885	45.190	2			7.8	24.380	24.850	6	1	60.00	2683.94	1890	2500	Peritivakkam Tank	Velekapuram Big Tank

16		Uthukottai	Kalavai Tank	61.490	11.150	2	2.7	4.84	0.18	65.230	65.830	1	1	21.60	640.99	470	2300	Seethanjeri Tank	Perumal Odai
17		Uthukottai	Peritivakkam Large & Small Tank	44.415	5.600	2	4.3	4.3	0.26	25.145	25.610	3	1	30.45	706.30	1640	3000	-	Mambakkam Tank
18		Uthukottai	Katchur Natteri	391.855	27.230	2			0.58	30.000	30.300	1	1	99.20	459.09	2590	0009	Avicheri	Pondavakka m Mukkani Thangal
19		Uthukottai	Pondavakkam Mukkani Thangal		5.120	2			0.38	30.480	30.915	1	1	20.30	282.52	680	400	Katchur Natteri	Perumal Odai
20		Uthukottai	Velekapuram Big Tank	124.770	11.340	2			2.5	15.240	15.840	3	1	27.30	317.84	1646	1800	Athilivakkam Tank	-
21		Uthukottai	Velekapuram Nagaleri	81.975	10.010	2			1.89	40.000	40.600	1	2	6.30 15.00	282.52	1100		-	-
22		Uthukottai	82. Panapakkam Tank	176.525	23.350	2			0.63	24.240	24.540	4	2	24.40 19.10	253	2256	3000	-	Panayacheri
23	vallur	Uthukottai	Alapakkam Tank	74.545	4.130	2			0.1	30.480	30.950	2	1	34.30	988.82	760	1200	Erumainaickanku ppam Tank	Kannigaipair Tank
24	Thiruvallur	Uthukottai	Enambakkam Tank	72.480	9.100	2	1.4 2	1.42	0.16	35.110	35.410	3	1	39.20	423.78	1567	2000	-	-
25		Uthukottai	Kalpattu Tank	92.570	7.890	2	3.1 1	4.53	0.2	36.665	37.135	4	1	37.00	706.30	1360	1700	-	-

	,																	1	
26		Uthukottai	Malandur Tank	108.085	9.300	2			0.86	49.500	51.500	2	1	21.20	247.21	006	1200	-	-
27		Uthukottai	Panapakkam Chitheri	77.960	4.530	2	2.5 9	13.36	0.45	30.480	31.080	2	1	67.35	1237	2422	2400	Vadamadurai Tank	Kannigaipair Tank
28		Uthukottai	Vadamadurai Tank	601.000	228.850	2	9.7 9	11.73	4.14	28.115	28.420	4	3	82.45 22.50 11.00	1271.34	3095	5200	Enambakkam Tank	82. Panapakkam Tank
29		Uthukottai	Manjankaranai tank	89.030	4.850	2													
30		Uthukottai	Ariyapakkam Tank	53.700	2.810	2			0.17	28.050	28.500	3	1	6.35	250	1173	700	Kakkavakkam Hissa Tank	-
31		Uthukottai	Athupakkam Tank	119.250	4.200	2	3.6 2	3.62	0.42	28.760	29.060	2	1	15.35	635.67	1707	1400	Kakkavakkam Hissa Tank	
32	allur	Uthukottai	Kannigaipair Tank	559.730	120.920	2	6.4 7	34.72	3.06	19.020	19.620	5	3	21.90 30.45 34.00	2330.79	4562	2900	82. Panapakkam Tank	Manjankaran ai
33	Tiruvallur	Uthukottai	Manjankaranai Small Tank	116.420	1.650	2	0.5 7	1.22	0.43	15.390	15.625	2	1	37.35	247.21	770	1500	Annathanakakka vakkam Tank	-
34		Uthukottai	43. Panapakkam Tank	150.250	8.780	2			0.60	15.240	15.690	4	1	26.00	1000	2256	3000	Perandur Tank	Latchivakkam Tank
35		Uthukottai	Sennankaranai Tank	125.825	2.010	2	1.2 4	4.04	0.18	32.000	32.600	1	1	23.00	706.30	1244	3200	-	Kakkavakka m Hissa Tank
'	' '		ı	1		n	1	'	1	1	' '	'		· '		'		1	1 I

36		Ponneri	Arani	245.630	74.040	2	1.8 12	3.185	1.672	22.68	23.21	4	2	10.35 13.70	532	3565	3000	Rallapadi large	Chinnambed u large
37		Ponneri	Chinnambedu large	670.620	300.000	2	8.6 21	10.74 4	4.7	18.925	19.46	7	2	39.00 30.50	1501	5820	4600	Maliyankuppam thangal	Kilmeni
38		Ponneri	Chinnambedu small	46.140	9.030	2	0.3 88	0.388	0.359	18.54	18.77	2	1	36.60	155	1390		-	Vadakkunallu r
39		Ponneri	Durainallur	79.630	9.580	2	0.9 06	0.906	0.567	14.275	14.505	2	1	46.30	328	1995	1	-	-
40	Tirvallur	Ponneri	Kilmeni	79.005	15.250	2	1.9 42	12.68 6	0.567	13.87	14.325	2	2	14.50 44.35	1181	1630		Chinnambedu Large	-
41	Tirv	Ponneri	Perunchery	73.375	3.178	2	0.4 8	0.18		15.00	15.30	1	1	16.00	145	591	1	-	-
42		Ponneri	Pondavakkam pudu	50.590	5.047	2	1.2 8	1.28	0.188	28.81	29.27	3	1	12.80		1189	1	-	-
43		Ponneri	Vadakkunallur	81.655	13.960	2	1.2 95	2.331	0.405	16.075	16.535	1	1	21.35	429	1845	1	Chinnambedu Small	Puduvoyal
44		Ponneri	Vairavankuppam	41.240	1.090	2	0.1 81	0.181	0.079	11.31	11.765	2	1	7.60	92	1675	1	-	-
45		Ponneri	Akkarapakkam	174.275	53.580	2	3.8 84	9.994	1.65	18.445	18.905	4	2	21.80 30.50	1184	2580	1	Thirunilai	-

46		Uthukottai	Rallapadi large	66.785	5.200	2	0.8 03	0.803	0.232	23.715	24.17	1	1	24.40	230	1075	ı	-	Arani
47	allur	Uthukottai	Tirunilai	93.635	19.030	2	1.9 42	3.055	0.613	19.72	20.13	2	1	29.40	503	2560		Velapakkam Small	Akkarapakka m
48	Tirvallur	Gummidipoondi	Puduvoyal	145.345	8.758	2	0.9	4.04	0.359	15.24	15.85	1	1	30.50	250	1463	1800	Vadakkunallur	-
49		Ponneri	Peravallur	80.130	9.076	2	0.5	0.984	0.984	12.45	12.83	2	1	21.65	330	1845	1	-	-
50		Ponneri	Bandikavanur large	55.105	1.790	2	1.3 46	1.346	0.138	16.125	16.585	2	2	7.95 48.75	319	1405	1	-	-
51		Ponneri	Bandikavanur small	58.490	0:630	2	0.2 59	0.259	0.087	15.88	16.26	1	1	15.25	140	585	1	-	-
52	allur	Uthukottai	Maduravasal	196.525	46.250	2	2.3	3.262	1.255	20.88	21.185	4	2	20.95 43.90	638	3215	1700	Panapakkam	-
53	Tiruvallur	Uthukottai	Panayancheri	184.305	33.060	2	0.2 29	0.229	1.007	21.565	21.825	3	1	50.90	434	3710	4300	Siyappanjeri	Akkarapakka m
54		Uthukottai	Velapakkam large	108.820	5.370	2	1.2 95	1.295	0.242	23.49	23.995	2	2	4.40 18.30	329	1680	1100	-	Siyappanjeri
55		Gummidipoondi	Karani	74.070	692.7	2	1.9 68	9.168	0.298	30.79	31.09	3	1	38.10	166	1950	2000	Nelvoy	-

56		Gummidipoondi	Mangalam	42.550	2.119	2	0.5 7	0.57		25.00	25.61	1	1	6.45	68	914	1	-	-
57		Gummidipoondi	Nelvoy	144.675	3.360	2	1.7 61	1.761	0.078	27.13	27.13	3	1	20.40	408	1980	1615	-	Karani palaya eri
58		Gummidipoondi	Paleswaram	67.295	1.413	2	1.0 36	1.036	0.052	29.25	30.63	2	1	8.85	125	1097	1	-	-
59		Gummidipoondi	Serpedu	85.390	5.420	2	2.1 49	2.149	0.207	31.93	32.385	1	1	22.25	441	006	500	-	Erukkuvoy
60	Tiruvallur	Uthukottai	Kadanallur	52.895	5.297	2	1.2	1.21	0.722	30.48	30.93	2	1					-	-
61		Uthukottai	Amirthanallur	146.040	12.360	2	3.2 39	3.239		14.64	15.09	1	2	34.75	149	2286		-	Adambakkam
62		Gummidipoondi	A.N. Kuppam Tank	133.435	7.060	2	0.9	7.74	0.19	15.25	15.83	2	2	40.00	626	2400	2500	Kannalur Pudhu Eri	Melmudala mbedu tank
63	Tiruvallur	Gummidipoondi	Erukkuvoy Tank	764.665	21.190	2	6.7 8	8.93	0.42	28.4	29.01	2	1	36.90	1140	1750	1500	Serppedu	Palavakkam tank
64	Tiruv	Gummidipoondi	Gummidipoondi Perumanjaneri	80.450	5.240	2	2.3 6	2.87	0.13	19.35	19.8	1	1	11.20	578	700	800	-	
65		Gummidipoondi	Gummidipoondi Hissa	501.220	27.740	2	7.3 8	11.99	0.64	14.02	14.5	7	2	23.30 45.70	1474	3750	2000	Melmudalambed u tank	Ayyanallur Large Tank

66		Gummidipoondi	Kannalur Pudhu Eri	67.815	6.550	2	1.0	1.04	0.32	25.71	26.16	2	1	20.42	287	1400	ı	-	Palavakkam tank
67		Ponneri	Kanagambakkam	40.500	6.700	2	2	2	0.32	15	15.45	2	1	24.00	360	1200	1000	Kilmudalam bedu Tank	Kollur Tank
68		Ponneri	Kollur Tank	42.110	2.800	2	1.0 5	1.05	0.18	11	11.45	3	1	57.00	855	1300	200	Kanagam bakkam Tank	Eliambedu
69		Gummidipoondi	Melmudalambedu	203.000	21.160	2	1.5 5	1.55	0.71	17.72	18.18	3	1	10.10	360	2400	2500	A.N. Kuppam Tank	Gummidipoo ndi Hissa
70		Gummidipoondi	Palavakkam tank	185.750	30.120	2	8.4 1	19.32	0.76	22.94	23.55	4	1	56.25	1738	2644	1	Erukkuvoy Tank	-
71		Gummidipoondi	Athupakkam Large	175.955	7.150	2	3.3 7	3.37	0.36	11.59	12.05	2	1	31.10	624	671	1	-	Athupakkam Kannaputheri Small
72		Gummidipoondi	Athupakkam Kannaputheri	175.	0:330	2	1.5 5	4.92	0.026	8.78	8.78	1	2	14.10 16.45	688	884	ı	Choliam bakkam	Rettambedu
73	Tiruvallur	Gummidipoondi	Ayyanallur Large	258.905	44.800	2	3.4	17.6	1.79	15.9	15.83	5	3	101.8 0	8642	3475	3000	Chinnacholiamba kkam	Kuruviagara m Tank
74		Gummidipoondi	Ayyanallur Small	157.405	6.700	2	0.8 6	0.86	0.363	14.75	15.21	2	1	20.12	1412	1463		Andavoyal	Avur large
75		Gummidipoondi	Chinnacholiambakkam Ochan Thangal	83.585	0.710	2	1.1 5	1.15	0.054	8.61	8.91	2	1	42.67	420	1224	3000	Gummidi poondi Hissa	Athupakkam Kannaputheri Small

76		Gummidipoondi	Kuruviagaram Tank	272.660	14.600	2	2.1	2.12	0.725	6.17	6.55	4	2	24.70 5.50	466	2195	2000	Rettambedu Tank	Periyakaram bur hissa
77		Gummidipoondi	Melakalani Hissa	198.515	34.850	2	5.0 2	5.85	1.3	6.61	7.22	4	1	60.96	1130	1830	4000	Sennavaram Tank	Umippedu
78		Gummidipoondi	Palaya Gummidipoondi Thamarai	0.000	11.860	2	2.6 7	2.7	0.34	14.44	14.74	3	1	18.30	726	1140	1	-	Ayyanallur Large Tank
79		Gummidipoondi	Rettambedu Tank	215.155	11.650	2	2.5 9	4.68	0.569	7.1	7.58	4	2	11.15 27.40	899	3340	1	Vazhudalam bedu	Kuruviagara m Tank
80	Tiruvallur	Gummidipoondi	Sennavaram Tank	51.685	3.020	2	0.9	2.9	0.13	8.08	8.53	2	2	15.24 30.48	920	022	1	Peria Natham Thattan Tank	Sennavara m savaraikula m
81	ijĖ	Gummidipoondi	Thervali kuttan kulam Thamarai & Thervali thamarai	46.365	0.860	2	0.1 8	1.27	0.039	12.34	12.95	2	1	13.40	249	460	1000	-	Ayyanallur Large Tank
82		Gummidipoondi	Vazhudalambedu Large & Small	83.185	6.700	2	2.1	2.1	0.31	8.18	8.64	4	1	21.30	430	1500		-	Rettambedu Tank
83	Tiruvallur	Ponneri	Aladu periya thangal	62.320	13.208	2	0.5 70	1.087	0.845	30.480	30.785	2	1	65.00		1030			
84	Tiruv	Ponneri	Erisivan	41.200	2.190	4	1.4 24	1.424	1.210	15.240	15.700	4	1			755	2000	-	-

85		Ponneri	Kummangalam	96.085	12.396	2	2.4 34	2.434	0.600	14.110	14.355	5	1	32.85	477	2830	3000		Venbakkam
86		Ponneri	Lakshmipuram	40.135	3.320	2	1.1 65	1.165	0.186	30.480	30.785	4	1	15.00		720	1500	-	-
87		Ponneri	Manopuram	50.180	8.334	2	0.7 25	0.725	0.663	15.240	15.545	3	1			910	1500	-	-
88		Ponneri	Thadaperumbakkam	208.410	27.970	2	3.8 84	8.440	0.974	30.195	30.480	7	1			2025			
89		Ponneri	Aladu	113.310	18.187	2	1.0 87	1.087	0.845	30.480	30.940	5	1	28.00		2080			
90		Ponneri	Onbakkam	79.130	6.600	2	1.2 43	1.243	0.460	15.240	15.545	4	2	13.30 13.00		1570		Thirupalaiva nam	
91		Ponneri	Sitrasur	43.800						14.295	14.295	1	1			1530			
92	Tiruvallur	Ponneri	Thiruppalaivanam	152.625	8.758	3	0.8 80	1.502	0.609	30.480	30.785	4	3	100 25.00 55.00		2615	1500		
93		Ponneri	Vembedu	73.610	11.089	2	1.2 95	10.48 6	0.388	5.485	5.870	4	1	52.30	1283	2735	2000	Avur large	Kachivoyal large
94		Ponneri	Vidathandalam	65.970	5.333	1.5	2.3 56	2.356	0.285	6.700	7.300	4	1	21.00		2100	200	Arasur large	Avur large

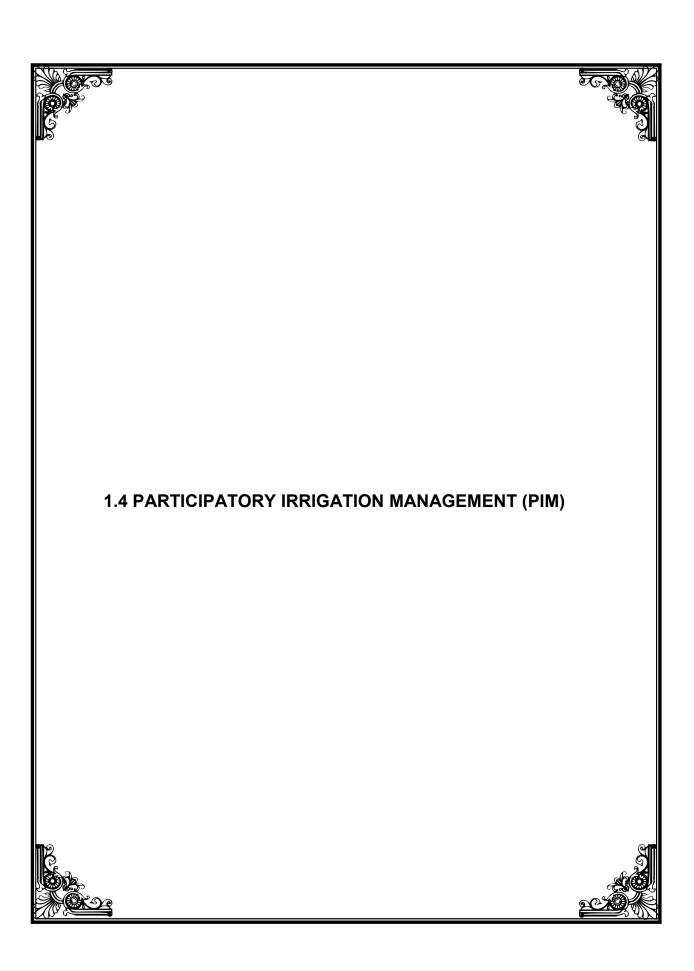
95		Ponneri	Annamalaicheri large	.375	8.864	2	1.0 62	1.062	0.777	2.310	2.770	3	1	15.20	306	3785			
96		Ponneri	Annamalaicheri small	121.	1.024	2	0.5 44	0.544	0.104	2.270	2.425	2	1	91.44	280	945			
97		Ponneri	Avurivakkam	41.025	5.756	2	0.5 18	0.518	0.518	2.220	2.525	4	1	21.30	233	2865			
98		Ponneri	Kanchivoyal	44.855	2.790	3	0.4 40	4.324	0.195	30.480	31.090	3	1	21.30	462	1160	2000	Vembedu	
99	Tiruvallur	Ponneri	Kolur small	127.480	16.033	2	2.6 67	2.667	0.973	14.815	15.120	5	1	82.29	620	2805	200	Kolur Large	
100		Ponneri	Kolur large	268.610	28.000	2	3.1 59	4.505	1.301	4.270	4.695	9	1	94.00	1500	3320	1000	Illupakkam	Kolur Small
101		Ponneri	Poovami large	135.540	14.620	2	1.6 05	1.605	0.647	4.070	4.450	2	1	28.65	387	2805	3000	Vembedu	Kanchivoyal
102		Ponneri	Poovami small	135	8.900	2	0.6 47	0.647	0.517	3.660	3.960	1	1	33.55	220	1005			
103		Ponneri	Pakkam large	84.985	4.167	2	0.3 63	0.363	0.258	2.850	2.925	3	2	8.69 8.69	132	2165			
104	Tiruvallur	Ponneri	Sirlapakkam large	129.410	11.018	2	0.6 21	0.621	0.621	2.745	2.745	7	1	16.15	193	3020			

105		Ponneri	Sirlapakkam small		0.742	2	0.5 96	0.596	0.052	2.115	2.420	2	1	30.50	200	430		-	-
106		Ponneri	llupakkam	96.380	15.080	2	1.3 72	1.372	0.539	5.595	6.050	3	2	49.68 15.24	1304	2350	1300	Avur large	Kolur large
107		Ponneri	Kanganimedu	40.275	4.273	2	2.0 71	2.071	0.155	3.355	3.660	1	2	37.50 14.02	547	1250			Periya karumbur Tank
108		Ponneri	Kudinelvoyal	62.325	7.240	2	1.1 65	2.045	0.505	3.155	3.310	5	1	30.48	496	2775	3000	Periyakarum bur Tank	
109		Ponneri	Kumaranjeri	66.115	19.353	2	1.5 79	1.579	0.886	5.690	5.990	2	2	11.27 15.55	846	2670	1500	Ayyanallur	
110	Tiruvallur	Ponneri	Panapakkam	99.390	11.018	2	0.6 47	0.647	0.647	4.570	4.800	3	2	35.51 148.8 1	496	3105	1500	Ayyanallur	
111		Ponneri	Periyaveppathur Large	138.500	9.271	2	3.2 36	3.236	0.569	2.575	3.035	3	2	18.29 15.24	1497	2410	1500	Ayyanallur	
112		Ponneri	Periyaveppathur Thangal	138	2.295	2	0.4 40	0.440	0.155	2.440	2.820	4	1	11.89	157	2010	1500		
113		Ponneri	Periyakarambur Hissa	202.665	26.486	2	5.0 49	10.30 4	1.476	4.830	5.340	6	1	31.70		4225	2000	Saganyam	Keerapakka m
114		Ponneri	Priyakarambur small	44.320	1.030	2	0.8 80	0.880	0.104	3.725	4.030	1	1	38.10	250	415			Agaram Hissa

115		Ponneri	Seliyambedu Aleri	71.625	6.815	2	1.2 95	1.295	0.336	2.895	3.050	2	1	8.69	330	1555		Injur vellanuri	
116		Ponneri	Segayam large	166.190	21.260	2	2.3 04	4.375	0.898	6.400	098.9	4	1			2575	3000		
117		Ponneri	Seganyam small	166.	0.565	2	0.4 92	4.867	0.078	5.260	5.870	1	1			1975	009		
118		Ponneri	Umippedu	88.020	10.277	2	0.8 80	3.806	0.372	30.175	30.785	4	1	17.68	539	1495			
119	Tiruvallur	Ponneri	Keerapakkam	67.580	19.000	2	2.5 37	15.58 5	1.115	2.850	3.765	6	1	45.72	1720	3180		Pallipalayam	Kallur
120		Ponneri	Kallur	182.510	17.763	2	1.2 17	16.54 4	0.959	2.315	2.700	7	1	94.50	144.1	3005		Keerapakkam	
121		Ponneri	Uppunelvoyal	118.570	6.286	2	1.1 39	1.528	0.388	2.545	2.850	3	1	60.96	400	2050		Periya karumbur	Keerapakka m
122		Ponneri	Pallipalayam	91.860	3.955	2	1.2 95	1.295	0.258	3.050	3.430	5	1	25.90	383	1585		Periya karumbur	Keerapakka m
123	Tiruvallur	Ponneri	Anuppampattu thangal	234.670	6.357	2	1.0 36	1.036		15.250	15.550	2	1			1150			
124	Tiruv	Ponneri	Athreyamangalam	122.600		2	3.1 59	8.673		15.240	15.850	4	1			1625			

125		Ponneri	Devadanam	273.550	49.865	3	5.2 82	9.320	1.709	5.135	5.595	4	2	29.25 111.4 0	2824	2355	1350	-	Velur large&small
126		Ponneri	Kadapakkam small		000.9	2	1.1 39	1.139	0.270	2.145	2.600	2	1	15.10	251	1875		Thathamanji	-
127		Ponneri	Pralayambakkam	196.455	10.418	2	1.6 05	1.605	0.569	2.590	3.050	4	1	19.20	385	2800	1250	-	-
128		Ponneri	Sirupalaverkadu seepaneri	56.875	2.896		0.6 47	2.693		1.540	1.925	4	1	30.50	599	2105		Kadapakkam Large	-
129	-	Ponneri	Sirupalaverkadu araneri										1	27.45				Kadapakkam Large	-
130		Ponneri	Thangalperumbulam	195.735	9.994	2	0.9 84	0.984	0.696	2.590	3.050	3	1	21.65	260	2780		-	-
131		Ponneri	Velur palla eri	53.825	11.795	2	2.0 71	4.401	0.630	5.565	6.020	3	1	89.70	1640	3040	1300	Velur Small	-
132	Tiruvallur	Ponneri	Velur ammaneri	199.335	3.284	2	2.3 30	2.330	0.182	5.975	6.430	2	1	89.90	1805	1640		Devadanam	Velur large
133		Ponneri	Kadapakkam large	107.395	5.085	2	1.7 09	1.709	0.354	2.310	2.845	3	1	15.25	385	2105		-	Sirupalaverka du seepaneri
134		Ponneri	Elavambedu	262.32	1.66	2	1.8 9	1.89	0.155	30.175	30.785	3	1			1370			

135	Ponneri	Vannipakkam large	200.885										-	ı	1880	1	-	-
136	Ponneri	Vannipakkam small		2.507	2	0.3 37	0.337	0.186	7.925	8.305	2	1	12.20	146			-	Nalur large
	To	tal	16118.235	2308.454		215.648	425.688	82.785			380	167	3263.32	78833.85	241051	153315		



## 1.1 SALIENT FEATURES OF IMPLEMENTATION OF PIM IN ARANIYAR SUB-BASIN

1. The Sub-Basin: This is one of the Five sub-basins of the Chennai River Basin. Totally 174 irrigation tanks and 2 Anicuts are under the control of Water Resources Organization (WRO) of Public Works Department (PWD) in this sub-basin. One Anicut namely Suruttapalli Anicut is situated in Andhra Pradesh and maintained by the Andhra Pradesh State Government Irrigation Department. The list of Infrastructures covered with more details are furnished in the Annexure -1. These Infrastructures are located within the Sub-Basin's hydraulic boundary spread over 215 villages of 3 Taluks in Tiruvallur District. The Total Command area under these Infrastructures worksout to 22319.115 Ha. (Anniexure1).

#### 2. Command area:

#### **System Tanks:**

(a) Surutapalli Anicut – 15 Nos : 2056.59 Ha
(b) A.N.Kuppam Anicut – 21 Nos : 3696.45 Ha
(c) Lakshmipuram Anicut – 2 Nos : 447.84 Ha

#### Non-System Tanks:

Ellapuram Block – 22 Nos : 3440.65 Ha

Poondi Block – 21 Nos : 1574.265 Ha

Gummidipoondi Block – 25 Nos : 4039.075 Ha

Cholavaram Block – 12 Nos : 1561.610 Ha

Minjur Block – 56 Nos : 5502.635 Ha

Total : 22319.115 Hectares

#### 3. An Assessment of number of WUAs.

i)	No of WUAs already formed in WRCP	16 Nos
ii)	Associates proposed to be formed under	121 Nos.
	IAMWARM Project covering 154tanks and	
	166 Villages only.	

iii)	The Total command area covered by the	18618.89 Hectare.
	above (121) WUAs works out to	
iv)	More details about formation of WUAs in	
	the Sub-Basin are made available in the	
	Annexure-1	

# 4. An account of "Awareness creation" among the farming community: Activities undertaken and "Walkthrough Survey" carried out:

- i) There are 174 Tanks and 2 Anicuts in the Sub-Basin spread over 215 villages as detailed out in Annexure 01. All these Villages were visited by the WRO officials and awareness about various activities, contemplated under IAMWARM project has been created.
- ii) Details of villages covered, walkthrough surveys conducted, farmers attended, list of works suggested by the farmers, list of works analyzed and finalized by WRO officials, are all furnished in the Annexure -02 and Annexure -03:
- 5. Schedule for completion of delineation and preparation for WUA documents, comprising of :
- i) Form I: Details to be notified by Districted Collectors (End of April -09)
- ii) Form II: WUA document to be notified by District Collectors (End of May 09)
- iii) Completion of preparatory works for the conduct of Elections for WUAs (End of July -09)
- 6. Schedule for conduct of Elections in the Sub-Basin for forming Management Committees (End of August 2009)
- 7. Support Organization (SOs).
  - i) Initiating and completing the process of publishing EOI to hire Support Organisation at Sub-Basin level (End of May 2009)
  - ii) Short listing and Providing Request for Proposals (RFPs) p all the short listed agencies, and obtaining Technical and Cost Proposals (Middle of June 2009)

iii) Selection and deployment of Support Organization to the Sub-Basin (End of July 2009)

#### 8. Appointment and the Role of Competent Authorities:

- i) Section 26 of the Tamil Nadu Farmer's Management of Irrigation Systems (TNFMIS) Act provides for the appointment of "Competent Authorities" to assist the respective Organiztion (WUA, Distributory Committee and Project Committee), in the Implementation and execution of all decisions taken by such farmers organization. Similarly, every farmer's organization shall extend such co-operation or assistance, as may be required by the competent Authority, for carrying out all the tasks related to implementation of TNFMIS Act.
- ii) Appointment of Competent Authorities for the WUAs proposed to be formed under IAMWARM project is based on the "WRO section Officer wise" distribution as indicated below.

Name of the WRO Sub Divisional Officers/Section Officers working in the Araniyar Sub-Basin:

#### a. Araniyar Basin sub division: All WUAs of this Sub Basin

a.	Section Officer, WRO, Irrigation Section	WUAs 1 to 13 and
	Uthukottai.	WUAs 67 to 93
b.	Section Officer, WRO, Irrigation Section	WUAs 59 to 66 and 94
	Arani.	to 98
C.	Section Officer, WRO, Lakshmipuram Anicut	WUAs 14 and WUAs
	Section, Kavarapettai.	99 to 121 & 57 to 58
d.	Section Officer, WRO, Irrigation Section	WUAs 15&16 and
	Ponneri.	WUAs 15 to 40 &42 to
		46
e.	Section Officer, WRO, Irrigation Section	WUAs 41, 47 to 56
	Minjur.	

## 9. Involvement of farmers in the preparation "Scheme Modernization Plans".

- i) Based on the outcome of the "Awareness Creation Programme" and walkthrough survey carried out with the involvement of farmers, a list of tasks proposed to be taken up for "Modernization" under IAMWARM Project was discussed with 2294 No. of farmers from 235 Villages. The final list of tasks proposed to be exhibited in the the Village Administrative Officers Office and Panchayat Office.
- ii) It is proposed to conduct the meeting with the farmers and they will be informed about the contract details soon after finalization of contract for carrying out "Modernization of Irrigation Systems" a "Notice Board" with the details about the nature of works, its cost, period of contract and Name of the contractor will all be fixed at the site of work, as well as the Executive Engineer of WRO, who has been designated as the Nodal Officer for the Sub-Basin concerned.
- the operation and maintenance responsibilities to the farmers concerned, if the tasks as desired by the farmers in the command area are not included in the modernization of the system and also in case, some of the tasks already included and planned are not implemented due to some reasons or other.
- iv) The WRO officers were also informed that they are personally responsible for handing over the irrigation systems, under IAMWARM Project.

#### 10. Current status of Recovery of water charges :

- i) An enquiry conduced with the "Village Administrative Officers" (VAOs) of randomly selected villages (25 numbers out of 215 Villages) located with in the Sub-Basin the normal water charges recovery as informed by the VAO, works out to 20-30% only, about the expected percentage of 80-90%.
- ii) With the proposal to form new WUAs under IAMWARM in "Araniyar Sub-Basin" the Managing Committee will be trained to take up the responsibility of improving the water charges recovery percentage. These will be followed

up, after completing the modernization tasks and handing over of the O & M responsibilities to WUAs.

#### 11. "Capacity Building" of the WUA farmers:

- i) The "Support Organization Group" will prepare "Training Modules" required for building the capacity of the WUA farmers, based on a "Training Needs" Analysis. They will also organize various "Capacity Building" programs at suitable locations within the Sub-Basin command area, to benefit the farmers of the WUAs in the Sub-Basin.
- ii) The "Support Organization" will also arrange for organization the "Study Tours" both within and outside the state to enhance their knowledge and experiences which will help them to improve the crop productivity and there by the farmer's income.
- iii) The support Organization will also conduct necessary "Awareness programme" and impart training to educate the farmers of the WUAs in all aspects of the TNFMIS Act, TNFMS Rules and Election procedures for constituting the "Managing Committee" of the WUAs.
- 12. The "Component Authorities" appointed for the Sub-Basin will also be trained to effectively to interact with WUA farmers and maintain good report and relationship with the farming community in the Sub-Basin.

Annexure: 1

### <u>AN ASSESSMENT OF COMMAND AREA AND WUAS UNDER THE CONTROL OF WRO OF PWD IN ARANIYAR SUB – BASIN</u>

WUA No.	Name of Irrigation systems	and Area in Ha.	Location of th	ne command Area		Commo under	rage of and Area different cts (Ha)		f formation of the sub basin
Working.	and Tanks	Command Ha.	Village	Taluk	District	WRCP and others	IAMWARM	Formed under WRCP	To be formed under IAMWARM
	SYSTEM TANKS								
WUA - 1	Kakkavakkam Hissa Tank	540.955	Kakkavakkam	Uthukottai		-	540.955	-	Yes
WUA - 2	Latchivakkam Tank	171.940	Latchivakkam	Uthukottai		-	171.940	-	Yes
WUA - 3	Palavakkam Hissa Tank	103.055	Palavakkam	Uthukottai		-	103.055	-	Yes
WUA - 3	Sirunai Errakulam Tank	Joint	Sirunai Errakulam	Uthukottai	llur	-	Joint	-	Yes
WUA - 3	Palavakkam Kuppam Thangal	Joint	Palavakkam	Uthukottai	Tiruvallur	-	Joint	-	Yes
WUA - 4	Perandur Tank	268.390	Perandur	Uthukottai	Tir	-	268.390	-	Yes
WUA - 5	Sengarai Hissa Tank	281.860	Sengarai	Uthukottai		-	281.860	-	Yes
WUA - 5	Sengarai Ammaneri Tank	Joint	Sengarai	Uthukottai		-	Joint	-	Yes
WUA - 5	Sengarai Ayyaneri Tank	Joint	Sengarai	Uthukottai		-	Joint	-	Yes
WUA - 5	Soolaimeni Thudapatheri	40.290	Soolaimeni	Uthukottai		-	40.290	-	Yes
WUA - 6	Senjiagaram Tank	136.770	Senjiagaram	Uthukottai		-	136.770	-	Yes
WUA - 6	Senjiagaram Odai Thangal	Joint	Senjiagaram	Uthukottai		-	Joint	-	Yes
WUA - 6	Senjiagaram Singilikuppam Tank	Joint	Senjiagaram	Uthukottai		-	Joint	-	Yes
WUA - 7	Rettambedu Tank	215.155	Rettambedu	Gummudipoondi		-	215.155	-	Yes
WUA - 8	Uthukottai Hissa Tank	342.290	Uthukottai	Uthukottai		-	342.290	-	Yes

WUA - 9	Mukkarambakkam	171.040	Mukkarambakkam	Gummudipoondi		-	171.040	-	Yes
WUA - 10	Enathimelpakkam Tank	153.650	Enathimelpakkam	Gummudipoondi		-	153.650	-	Yes
WUA - 11	Kumarasirlapakkam	129.400	Kumarasirlapakkam	Ponneri		-	129.400	-	Yes
WUA - 12	Perumbedu	318.440	Perumbedu	Ponneri		-	318.440	-	Yes
	NON-SYSTEM TANKS								
WUA - 13	Arani	245.630	Arani	Ponneri		-	245.630	-	Yes
WUA - 14	Bandikavanur large	55.105	Bandikavanur	Ponneri		-	55.105	-	Yes
WUA - 14	Bandikavanur small	58.490	Bandikavanur	Ponneri		-	58.490	-	Yes
WUA - 15	Chinnambedu large	670.620	Chinnambedu	Ponneri		-	670.620	-	Yes
WUA - 16	Chinnambedu small	46.140	Chinnambedu	Ponneri		-	46.140	-	Yes
WUA - 17	Kilmeni	79.005	Kilmeni	Ponneri		-	79.005	-	Yes
WUA - 18	Peravallur	80.130	Peravallur	Ponneri		-	80.13	-	Yes
WUA - 19	Perunchery	73.375	Perunchery	Ponneri		-	73.375	-	Yes
WUA - 20	Pondavakkam pudu	50.590	Pondavakkam	Ponneri		-	50.590	-	Yes
WUA - 21	Vadakkunallur	81.655	Vadakkunallur	Ponneri		-	81.655	-	Yes
WUA - 22	Vairavankuppam	18.240	Vairavankuppam	Ponneri	Tiruvallur	-	18.240	-	Yes
WUA - 23	Maduravasal	196.525	Maduravasal	Uthkottai	2	-	196.525	-	Yes
WUA - 24	Tirunilai	93.635	Tirunilai	Uthkottai	i=	-	93.635	-	Yes
WUA - 25	Puduvoyal	145.345	Puduvoyal	Gummudipoondi		-	145.345	-	Yes
WUA - 26	Annamalaicheri large	121.375	Annamalaicheri	Ponneri		-	121.375	-	Yes
WUA - 26	Annamalaicheri small	Joint	Annamalaicheri	Ponneri		-	Joint	-	Yes
WUA - 27	Avurivakkam	39.025	Avurivakkam	Ponneri		-	39.025	-	Yes
WUA - 28	Aladu	113.310	Aladu	Ponneri		-	113.31	-	Yes
WUA - 28	Aladu periya thangal	62.320	Aladu	Ponneri		-	62.320	-	Yes
WUA - 29	Erisivan	39.620	Erisivan	Ponneri		-	39.620	-	Yes
WUA - 30	llupakkam	96.380	Ilupakkam	Ponneri		-	96.380	-	Yes
WUA - 31	Kallur	182.510	Kallur	Ponneri		-	182.51	-	Yes
WUA - 32	Kanchivoyal	44.855	Kanchivoyal	Ponneri		-	44.855	-	Yes
WUA - 33	Kanganimedu	37.275	Kanganimedu	Ponneri		-	37.275	-	Yes
WUA - 34	Keerapakkam	67.580	Keerapakkam	Ponneri	Tiruvallur	-	67.58	-	Yes
WUA - 35	Kolur large	268.610	Kolur	Ponneri	II	-	268.610	-	Yes

WUA - 37   Kudinelvoyal   62.325   Kudinelvoyal   Ponneri	WUA - 36	Kolur small	127.480	Kolur	Ponneri		-	127.480	-	Yes
WUA - 38         Kumaranjeri         66.115         Kumaranjeri         Ponneri           WUA - 39         Kummangalam         96.085         Kummangalam         Ponneri           WUA - 40         Lakshmipuram         28.135         Lakshmipuram         28.135         -         Yes           WUA - 41         Manopuram         50.180         Manopuram         Ponneri         -         28.135         -         Yes           WUA - 42         Onbakkam         79.130         Onbakkam         Ponneri         -         50.180         -         Yes           WUA - 43         Panapakkam         99.390         Panapakkam         Ponneri         -         79.130         -         Yes           WUA - 44         Periyaveppathur Large         138.500         Periyaveppathur         Ponneri         -         99.390         -         Yes           WUA - 45         Peovami large         135.540         Poovami         Ponneri         Ponneri           WUA - 46         Polini alray         91.860         Palipalayam         Ponneri         -         133.540         -         Yes           WUA - 47         Periyakarambur small         44.320         Priyakarambur         Ponneri         -         44.320<	WUA - 37	Kudinelvoyal	62.325	Kudinelvoyal	Ponneri	1	-	62.325	-	Yes
WUA - 40         Lakshmipuram         28.135         Lakshmipuram         Ponneri           WUA - 41         Manopuram         50.180         Manopuram         Ponneri           WUA - 42         Onbakkam         79.130         Onbakkam         Ponneri           WUA - 43         Panapakkam         99.390         Panapakkam         Ponneri           WUA - 44         Periyaveppathur Large         138.500         Periyaveppathur         Ponneri           WUA - 44         Periyaveppathur Tangal         Joint         Periyaveppathur         Ponneri           WUA - 45         Poovami large         135.540         Poovami         Ponneri           WUA - 45         Poovami large         135.540         Poovami         Ponneri           WUA - 46         Pallipalayam         91.860         Peliyakarambur         Ponneri           WUA - 47         Periyakarambur Hissa         202.665         Periyakarambur         Ponneri           WUA - 48         Pakkam large         84.985         Pakkam         Ponneri           WUA - 50         Sirlapakkam small         Joint         Seliyambedu         Ponneri           WUA - 51         Sitrasur         43.800         Sirlapakkam         Ponneri           WUA - 52	WUA - 38	Kumaranjeri	66.115	Kumaranjeri	Ponneri		-	66.115	-	Yes
WUA - 41         Manopuram         50.180         Manopuram         Ponneri           WUA - 42         Onbakkam         79.130         Onbakkam         Ponneri           WUA - 43         Panapakkam         99.390         Panapakkam         Ponneri           WUA - 44         Periyaveppathur Large         138.500         Periyaveppathur         Ponneri           WUA - 44         Periyaveppathur Thangal         Joint         Periyaveppathur         Ponneri           WUA - 45         Poovami large         135.540         Poovami         Ponneri           WUA - 45         Poovami small         Joint         Poovami         Ponneri           WUA - 46         Pallipalayam         91.860         Periyakarambur         Ponneri           WUA - 47         Periyakarambur Hissa         202.665         Periyakarambur         Ponneri           WUA - 48         Palkan large         84.985         Pakkam         Ponneri           WUA - 49         Piryakarambur small         44.320         Priyakarambur         Ponneri           WUA - 49         Piryakarambur small         44.320         Priyakarambur         Ponneri           WUA - 49         Piryakarambur small         44.320         Priyakarambur         Ponneri	WUA - 39	Kummangalam	96.085	Kummangalam	Ponneri		-	96.085	-	Yes
WUA - 42         Onbakkam         79.130         Onbakkam         Ponneri           WUA - 43         Panapakkam         99,390         Panapakkam         Ponneri           WUA - 44         Periyaveppathur Large         138,500         Periyaveppathur         Ponneri           WUA - 44         Periyaveppathur Thangal         Joint         Periyaveppathur         Ponneri           WUA - 45         Poovami large         135,540         Poovami         Ponneri           WUA - 45         Poovami small         Joint         Poovami         Ponneri           WUA - 46         Pallipalayam         91,860         Pallipalayam         Ponneri           WUA - 47         Periyakarambur Hissa         202,665         Periyakarambur         Ponneri           WUA - 47         Priyakarambur small         44,320         Priyakarambur         Ponneri           WUA - 48         Pakkam large         84,985         Pakkam         Ponneri           WUA - 50         Sirlapakkam small         Joint         Sirlapakkam         Ponneri           WUA - 51         Sitrisaur         43,800         Sitrasur         Ponneri           WUA - 52         Seganyam small         Joint         Seganyam         Ponneri           WUA - 53<	WUA - 40	Lakshmipuram	28.135	Lakshmipuram	Ponneri		-	28.135	-	Yes
WUA - 43         Panapakkam         99,390         Panapakkam         Ponneri           WUA - 44         Periyaveppathur Large         138,500         Periyaveppathur         Ponneri           WUA - 44         Periyaveppathur Thangal         Joint         Periyaveppathur         Ponneri           WUA - 45         Poovami large         135,540         Poovami         Ponneri           WUA - 45         Poovami small         Joint         Poovami         Ponneri           WUA - 46         Pallipalayam         91,860         Pallipalayam         Ponneri           WUA - 47         Periyakarambur Hissa         202,665         Periyakarambur         Ponneri           WUA - 47         Priyakarambur small         44,320         Priyakarambur         Ponneri           WUA - 47         Priyakarambur small         44,320         Priyakarambur         Ponneri           WUA - 48         Pakkam large         84,985         Pakkam         Ponneri           WUA - 50         Sirlapakkam large         129,410         Sirlapakkam         Ponneri           WUA - 51         Sitrasur         43,800         Sitrasur         Ponneri           WUA - 52         Seganyam large         166,190         Seganyam         Ponneri	WUA - 41	Manopuram	50.180	Manopuram	Ponneri		-	50.180	-	Yes
WUA - 44         Periyaveppathur Large         138.500         Periyaveppathur         Ponneri           WUA - 44         Periyaveppathur Thangal         Joint         Periyaveppathur         Ponneri           WUA - 45         Poovami large         135.540         Poovami         Ponneri           WUA - 45         Poovami small         Joint         Poovami         Ponneri           WUA - 46         Pallipalayam         Ponneri         -         Joint         -         Yes           WUA - 47         Periyakarambur Hissa         202.665         Periyakarambur         Ponneri         -         -         -         -         -         Yes           WUA - 47         Priyakarambur Hissa         202.665         Periyakarambur         Ponneri         -         -         -         -         -         Yes           WUA - 47         Priyakarambur small         44.320         Priyakarambur         Ponneri         -         202.665         -         Yes           WUA - 48         Pakkam large         84.985         Pakkam         Ponneri         -         135.540         -         Yes           WUA - 50         Sirlapakkam large         19.010         Sirlapakkam         Ponneri         -         12.410 <td>WUA - 42</td> <td>Onbakkam</td> <td>79.130</td> <td>Onbakkam</td> <td>Ponneri</td> <td></td> <td>-</td> <td>79.130</td> <td>-</td> <td>Yes</td>	WUA - 42	Onbakkam	79.130	Onbakkam	Ponneri		-	79.130	-	Yes
WUA - 44         Periyaveppathur Thangal         Joint         Periyaveppathur         Ponneri           WUA - 45         Poovami large         135.540         Poovami         Ponneri           WUA - 45         Poovami small         Joint         Poovami         Ponneri           WUA - 46         Pallipalayam         91.860         Pallipalayam         Ponneri           WUA - 47         Periyakarambur Hissa         202.665         Periyakarambur         Ponneri           WUA - 47         Periyakarambur small         44.320         Priyakarambur         Ponneri           WUA - 48         Pakkam large         84.985         Pakkam         Ponneri           WUA - 50         Sirlapakkam large         129.410         Sirlapakkam         Ponneri           WUA - 50         Sirlapakkam small         Joint         Sirlapakkam         Ponneri           WUA - 51         Sitrasur         43.800         Sitrasur         Ponneri           WUA - 52         Segayam large         166.190         Segayam         Ponneri           WUA - 53         Tadaperumbakkam Tank         208.410         Tadaperumbakkam         Ponneri           WUA - 54         Thiruppalaivanam         152.625         Thiruppalaivanam         Ponneri      <	WUA - 43	Panapakkam	99.390	Panapakkam	Ponneri		-	99.390	-	Yes
WUA - 45         Poovami large         135.540         Poovami         Ponneri           WUA - 45         Poovami small         Joint         Poovami         Ponneri           WUA - 46         Pallipalayam         91.860         Pallipalayam         Ponneri           WUA - 47         Periyakarambur Hissa         202.665         Periyakarambur         Ponneri           WUA - 47         Priyakarambur small         44.320         Priyakarambur         Ponneri           WUA - 48         Pakkam large         84.985         Pakkam         Ponneri           WUA - 49         Seliyambedu Aleri         71.625         Seliyambedu         Ponneri           WUA - 50         Sirlapakkam large         129.410         Sirlapakkam         Ponneri           WUA - 50         Sirlapakkam small         Joint         Sirlapakkam         Ponneri           WUA - 50         Sirlapakkam small         Joint         Segayam         Ponneri           WUA - 51         Sitrasur         43.800         Sitrasur         Ponneri           WUA - 52         Segayam small         Joint         Segayam Ponneri           WUA - 53         Tadaperumbakkam Tank         208.410         Tadaperumbakkam         Ponneri           WUA - 55         <	WUA - 44	Periyaveppathur Large	138.500	Periyaveppathur	Ponneri		-	138.500	-	Yes
WUA - 45         Poovami small         Joint         Poovami         Ponneri           WUA - 46         Pallipalayam         91.860         Pallipalayam         Ponneri           WUA - 47         Periyakarambur Hissa         202.665         Periyakarambur         Ponneri           WUA - 47         Priyakarambur small         44.320         Priyakarambur         Ponneri           WUA - 48         Pakkam large         84.985         Pakkam         Ponneri           WUA - 49         Seliyambedu Aleri         71.625         Seliyambedu         Ponneri           WUA - 50         Sirlapakkam large         129.410         Sirlapakkam         Ponneri           WUA - 50         Sirlapakkam small         Joint         Sirlapakkam         Ponneri           WUA - 51         Sitrasur         43.800         Sitrasur         Ponneri           WUA - 52         Seganyam Iarge         166.190         Segayam         Ponneri           WUA - 53         Tadaperumbakkam Tank         208.410         Tadaperumbakkam         Ponneri           WUA - 54         Thiruppalaivanam         152.625         Thiruppalaivanam         Ponneri           WUA - 55         Uppunelvoyal         118.570         Uppunelvoyal         Ponneri	WUA - 44	Periyaveppathur Thangal	Joint	Periyaveppathur	Ponneri		-	Joint	-	Yes
WUA - 46         Pallipalayam         91,860         Pallipalayam         Ponneri           WUA - 47         Periyakarambur Hissa         202.665         Periyakarambur         Ponneri           WUA - 47         Priyakarambur small         44.320         Priyakarambur         Ponneri           WUA - 48         Pakkam large         84,985         Pakkam         Ponneri           WUA - 49         Seliyambedu Aleri         71,625         Seliyambedu         Ponneri           WUA - 50         Sirlapakkam large         129,410         Sirlapakkam         Ponneri           WUA - 50         Sirlapakkam small         Joint         Sirlapakkam         Ponneri           WUA - 51         Sitrasur         43,800         Sitrasur         Ponneri           WUA - 52         Segayam large         166,190         Segayam         Ponneri           WUA - 52         Seganyam small         Joint         Seganyam         Ponneri           WUA - 53         Tadaperumbakkam Tank         208,410         Tadaperumbakkam         Ponneri           WUA - 54         Thiruppalaivanam         152,625         Thiruppalaivanam         Ponneri           WUA - 55         Uppunelvoyal         Ponneri         -         118,570         Yes	WUA - 45	Poovami large	135.540	Poovami	Ponneri		-	135.540	-	Yes
WUA - 47         Periyakarambur Hissa         202.665         Periyakarambur         Ponneri           WUA - 47         Priyakarambur small         44,320         Priyakarambur         Ponneri           WUA - 48         Pakkam large         84,985         Pakkam         Ponneri           WUA - 49         Seliyambedu Aleri         71,625         Seliyambedu         Ponneri           WUA - 50         Sirlapakkam large         129,410         Yes           WUA - 50         Sirlapakkam small         Joint         Sirlapakkam         Ponneri           WUA - 50         Sirlapakkam small         Joint         Sirlapakkam         Ponneri           WUA - 51         Sitrasur         43,800         Sitrasur         Ponneri           WUA - 52         Segayam large         166,190         Segayam         Ponneri           WUA - 52         Seganyam small         Joint         Seganyam         Ponneri           WUA - 53         Tadaperumbakkam Tank         208,410         Tadaperumbakkam         Ponneri           WUA - 54         Thiruppalaivanam         152,625         Thiruppalaivanam         Ponneri           WUA - 55         Uppunelvoyal         Ponneri         -         118,57         Yes           WUA - 56<	WUA - 45	Poovami small	Joint	Poovami	Ponneri		-	Joint	-	Yes
WUA - 47         Priyakarambur small         44,320         Priyakarambur         Ponneri           WUA - 48         Pakkam large         84,985         Pakkam         Ponneri           WUA - 49         Seliyambedu Aleri         71,625         Seliyambedu         Ponneri           WUA - 50         Sirlapakkam large         129,410         Sirlapakkam         Ponneri           WUA - 50         Sirlapakkam small         Joint         Sirlapakkam         Ponneri           WUA - 51         Sitrasur         43,800         Sitrasur         Ponneri           WUA - 52         Segayam large         166,190         Seganyam         Ponneri           WUA - 52         Seganyam small         Joint         Seganyam         Ponneri           WUA - 52         Seganyam small         Joint         Seganyam         Ponneri           WUA - 53         Tadaperumbakkam Tank         208,410         Tadaperumbakkam         Ponneri           WUA - 54         Thiruppalaivanam         152,625         Thiruppalaivanam         Ponneri           WUA - 56         Uppunelvoyal         118,570         Uppunelvoyal         Ponneri           WUA - 57         Vembedu         73,610         Vembedu         Ponneri           WUA - 59 <td>WUA - 46</td> <td>Pallipalayam</td> <td>91.860</td> <td>Pallipalayam</td> <td>Ponneri</td> <td></td> <td>-</td> <td>-</td> <td>-</td> <td>Yes</td>	WUA - 46	Pallipalayam	91.860	Pallipalayam	Ponneri		-	-	-	Yes
WUA - 48         Pakkam large         84,985         Pakkam         Ponneri           WUA - 49         Seliyambedu Aleri         71,625         Seliyambedu         Ponneri           WUA - 50         Sirlapakkam large         129,410         Sirlapakkam         Ponneri           WUA - 50         Sirlapakkam small         Joint         Sirlapakkam         Ponneri           WUA - 51         Sitrasur         43,800         Sitrasur         Ponneri           WUA - 52         Seganyam large         166,190         Seganyam         Ponneri           WUA - 52         Seganyam small         Joint         Seganyam         Ponneri           WUA - 52         Seganyam small         Joint         Seganyam         Ponneri           WUA - 53         Tadaperumbakkam Tank         208,410         Tadaperumbakkam         Ponneri           WUA - 54         Thiruppalaivanam         Ponneri         -         152,625         Tyes           WUA - 55         Uppunelvoyal         118,570         Uppunelvoyal         Ponneri         -         118,57         Yes           WUA - 56         Umippedu         88,020         Umippedu         Ponneri         -         88,020         -         Yes           WUA - 59	WUA - 47	Periyakarambur Hissa	202.665	Periyakarambur	Ponneri		-	202.665	-	Yes
WUA - 49         Seliyambedu Aleri         71.625         Seliyambedu         Ponneri           WUA - 50         Sirlapakkam large         129.410         Sirlapakkam         Ponneri           WUA - 50         Sirlapakkam small         Joint         Sirlapakkam         Ponneri           WUA - 51         Sitrasur         43.800         Sitrasur         Ponneri           WUA - 52         Segayam large         166.190         Segayam         Ponneri           WUA - 52         Seganyam small         Joint         Seganyam         Ponneri           WUA - 52         Seganyam small         Joint         Seganyam         Ponneri           WUA - 53         Tadaperumbakkam Tank         208.410         Tadaperumbakkam         Ponneri           WUA - 54         Thiruppalaivanam         152.625         Thiruppalaivanam         Ponneri           WUA - 55         Uppunelvoyal         118.570         Uppunelvoyal         Ponneri           WUA - 56         Umippedu         88.020         Umippedu         Ponneri           WUA - 58         Vidathandalam         65.970         Vidathandalam         Ponneri           WUA - 59         Anuppampattu thangal         234.670         Anuppampattu         Ponneri           W	WUA - 47	Priyakarambur small	44.320	Priyakarambur	Ponneri	]	-	44.320	-	Yes
WUA - 50         Sirlapakkam large         129.410         Sirlapakkam         Ponneri           WUA - 50         Sirlapakkam small         Joint         Sirlapakkam         Ponneri           WUA - 51         Sitrasur         43.800         Sitrasur         Ponneri           WUA - 52         Segayam large         166.190         Segayam         Ponneri           WUA - 52         Seganyam small         Joint         Seganyam         Ponneri           WUA - 53         Tadaperumbakkam Tank         208.410         Tadaperumbakkam         Ponneri           WUA - 54         Thiruppalaivanam         152.625         Thiruppalaivanam         Ponneri           WUA - 55         Uppunelvoyal         118.570         Uppunelvoyal         Ponneri           WUA - 56         Umippedu         88.020         Umippedu         Ponneri           WUA - 57         Vembedu         73.610         Vembedu         Ponneri           WUA - 58         Vidathandalam         65.970         Vidathandalam         Ponneri           WUA - 59         Anuppampattu thangal         234.670         Anuppampattu         Ponneri           WUA - 60         Athreyamangalam         122.600         Athreyamangalam         Ponneri	WUA - 48	Pakkam large	84.985	Pakkam	Ponneri		-	84.985	-	Yes
WUA - 50         Sirlapakkam small         Joint         Sirlapakkam         Ponneri           WUA - 51         Sitrasur         43.800         Sitrasur         Ponneri           WUA - 52         Segayam large         166.190         Segayam         Ponneri           WUA - 52         Seganyam small         Joint         Seganyam         Ponneri           WUA - 53         Tadaperumbakkam Tank         208.410         Tadaperumbakkam         Ponneri           WUA - 54         Thiruppalaivanam         Ponneri           WUA - 55         Uppunelvoyal         Ponneri           WUA - 56         Umippedu         Ponneri           WUA - 57         Vembedu         Ponneri           WUA - 58         Vidathandalam         65.970         Vidathandalam         Ponneri           WUA - 59         Anuppampattu thangal         234.670         Anuppampattu         Ponneri           WUA - 60         Athreyamangalam         122.600         Athreyamangalam         Ponneri	WUA - 49	Seliyambedu Aleri	71.625	Seliyambedu	Ponneri		-	71.625	-	Yes
WUA - 51         Sitrasur         43.800         Sitrasur         Ponneri           WUA - 52         Segayam large         166.190         Segayam         Ponneri           WUA - 52         Seganyam small         Joint         Seganyam         Ponneri           WUA - 53         Tadaperumbakkam Tank         208.410         Tadaperumbakkam         Ponneri           WUA - 54         Thiruppalaivanam         152.625         Thiruppalaivanam         Ponneri           WUA - 55         Uppunelvoyal         Ponneri         -         118.57         Yes           WUA - 56         Umippedu         88.020         Umippedu         Ponneri         -         88.020         -         Yes           WUA - 57         Vembedu         73.610         Vembedu         Ponneri         -         73.610         -         Yes           WUA - 58         Vidathandalam         65.970         Vidathandalam         Ponneri         -         65.970         Yes           WUA - 59         Anuppampattu thangal         234.670         Anuppampattu         Ponneri         -         234.670         -         Yes           WUA - 60         Athreyamangalam         122.600         Athreyamangalam         Ponneri         - <t< td=""><td>WUA - 50</td><td>Sirlapakkam large</td><td>129.410</td><td>Sirlapakkam</td><td>Ponneri</td><td></td><td>-</td><td>129.410</td><td>-</td><td>Yes</td></t<>	WUA - 50	Sirlapakkam large	129.410	Sirlapakkam	Ponneri		-	129.410	-	Yes
WUA - 52         Segayam large         166.190         Segayam         Ponneri           WUA - 52         Seganyam small         Joint         Seganyam         Ponneri           WUA - 53         Tadaperumbakkam Tank         208.410         Tadaperumbakkam         Ponneri           WUA - 54         Thiruppalaivanam         152.625         Thiruppalaivanam         Ponneri           WUA - 55         Uppunelvoyal         Ponneri         -         152.625         -         Yes           WUA - 56         Umippedu         88.020         Umippedu         Ponneri         -         88.020         -         Yes           WUA - 57         Vembedu         73.610         Vembedu         Ponneri         -         73.610         -         Yes           WUA - 58         Vidathandalam         65.970         Vidathandalam         Ponneri         -         65.970         Yes           WUA - 59         Anuppampattu thangal         234.670         Anuppampattu         Ponneri         -         234.670         -         Yes           WUA - 60         Athreyamangalam         122.600         Athreyamangalam         Ponneri         -         122.600         -         Yes	WUA - 50	Sirlapakkam small	Joint	Sirlapakkam	Ponneri		-	Joint	-	Yes
WUA - 52         Seganyam small         Joint         Seganyam         Ponneri           WUA - 53         Tadaperumbakkam Tank         208.410         Tadaperumbakkam         Ponneri           WUA - 54         Thiruppalaivanam         152.625         Thiruppalaivanam         Ponneri           WUA - 55         Uppunelvoyal         Ponneri         -         118.57         -         Yes           WUA - 56         Umippedu         88.020         Umippedu         Ponneri         -         88.020         -         Yes           WUA - 57         Vembedu         73.610         Vembedu         Ponneri         -         73.610         -         Yes           WUA - 58         Vidathandalam         65.970         Vidathandalam         Ponneri         -         65.970         -         Yes           WUA - 59         Anuppampattu thangal         234.670         Anuppampattu         Ponneri         -         234.670         -         Yes           WUA - 60         Athreyamangalam         122.600         Athreyamangalam         Ponneri         -         122.600         -         Yes	WUA - 51	Sitrasur	43.800	Sitrasur	Ponneri		-	43.800	-	Yes
WUA - 53         Tadaperumbakkam Tank         208.410         Tadaperumbakkam         Ponneri           WUA - 54         Thiruppalaivanam         152.625         Thiruppalaivanam         Ponneri           WUA - 55         Uppunelvoyal         118.570         Uppunelvoyal         Ponneri           WUA - 56         Umippedu         Ponneri         -         118.57         -         Yes           WUA - 57         Vembedu         Ponneri         -         88.020         -         Yes           WUA - 58         Vidathandalam         65.970         Vidathandalam         Ponneri         -         65.970         -         Yes           WUA - 59         Anuppampattu thangal         234.670         Anuppampattu         Ponneri         -         234.670         -         Yes           WUA - 60         Athreyamangalam         122.600         Athreyamangalam         Ponneri         -         122.600         -         Yes	WUA - 52	Segayam large	166.190	Segayam	Ponneri		-	166.190	-	Yes
WUA - 54         Thiruppalaivanam         152.625         Thiruppalaivanam         Ponneri           WUA - 55         Uppunelvoyal         118.570         Uppunelvoyal         Ponneri           WUA - 56         Umippedu         88.020         Umippedu         Ponneri           WUA - 57         Vembedu         73.610         Vembedu         Ponneri           WUA - 58         Vidathandalam         65.970         Vidathandalam         Ponneri           WUA - 59         Anuppampattu thangal         234.670         Anuppampattu         Ponneri           WUA - 60         Athreyamangalam         122.600         Athreyamangalam         Ponneri	WUA - 52	Seganyam small	Joint	Seganyam	Ponneri		-	Joint	-	Yes
WUA - 55         Uppunelvoyal         118.570         Uppunelvoyal         Ponneri           WUA - 56         Umippedu         88.020         Umippedu         Ponneri           WUA - 57         Vembedu         73.610         Vembedu         Ponneri           WUA - 58         Vidathandalam         65.970         Vidathandalam         Ponneri           WUA - 59         Anuppampattu thangal         234.670         Anuppampattu         Ponneri           WUA - 60         Athreyamangalam         122.600         Athreyamangalam         Ponneri	WUA - 53	Tadaperumbakkam Tank	208.410	Tadaperumbakkam	Ponneri		-	208.41	-	Yes
WUA - 56         Umippedu         88.020         Umippedu         Ponneri         Feature         -         88.020         -         Yes           WUA - 57         Vembedu         73.610         Vembedu         Ponneri         -         73.610         -         Yes           WUA - 58         Vidathandalam         65.970         Vidathandalam         Ponneri         -         65.970         -         Yes           WUA - 59         Anuppampattu thangal         234.670         Anuppampattu         Ponneri         -         234.670         -         Yes           WUA - 60         Athreyamangalam         122.600         Athreyamangalam         Ponneri         -         122.600         -         Yes	WUA - 54	Thiruppalaivanam	152.625		Ponneri		-	152.625	-	Yes
WUA - 58         Vidatifiandalam         Ponneri         -         65.970         -         Yes           WUA - 59         Anuppampattu thangal         234.670         Anuppampattu         Ponneri         -         234.670         -         Yes           WUA - 60         Athreyamangalam         122.600         Athreyamangalam         Ponneri         -         122.600         -         Yes	WUA - 55	Uppunelvoyal	118.570	Uppunelvoyal	Ponneri		-	118.57	-	Yes
WUA - 58         Vidatifiandalam         Ponneri         -         65.970         -         Yes           WUA - 59         Anuppampattu thangal         234.670         Anuppampattu         Ponneri         -         234.670         -         Yes           WUA - 60         Athreyamangalam         122.600         Athreyamangalam         Ponneri         -         122.600         -         Yes	WUA - 56	Umippedu	88.020	Umippedu	Ponneri	]	-	88.020	-	Yes
WUA - 58         Vidatifiandalam         Ponneri         -         65.970         -         Yes           WUA - 59         Anuppampattu thangal         234.670         Anuppampattu         Ponneri         -         234.670         -         Yes           WUA - 60         Athreyamangalam         122.600         Athreyamangalam         Ponneri         -         122.600         -         Yes	WUA - 57	Vembedu	73.610	Vembedu	Ponneri	] 2	-	73.610	-	Yes
WUA - 60 Athreyamangalam 122.600 Athreyamangalam Ponneri - 122.600 - Yes	WUA - 58	Vidathandalam	65.970	Vidathandalam	Ponneri	_ <b>≔</b>	-	65.970	-	Yes
	WUA - 59	Anuppampattu thangal	234.670	Anuppampattu	Ponneri		-	234.670	-	Yes
WUA - 61         Devadanam         273.550         Devadanam         Ponneri         -         273.550         -         Yes	WUA - 60	Athreyamangalam	122.600		Ponneri		-	122.600	-	Yes
	WUA - 61	Devadanam	273.550	Devadanam	Ponneri		-	273.550	-	Yes

WUA - 62	Elavambedu	262.320	Elavambedu	Ponneri		-	262.320	-	Yes
WUA - 63	Kadapakkam large	81.340	Kadapakkam	Ponneri		ı	81.34	-	Yes
WUA - 63	Kadapakkam small	26.055	Kadapakkam	Ponneri		-	26.055	-	Yes
WUA - 64	Pralayambakkam	196.455	Pralayambakkam	Ponneri		-	196.455	-	Yes
WUA - 65	Sirupalaverkadu seepaneri	32.315	Sirupalaverkadu	Ponneri		-	32.315	-	Yes
WUA - 65	Sirupalaverkadu araneri	24.560	Sirupalaverkadu	Ponneri		-	24.560	-	Yes
WUA - 66	Thangalperumbulam	195.735	Thangalperumbulam	Ponneri		-	195.735	-	Yes
WUA - 67	Velur palla eri	53.825	Velur	Ponneri		-	53.825	-	Yes
WUA - 67	Velur ammaneri	199.335	Velur	Ponneri	5	ı	199.335	-	Yes
WUA - 68	Vannipakkam large	200.885	Vannipakkam	Ponneri		1	200.885	-	Yes
WUA - 68	Vannipakkam small	200.805	Vannipakkam	Ponneri	Tiruvallur	1	200.805	-	Yes
WUA - 69	Kanagambakkam	40.500	Kanagambakkam	Ponneri	ı	1	40.500	-	Yes
WUA - 69	Kollur Tank	42.110	Kollur	Ponneri		-	42.110	-	Yes
WUA - 70	Sennavaram Tank	51.685	Sennavaram	Gummudipoondi		-	51.685	-	Yes
WUA - 71	Durainallur	79.630	Durainallur	Ponneri		-	79.630	-	Yes
WUA - 72	Akkarapakkam	174.275	Akkarapakkam	Uthukottai		-	174.275	-	Yes
WUA - 73	Amirthanallur	146.040	Amirthanallur	Uthukottai		-	146.040	-	Yes
WUA - 73	Kadanallur	52.895	Kadanallur	Uthukottai		-	52.895	-	Yes
WUA - 74	Thervali Kuttankulam Thangal& Thervali Thamarai	46.365	Thervali	Gummudipoondi		_	46.365	_	Yes
WUA - 74	82. Panapakkam Chitheri	77.960	82. Panapakkam	Uthukottai		-	77.960	-	Yes
WUA - 75	82. Panapakkam largeTank		82. Panapakkam	Uthukottai		-		-	Yes
WUA - 75	Panayancheri	176.525	Panayancheri			-	176.525	-	
WUA - 77	Rallapadi large	184.305 66.785	Rallapadi	Uthukottai Uthukottai		-	184.305 66.785	-	Yes Yes
WUA - 77	Velapakkam large	108.820	Velapakkam	Uthukottai		-	108.820	-	Yes
WUA - 78	Ariyapakkam Tank	53.700	Ariyapakkam	Uthukottai		-	53.700	-	Yes
WUA - 79	Alapakkam Tank	74.545	Alapakkam	Uthukottai		-	74.545	-	Yes
WUA - 81	Athupakkam Tank		Athupakkam			-		-	Yes
WUA - 81	Enambakkam Tank	119.250	Enambakkam	Uthukottai		-	119.250	-	Yes
WUA - 82	Kalpattu Tank	72.480 92.570	Kalpattu	Uthukottai		-	72.480	-	Yes
WUA - 83	Kannigaipair Tank	1	Kannigaipair	Uthukottai		-	92.570	-	
-	Malandur Tank	559.730	Malandur	Uthukottai		-	559.730	-	Yes
WUA - 85	IVIAIAIIUUI TATIK	108.085	iviaiailuui	Uthukottai		-	108.085	-	Yes

WUA - 86	Manjankaranai large tank	89.030	Manjankaranai	Uthukottai		-	89.03	_	Yes
WUA - 86	Manjankaranai Small Tank	116.420	Manjankaranai	Uthukottai		-	116.420	-	Yes
WUA - 87	43. Panapakkam Tank	150.250	43. Panapakkam	Uthukottai		-	150.250	-	Yes
WUA - 88	Sennankaranai Tank	125.825	Sennankaranai	Uthukottai	_	-	125.825	-	Yes
WUA - 89	Vadamadurai Tank	601.000	Vadamadurai	Uthukottai	all a	-	601.000	-	Yes
WUA - 90	Chellamma Kandigai Kanigala Kunda	11.450	Ammambakkam	Uthukottai	Tiruvallur	-	11.450	_	Yes
WUA - 90	Ammambakkam	16.280	Ammambakkam	Uthukottai		-	16.280	-	Yes
WUA - 90	Ammambakkam Chellamma	40.350	Ammambakkam	Uthukottai		-	40.350	-	Yes
WUA - 90	Seethanjeri	49.820	Seethanjeri	Uthukottai	uv all	-	49.820	-	Yes
WUA - 91	Athilivakkam Tank	43.400	Athilivakkam	Uthukottai		-	43.400	-	Yes
WUA - 92	Perumal Odai	Joint	Athilivakkam	Uthukottai		-	Joint	-	Yes
WUA - 92	Avicheri Chitheri	56.235	Avicheri	Uthukottai		-	56.235	-	Yes
WUA - 92	Pudhucheri Tank	96.085	Pudhucheri	Uthukottai		-	96.085	-	Yes
WUA - 93	Gunipalayam Peddha Cheruvu	45.585	Gunipalayam	Uthukottai		-	45.585	-	Yes
WUA - 93	Gunipalayam East	52.170	Gunipalayam	Uthukottai		-	52.170	-	Yes
WUA - 94	Kalavai Tank	61.490	Kalavai	Uthukottai		-	61.490	-	Yes
WUA - 95	Katchur Natteri	391.855	Katchur	Uthukottai		-	391.855	-	Yes
WUA - 95	Pondavakkam Mukkani Thangal	Joint	Pondavakkam	Uthukottai		-	Joint	-	Yes
WUA - 96	Mamandur Kottavakkam Tank	36.610	Mamandur Kottavakkam	Uthukottai		-	36.610	-	Yes
WUA - 97	Mambakkam Tank	204.885	Mambakkam	Uthukottai		-	204.885	-	Yes
WUA - 98	Pennalurpettai Chinna Cheruvu	79.685	Pennalurpettai	Uthukottai		-	79.685	-	Yes
WUA - 99	Pennalurpettai Big	127.415	Pennalurpettai	Uthukottai		-	127.415	-	Yes
WUA - 100	Peritivakkam Large & Small Tank	44.415	Peritivakkam	Uthukottai		-	44.415	-	Yes
WUA - 101	Vazhudalambedu Large & Small	83.185	Vazhudalambedu	Gummudipoondi		-	83.185	-	Yes
WUA - 102	Kannalur Pudhu Eri	67.815	Kannalur	Gummudipoondi		-	67.815	-	Yes
WUA - 103	Srinivasapuram Kasthuri Naidukunda	4.960	Srinivasapuram	Uthukottai		-	4.960	-	Yes

WUA - 104	Srinivasapuram Putheri	17.610	Srinivasapuram	Uthukottai	-	17.610	-	Yes
WUA - 104	Velekapuram Big Tank	124.770	Velekapuram	Uthukottai	-	124.770	-	Yes
WUA - 105	Velekapuram Nagaleri	81.975	Velekapuram	Uthukottai	-	81.975	-	Yes
WUA - 106	Karani	74.070	Karani	Gummudipoondi	-	74.070	-	Yes
WUA - 107	Mangalam	42.550	Mangalam	Gummudipoondi	-	42.550	-	Yes
WUA - 108	Nelvoy	144.675	Nelvoy	Gummudipoondi	-	144.675	-	Yes
WUA - 109	Paleswaram	67.295	Paleswaram	Gummudipoondi	-	67.295	-	Yes
WUA - 110	Serpedu	85.390	Serpedu	Gummudipoondi	-	85.390	-	Yes
WUA - 111	Athupakkam Large	175.955	Athupakkam	Gummudipoondi	-	175.955	-	Yes
WUA - 111	Athupakkam Kannaputheri	Joint	Athupakkam	Gummudipoondi	-	Joint	-	Yes
WUA - 112	A.N. Kuppam Tank	133.435	A.N. Kuppam	Gummudipoondi	-	133.435	-	Yes
WUA - 113	Ayyanallur Large&small	258.905	Ayyanallur	Gummudipoondi	-	258.905	-	Yes
WUA - 114	Chinnacholiambakkam Ochan Thangal	83.585	Chinnacholiambakkam	Gummudipoondi	-	83.585	-	Yes
WUA - 115	Erukkuvoy Tank	764.665	Erukkuvoy	Gummudipoondi	-	764.665	-	Yes
WUA - 116	Gummidipoondi Perumanjaneri	80.450	Gummidipoondi	Gummudipoondi	-	80.450	-	Yes
WUA - 116	Gummidipoondi Hissa	501.220	Gummidipoondi	Gummudipoondi	-	501.220	-	Yes
WUA - 117	Kuruviagaram Tank	272.660	Kuruviagaram	Gummudipoondi	-	272.660	-	Yes
WUA - 118	Melakalani Hissa	198.515	Melakalani	Gummudipoondi	-	198.515	-	Yes
WUA - 119	Melmudalambedu	203.000	Melmudalambedu	Gummudipoondi		203.00	-	Yes
WUA - 120	Palavakkam tank	195.750	Palavakkam	Gummudipoondi		195.75	-	Yes
WUA - 121	Palaya Gummidipoondi Thamarai	Joint	Palaya Gummidipoondi	Gummudipoondi	-	Joint	-	Yes
		WUA alre	eady Formed					
	System Tanks							
WUA - 122	Andavoyal	49.475	Andavoyal	Ponneri	49.475	-	Yes	-
WUA - 123	Arasur	91.315	Arasur	Ponneri	91.315	-	Yes	-
WUA -124	Medur large	811.820	Medur	Ponneri	811.820	-	Yes	-
WUA -124	Medur krishnan thangal	Joint	Medur	Ponneri	Joint	-	Yes	-
WUA - 125	Avur large	283.290	Avur	Ponneri	283.290	-	Yes	-
WUA - 125	Avur chitheri	30.760	Avur	Ponneri	30.760	-	Yes	-
WUA -126	Vanjivakkam large & Small	224.170	Vanjivakkam	Ponneri	224.170	-	Yes	-

WUA -127	Kilikodi Tank	204.980	Kilikodi	Gummudipoondi		204.980	-	Yes	-
WUA - 128	Kilmudalambedu	210.065	Kilmudalambedu	Gummudipoondi		210.065	-	Yes	-
WUA - 129	Panpakkam Large	139.810	Panpakkam	Gummudipoondi		139.810	-	Yes	-
WUA -129	Panpakkam Small	45.000	Panpakkam	Gummudipoondi		45.000	-	Yes	-
WUA -130	Peruvoyal Tank	123.000	Peruvoyal	Gummudipoondi	Gummudipoondi		-	Yes	-
WUA - 130	Peruvoyal Putheri	66.070	Peruvoyal	Gummudipoondi	Ī	66.070	-	Yes	-
WUA - 131	Paranambedu Tank	98.230	Paranambedu	Gummudipoondi	ĭ×a	98.230	-	Yes	-
WUA -132	Sombattu Tank	463.385	Sombattu	Ponneri	l ≒	463.385	-	Yes	-
WUA -133	Asanabudur	99.790	Asanabudur	Ponneri		99.790	-	Yes	-
WUA - 134	Eliambedu	97.055	Eliambedu	Ponneri		97.055	-	Yes	-
WUA - 135	Guduvanjeri hissa	136.630	Guduvanjeri	Ponneri		136.630	-	Yes	-
WUA -136	Kattavur Hissa Tank	314.850	Kattavur	Ponneri		314.850	-	Yes	-
WUA -137	Appalavaram	53.125	Appalavaram	Ponneri		53.125	-	Yes	-
						3700.225			18618.89

### **ABSTRACT**

1	Command Area already covered under WRCP and other Project / Schemes	3700.225 Hectares
2	Command Area proposed to be covered under IAMWARM Project	18618.89 Hectares
3	Total command area controlled by WRO of PWD in the Sub Basin	22319.115 Hectares
4	Total No. of WUAs already formed under WRCP	16 Nos
5	Total No. of WUAs proposed to be formed under IAMWARM	121 Nos.
6	Total No. of WUAs that will cover the entire Sub-Basin	137 Nos.

Annexure: 2

Details of " Awareness Creation Activities and Walk - Through Surveys"

			1		
			Awareness	Walk through	
			Programme (No.	survey (No. of	
			of farmers	Farmers	
	D-4 4	Niaman af the colling of	attended)	participated)	
SI.	Date of	Names of the villages	(prepare the list of	(prepare the list of	Remarks
No.	visit	visited	Farmers with	Farmers with	
			Acknowledgement	Acknowledgement	
			seperately and	seperately and	
			attach)	attach)	
1	29.10.2008	Gunipalayam,	auaony	attaon)	
'		Ammabakkam, Sithanjeri,	24	15	
2	30.10.2008		Z4	15	
2	30.10.2008	Mambakkam, Mamandur kottivakkam,			
		Kalavai.			
		italaval.	42	24	
3	31.10.2008	Katchoor,Perunjeri,			
		Pondavakkam,			
		Pennalurpettai,			
	04.44.0000	Srinivasapuram.	54	30	
4	01.11.2008	Puducheri, Avicheri,			
		Peritivakkam,	40	00	
5	04.11.2008	Velagapuram.	48	26	
5	04.11.2006	Manjankaranai, Annathana kakavakkam, Kannigaipair,			
		Alapakkam, 82.			
		Panapakkam, Velapakkam,			
	05.44.0000		45	28	
6	05.11.2008	Maladur, Kalpattu,			
		Enambakkam, Vengal, Vadamadurai,			
		Erumainaickan kuppam,			
		Kakavakkam.	103	58	
7	06.11.2008	43. Panapakkam,	100		
'	502000	Sennankaranai,			
		Latchivakkam, Perandur,			
		Palavakkam, Úthukkottai.	42	24	
8	07.11.2008	Athupakkam, Ariyapakkam,	43	24	
"	01.11.2000	Soolaimeni, Sengarai,			
		sengiagaram.			
			88	49	
9	07.11.2008	Chinnambedu, Arani,			
		Kilmeni, Vadakkunallur,	_		
	00.44.5555	Durainallur.	35	18	
10	08.11.2008	Pondavakkam, Peravallur,			
		Perunjeri, Vairavan			
		kuppam, Bandikavanur.	60	34	
11	12.11.2008	Akkarapakkam, Thiunilai,			
		Amirthanallur, Kadanallur,			
		Panayancheri, Rallapady, Maduravasal.			
		iviauui avasai.	138	74	

12	13.11.2008	Nolvov Mangalam			1
'2	13.11.2006	Nelvoy, Mangalam, serppedu, Paleswaram,			
		Karadiputhur,			
		Mukkarampakkam, Karani,			
		Puduvoyal.	106	55	
13	06.11.2008	Peruvoyal,			
		Keelmudalambedu,			
		Melmudalambedu, A. N.			
		Kuppam, Palavakkam,			
		Erukkuvoy.	90	52	
14	07.11.2008	Panbakkam,			
		Gummudipoondi,	50	00	
45	00.44.0000	Enathimelpakkam.	52	30	
15	08.11.2008	Ayyanallur, Kuruviagaram,			
		Rettambedu, Vadzhuthigaimedu.			
		vauznutnigaimeuu.	55	29	
16	11.11.2008	Athupakkam, Melakalani,			
		Sennavaram, Natham,	_	_	
	40.44.0000	Thervali.	62	36	
17	12.11.2008	Paranambedu, Kilikadi,			
		sompattu, Kollanur,			
		Kanagambakkam, Kollur.	78	45	
18	04.11.2008	Kummanglam,			
		Thadaperumpakkam,			
		Aladu, Kumara	70	40	
10	0E 11 2000	sirlapakkam.	78	42	
19	05.11.2008	Eliambedu, Kattavur, Arasur, Apaalavaram,			
		Andavoyal, Sitrasur.	440		
	00.44.0000		112	64	
20	06.11.2008	Medur, Vidathandalam,			
		Vembedu, Avur, Ilupakkam, Panapakkam, Kumarajeri,			
		Periyakarambur.			
	07.11.5555		117	68	
21	07.11.2008	Erisivan, Lakshmipuram,			
		Perumbedu, Kolur,			
		Uppunelvoyal.	137	79	
22	10.11.2008	Guduvanjeri, Sirlapakkam,	-	-	
		Thiruppalaivanam,			
		Onbakkam, Kanchivoyal,			
		Pakkam, Avurivakkam,			
		Puvami, Periyaveppathur.	167	98	
23	11.11.2008	Kudinelvoyal, Seliambedu,			
		Pallipalayam,.			
		Keerapakkam,			
		Kanganimedu, Seganyam,			
	0444-555	Umippedu, Annamalaicheri.	142	78	
24	04.11.2008	Minjur, Merattur,			
		Vellambakkam, Thotakadu,			
		Neidavoyal, Kalpakkam.	62	36	
25	05.11.2008	Sirupalaverkadu,			
		Kadapakkam,			
		Pralyambakkam,	78	44	
		Thagaperunbulam.	10	44	

Vanjivakkam, Thathamanji, Kattur, Voyalur, Thiuvellavoyal, Velur,	119	69	
Elavambedu, Vannipakkam, Anuppampattu, Athipattu.	113	70	
Athreyamagalam, Devadanam, Nalur.	46	25	
	Kattur, Voyalur, Thiuvellavoyal, Velur, Elavambedu, Vannipakkam, Anuppampattu, Athipattu. Athreyamagalam,	Kattur, Voyalur, Thiuvellavoyal, Velur, Elavambedu, Vannipakkam, Anuppampattu, Athipattu. Athreyamagalam, Devadanam, Nalur.	Kattur, Voyalur, Thiuvellavoyal, Velur, Elavambedu, Vannipakkam, Anuppampattu, Athipattu. Athreyamagalam, Devadanam, Nalur.

Annexure - 03

Details of Modernisation works as suggested by the Farmers and as finalaised by the officials of WRO

SI. No.	Date of	Name of the	Outcome of walk through survey a	nd discussions with farmers	
INO.	visit	villages visited	Works suggested by Farmers	Works finalaised by	
1	29.10.2008	Gunipalayam, Ammabakkam, Sithanjeri,	Scrub jungles are to be cleared, tank to be Desilted and bund to be strengthened, Damaged sluices and weirs are to be repaired / reconstructed, supply and surplus channels are to be desilted, Shutters are to be provided for the inlets Field channels are to be linned, encroachments in the WSA are to be evicted and demarcated, Social Bore wells are to be errected, All the mordern agricultural machineries & equipments are to be provided, Ground water recharge ponds (agriculture ponds) are to be provided and Vetinary hospitals are to be provided	Instead of Complete desilting only strengthening the tank bund to the standards proposed. Lining the field channel has not proposed. Except the above all other works suggested by farmers are included and finalised.	
2	30.10.2008	Mambakkam, Mamandur kottivakkam, Athilivakkam, Kalavai.	Scrub jungles are to be cleared, tank to be Desilted and bund to be strengthened, Damaged sluices and weirs are to be repaired / reconstructed, supply and surplus channels are to be desilted, Shutters are to be provided for the inlets Field channels are to be linned, encroachments in the WSA are to be evicted and demarcated, Social Bore wells are to be errected, All the mordern agricultural machineries & equipments are to be provided, Ground water recharge ponds (agriculture ponds) are to be provided and Vetinary hospitals are to be provided	Instead of Complete desilting only strengthening the tank bund to the standards proposed. Lining the field channel has not proposed. Except the above all other works suggested by farmers are included and finalised.	

3	31.10.2008	Katchoor,Perunjeri, Pondavakkam, Pennalurpettai, Srinivasapuram.	Scrub jungles are to be cleared, tank to be Desilted and bund to be strengthened, Damaged sluices and weirs are to be repaired / reconstructed, supply and surplus channels are to be desilted, Shutters are to be provided for the inlets Field channels are to be linned, encroachments in the WSA are to be evicted and demarcated, Social Bore wells are to be errected, All the mordern agricultural machineries & equipments are to be provided, Ground water recharge ponds (agriculture ponds) are to be provided and Vetinary hospitals are to be provided	Instead of Complete desilting only strengthening the tank bund to the standards proposed. Lining the field channel has not proposed. Except the above all other works suggested by farmers are included and finalised.
4	01.11.2008	Puducheri, Avicheri, Peritivakkam, Velagapuram.	Scrub jungles are to be cleared, tank to be Desilted and bund to be strengthened, Damaged sluices and weirs are to be repaired / reconstructed, supply and surplus channels are to be desilted, Shutters are to be provided for the inlets Field channels are to be linned, encroachments in the WSA are to be evicted and demarcated, Social Bore wells are to be errected, All the mordern agricultural machineries & equipments are to be provided, Ground water recharge ponds (agriculture ponds) are to be provided and Vetinary hospitals are to be provided	Instead of Complete desilting only strengthening the tank bund to the standards proposed. Lining the field channel has not proposed. Except the above all other works suggested by farmers are included and finalised.

5	04.11.2008	Manjankaranai, Annathana kakavakkam, Kannigaipair, Alapakkam, 82. Panapakkam, Velapakkam,	Scrub jungles are to be cleared, tank to be Desilted and bund to be strengthened, Damaged sluices and weirs are to be repaired / reconstructed, supply and surplus channels are to be desilted, Shutters are to be provided for the inlets Field channels are to be linned, encroachments in the WSA are to be evicted and demarcated, Social Bore wells are to be errected, All the mordern agricultural machineries & equipments are to be provided, Ground water recharge ponds (agriculture ponds) are to be provided and Vetinary hospitals are to be provided	Instead of Complete desilting only strengthening the tank bund to the standards proposed. Lining the field channel has not proposed. Except the above all other works suggested by farmers are included and finalised.
6	05.11.2008	Maladur, Kalpattu, Enambakkam, Vengal, Vadamadurai, Erumainaickan kuppam, Kakavakkam.	Scrub jungles are to be cleared, tank to be Desilted and bund to be strengthened, Damaged sluices and weirs are to be repaired / reconstructed, supply and surplus channels are to be desilted, Shutters are to be provided for the inlets Field channels are to be linned, encroachments in the WSA are to be evicted and demarcated, Social Bore wells are to be errected, All the mordern agricultural machineries & equipments are to be provided, Ground water recharge ponds (agriculture ponds) are to be provided and Vetinary hospitals are to be provided	Instead of Complete desilting only strengthening the tank bund to the standards proposed. Lining the field channel has not proposed. Except the above all other works suggested by farmers are included and finalised.

7	06.11.2008	43. Panapakkam, Sennankaranai, Latchivakkam, Perandur, Palavakkam, Uthukkottai.	Scrub jungles are to be cleared, tank to be Desilted and bund to be strengthened, Damaged sluices and weirs are to be repaired / reconstructed, supply and surplus channels are to be desilted, Shutters are to be provided for the inlets Field channels are to be linned, encroachments in the WSA are to be evicted and demarcated, Social Bore wells are to be errected, All the mordern agricultural machineries & equipments are to be provided, Ground water recharge ponds (agriculture ponds) are to be provided and Vetinary hospitals are to be provided	Instead of Complete desilting only strengthening the tank bund to the standards proposed. Lining the field channel has not proposed. Except the above all other works suggested by farmers are included and finalised.
8	07.11.2008	Athupakkam, Ariyapakkam, Soolaimeni, Sengarai, sengiagaram.	Scrub jungles are to be cleared, tank to be Desilted and bund to be strengthened, Damaged sluices and weirs are to be repaired / reconstructed, supply and surplus channels are to be desilted, Shutters are to be provided for the inlets Field channels are to be linned, encroachments in the WSA are to be evicted and demarcated, Social Bore wells are to be errected, All the mordern agricultural machineries & equipments are to be provided, Ground water recharge ponds (agriculture ponds) are to be provided and Vetinary hospitals are to be provided	Instead of Complete desilting only strengthening the tank bund to the standards proposed. Lining the field channel has not proposed. Except the above all other works suggested by farmers are included and finalised.

9	07.11.2008	Chinnambedu, Arani, Kilmeni, Vadakkunallur, Durainallur.	Scrub jungles are to be cleared, tank to be Desilted and bund to be strengthened, Damaged sluices and weirs are to be repaired / reconstructed, supply and surplus channels are to be desilted, Shutters are to be provided for the inlets, Field channels are to be linned, encroachments in the WSA are to be evicted and demarcated, Social Bore wells are to be errected, All the mordern agricultural machineries & equipments are to be provided, Ground water recharge ponds (agriculture ponds) and storage go downs are to be provided and Vetinary hospitals are to be provided	Instead of Complete desilting only strengthening the tank bund to the standards proposed. Lining the field channel has not proposed. Except the above all other works suggested by farmers are included and finalised.
10	08.11.2008	Pondavakkam, Peravallur, Perunjeri, Vairavan kuppam, Bandikavanur.	Scrub jungles are to be cleared, tank to be Desilted and bund to be strengthened, Damaged sluices and weirs are to be repaired / reconstructed, supply and surplus channels are to be desilted, Shutters are to be provided for the inlets Field channels are to be linned, encroachments in the WSA are to be evicted and demarcated, Social Bore wells are to be errected, All the mordern agricultural machineries & equipments are to be provided, Ground water recharge ponds (agriculture ponds) are to be provided and Vetinary hospitals are to be provided	Instead of Complete desilting only strengthening the tank bund to the standards proposed. Lining the field channel has not proposed. Except the above all other works suggested by farmers are included and finalised.

11	12.11.2008	Akkarapakkam, Thiunilai, Amirthanallur, Kadanallur, Panayancheri, Rallapady, Maduravasal.	Scrub jungles are to be cleared, tank to be Desilted and bund to be strengthened, Damaged sluices and weirs are to be repaired / reconstructed, supply and surplus channels are to be desilted, Shutters are to be provided for the inlets Field channels are to be linned, encroachments in the WSA are to be evicted and demarcated, Panayanchery inlet and Akkarapakkam weir to be reconstructed, Social Bore wells are to be errected, All the mordern agricultural machineries & equipments are to be provided, Ground water recharge ponds (agriculture ponds) are to be provided	Instead of Complete desilting only strengthening the tank bund to the standards proposed. Lining the field channel has not proposed. Except the above all other works suggested by farmers are included and finalised.
12	13.11.2008	Nelvoy, Mangalam, serppedu, Paleswaram, Karadiputhur, Mukkarampakkam, Karani, Puduvoyal.	Scrub jungles are to be cleared, tank to be Desilted and bund to be strengthened, Damaged sluices and weirs are to be repaired / reconstructed, supply and surplus channels are to be desilted, Shutters are to be provided for the inlets Field channels are to be linned, encroachments in the WSA are to be evicted and demarcated, Social Bore wells are to be errected, All the mordern agricultural machineries & equipments are to be provided, Ground water recharge ponds (agriculture ponds) are to be provided and Vetinary hospitals are to be provided	Instead of Complete desilting only strengthening the tank bund to the standards proposed. Lining the field channel has not proposed. Except the above all other works suggested by farmers are included and finalised.

13	06.11.2008	Peruvoyal, Keelmudalambedu, Melmudalambedu, A. N. Kuppam, Palavakkam, Erukkuvoy.	Scrub jungles are to be cleared, tank to be Desilted and bund to be strengthened, Damaged sluices and weirs are to be repaired / reconstructed, supply and surplus channels are to be desilted, Shutters are to be provided for the inlets Field channels are to be linned, encroachments in the WSA are to be evicted and demarcated, Social Bore wells are to be errected, All the mordern agricultural machineries & equipments are to be provided, Ground water recharge ponds (agriculture ponds) are to be provided and Vetinary hospitals are to be provided	Instead of Complete desilting only strengthening the tank bund to the standards proposed. Lining the field channel has not proposed. Except the above all other works suggested by farmers are included and finalised.
14	07.11.2008	Panbakkam, Gummudipoondi, Enathimelpakkam.	Scrub jungles are to be cleared, tank to be Desilted and bund to be strengthened, Damaged sluices and weirs are to be repaired / reconstructed, supply and surplus channels are to be desilted, Shutters are to be provided for the inlets Field channels are to be linned, encroachments in the WSA are to be evicted and demarcated, Social Bore wells are to be errected, All the mordern agricultural machineries & equipments are to be provided, Ground water recharge ponds (agriculture ponds) are to be provided and Vetinary hospitals are to be provided	Instead of Complete desilting only strengthening the tank bund to the standards proposed. Lining the field channel has not proposed. Except the above all other works suggested by farmers are included and finalised.

15	08.11.2008	Ayyanallur, Kuruviagaram, Rettambedu, Vadzhuthigaimedu.	Scrub jungles are to be cleared, tank to be Desilted and bund to be strengthened, Damaged sluices and weirs are to be repaired / reconstructed, supply and surplus channels are to be desilted, Shutters are to be provided for the inlets Field channels are to be linned, encroachments in the WSA are to be evicted and demarcated, Social Bore wells are to be errected, All the mordern agricultural machineries & equipments are to be provided, Ground water recharge ponds (agriculture ponds) are to be provided and Vetinary hospitals are to be provided	Instead of Complete desilting only strengthening the tank bund to the standards proposed. Lining the field channel has not proposed. Except the above all other works suggested by farmers are included and finalised.
16	11.11.2008	Athupakkam, Melakalani, Sennavaram, Natham, Thervali.	Scrub jungles are to be cleared, tank to be Desilted and bund to be strengthened, Damaged sluices and weirs are to be repaired / reconstructed, supply and surplus channels are to be desilted, Shutters are to be provided for the inlets Field channels are to be linned, encroachments in the WSA are to be evicted and demarcated, Social Bore wells are to be errected, All the mordern agricultural machineries & equipments are to be provided, Ground water recharge ponds (agriculture ponds) are to be provided and Vetinary hospitals are to be provided	Instead of Complete desilting only strengthening the tank bund to the standards proposed. Lining the field channel has not proposed. Except the above all other works suggested by farmers are included and finalised.

17	12.11.2008	Paranambedu, Kilikadi, sompattu, Kollanur, Kanagambakkam, Kollur.	Scrub jungles are to be cleared, tank to be Desilted and bund to be strengthened, Damaged sluices and weirs are to be repaired / reconstructed, supply and surplus channels are to be desilted, Shutters are to be provided for the inlets Field channels are to be linned, encroachments in the WSA are to be evicted and demarcated, Social Bore wells are to be errected, All the mordern agricultural machineries & equipments are to be provided, Ground water recharge ponds (agriculture ponds) are to be provided and Vetinary hospitals are to be provided	Instead of Complete desilting only strengthening the tank bund to the standards proposed. Lining the field channel has not proposed. Except the above all other works suggested by farmers are included and finalised.
18	04.11.2008	Kummanglam, Thadaperumpakkam, Aladu, Kumara sirlapakkam.	Scrub jungles are to be cleared, tank to be Desilted and bund to be strengthened, Damaged sluices and weirs are to be repaired / reconstructed, supply and surplus channels are to be desilted, Retaining wall to be extended, Shutters are to be provided for the outlets Field channels are to be linned, encroachments in the WSA are to be evicted and demarcated, Social Bore wells are to be errected, All the mordern agricultural machineries & equipments are to be provided, Ground water recharge ponds (agriculture ponds) are to be provided and Vetinary hospitals are to be provided	Instead of Complete desilting only strengthening the tank bund to the standards proposed. Lining the field channel has not proposed. Except the above all other works suggested by farmers are included and finalised.

19	05.11.2008	Eliambedu, Kattavur, Arasur, Apaalavaram, Andavoyal, Sitrasur.	Scrub jungles are to be cleared, tank to be Desilted and bund to be strengthened, Damaged sluices and weirs are to be repaired / reconstructed, supply and surplus channels are to be desilted, Retaining wall to be extended, Shutters are to be provided for the inlets Field channels are to be linned, encroachments in the WSA are to be evicted and demarcated, Social Bore wells are to be errected, All the mordern agricultural machineries & equipments are to be provided, Ground water recharge ponds (agriculture ponds) and storage go downs are to be provided and Vetinary hospitals are to be provided	Instead of Complete desilting only strengthening the tank bund to the standards proposed. Lining the field channel has not proposed. Except the above all other works suggested by farmers are included and finalised.
20	06.11.2008	Medur, Vidathandalam, Vembedu, Avur, Ilupakkam, Panapakkam, Kumarajeri, Periyakarambur.	Scrub jungles are to be cleared, tank to be Desilted and bund to be strengthened, Damaged sluices, weirs and inlets are to be repaired / reconstructed, supply and surplus channels are to be desilted, Retaining wall to be extended, Shutters are to be provided for the outlets Field channels are to be linned, encroachments in the WSA are to be evicted and demarcated, Social Bore wells are to be errected, All the mordern agricultural machineries & equipments are to be provided, Ground water recharge ponds (agriculture ponds) and storage go downs are to be provided and Vetinary hospitals are to be provided, Agri. officer required to explain about the subsidaries, schemes and fertilisers.	Instead of Complete desilting only strengthening the tank bund to the standards proposed. Lining the field channel has not proposed. Except the above all other works suggested by farmers are included and finalised.

21	07.11.2008	Erisivan, Lakshmipuram, Perumbedu, Kolur, Uppunelvoyal.	Scrub jungles are to be cleared, tank to be Desilted and bund to be strengthened, Damaged sluices and weirs are to be repaired / reconstructed, supply and surplus channels are to be desilted, Shutters are to be provided for the inlets Field channels are to be linned, encroachments in the WSA are to be evicted and demarcated, Social Bore wells are to be errected, All the mordern agricultural machineries & equipments are to be provided, Ground water recharge ponds (agriculture ponds) are to be provided and Vetinary hospitals are to be provided	Instead of Complete desilting only strengthening the tank bund to the standards proposed. Lining the field channel has not proposed. Except the above all other works suggested by farmers are included and finalised.
22	10.11.2008	Guduvanjeri, Sirlapakkam, Thiruppalaivanam, Onbakkam, Kanchivoyal, Pakkam, Avurivakkam, Puvami, Periyaveppathur.	Scrub jungles are to be cleared, tank to be Desilted and bund to be strengthened, Damaged sluices and weirs are to be repaired / reconstructed, supply and surplus channels are to be desilted, Shutters are to be provided for the inlets Field channels are to be linned, encroachments in the WSA are to be evicted and demarcated, Social Bore wells are to be errected, All the mordern agricultural machineries & equipments are to be provided, Ground water recharge ponds (agriculture ponds) are to be provided and Vetinary hospitals are to be provided and check dams are to be provided across the surplus the courses.	Instead of Complete desilting only strengthening the tank bund to the standards proposed. Lining the field channel has not proposed. Except the above all other works suggested by farmers are included and finalised.

23	11.11.2008	Kudinelvoyal, Seliambedu, Pallipalayam,. Keerapakkam, Kanganimedu, Seganyam, Umippedu, Annamaluaicheri.	Scrub jungles are to be cleared, tank to be Desilted and bund to be strengthened, Damaged sluices and weirs are to be repaired / reconstructed, supply and surplus channels are to be desilted, Shutters are to be provided for the inlets Field channels are to be linned, encroachments in the WSA are to be evicted and demarcated, Social Bore wells are to be errected, All the mordern agricultural machineries & equipments are to be provided, Ground water recharge ponds (agriculture ponds) are to be provided and Vetinary hospitals are to be provided	Instead of Complete desilting only strengthening the tank bund to the standards proposed. Lining the field channel has not proposed. Except the above all other works suggested by farmers are included and finalised.
24	04.11.2008	Minjur, Merattur, Vellambakkam, Thotakadu, Neidavoyal, Kalpakkam.	Scrub jungles are to be cleared, tank to be Desilted and bund to be strengthened, Damaged sluices and weirs are to be repaired / reconstructed, supply and surplus channels are to be desilted, Shutters are to be provided for the inlets Field channels are to be linned, encroachments in the WSA are to be evicted and demarcated, Social Bore wells are to be errected, All the mordern agricultural machineries & equipments are to be provided, Ground water recharge ponds (agriculture ponds) are to be provided and Vetinary hospitals are to be provided	Instead of Complete desilting only strengthening the tank bund to the standards proposed. Lining the field channel has not proposed. Except the above all other works suggested by farmers are included and finalised.

25	05.11.2008	Sirupalaverkadu, Kadapakkam, Pralyambakkam, Thagaperunbulam.	Scrub jungles are to be cleared, tank to be Desilted and bund to be strengthened, Damaged sluices and weirs are to be repaired / reconstructed, supply and surplus channels are to be desilted, Shutters are to be provided for the inlets Field channels are to be linned, encroachments in the WSA are to be evicted and demarcated, Social Bore wells are to be errected, All the mordern agricultural machineries & equipments are to be provided, Ground water recharge ponds (agriculture ponds) are to be provided and Vetinary hospitals are to be provided	Instead of Complete desilting only strengthening the tank bund to the standards proposed. Lining the field channel has not proposed. Except the above all other works suggested by farmers are included and finalised.
26	06.11.2008	Vanjivakkam, Thathamanji, Kattur, Voyalur, Thiuvellavoyal, Velur,	Scrub jungles are to be cleared, tank to be Desilted and bund to be strengthened, Damaged sluices and weirs are to be repaired / reconstructed, supply and surplus channels are to be desilted, Shutters are to be provided for the inlets Field channels are to be linned, encroachments in the WSA are to be evicted and demarcated, Social Bore wells are to be errected, All the mordern agricultural machineries & equipments are to be provided, Ground water recharge ponds (agriculture ponds) are to be provided and Vetinary hospitals are to be provided	Instead of Complete desilting only strengthening the tank bund to the standards proposed. Lining the field channel has not proposed. Except the above all other works suggested by farmers are included and finalised.

27	07.11.2008	Elavambedu, Vannipakkam, Anuppampattu, Athipattu.	Scrub jungles are to be cleared, tank to be Desilted and bund to be strengthened, Damaged sluices and weirs are to be repaired / reconstructed, supply and surplus channels are to be desilted, Shutters are to be provided for the inlets Field channels are to be linned, encroachments in the WSA are to be evicted and demarcated, Social Bore wells are to be errected, All the mordern agricultural machineries & equipments are to be provided, Ground water recharge ponds (agriculture ponds) are to be provided and Vetinary hospitals are to be provided	Instead of Complete desilting only strengthening the tank bund to the standards proposed. Lining the field channel has not proposed. Except the above all other works suggested by farmers are included and finalised.
28	12.11.2008	Athreyamagalam, Devadanam, Nalur.	Scrub jungles are to be cleared, tank to be Desilted and bund to be strengthened, Damaged sluices and weirs are to be repaired / reconstructed, supply and surplus channels are to be desilted, Shutters are to be provided for the inlets Field channels are to be linned, encroachments in the WSA are to be evicted and demarcated, Social Bore wells are to be errected, All the mordern agricultural machineries & equipments are to be provided, Ground water recharge ponds (agriculture ponds) are to be provided and Vetinary hospitals are to be provided	Instead of Complete desilting only strengthening the tank bund to the standards proposed. Lining the field channel has not proposed. Except the above all other works suggested by farmers are included and finalised.

## Statement with details of date of walk through survey, location, farmers request, technical solution, proposed in the plan

## **Enclosed in Annexure(In separate Excel File)**

#### **Annexure**

### Statement with details of date of walk through survey, location, farmers request, technical solution, proposed in the plan

SI. No	Walk Thr	ough Survey Location	Farmers request	Tachnical Solution	Proposed in the plan
1	2	3	4	5	6
	29.10.2008	Gunipalayam, Ammabakkam, Sithanjeri,	Scrub jungles are to be cleared, tank to be Desilted and bund to be strengthened, Damaged sluices and weirs are to be repaired / reconstructed, supply and surplus channels are to be desilted, Shutters are to be provided for the inlets Field channels are to be linned, encroachments in the WSA are to be evicted and demarcated, Social Bore wells are to be errected, All the mordern agricultural machineries & equipments are to be provided, Ground water recharge ponds (agriculture ponds) are to be provided	WRO: Sterengthening Tank bund, desilting supply channel ,Repair or reconstruction of sluice & weir, inlet & Culverts and Demarcation for all tanks  Agri Engg: 1.) Providing required modern agricultural machineries and equiptment for mechanised farming. 2.) Provision of farm ponds with fish culture for in come generation activities. 3.) Awareness creation through training and exposure visit for adoption of improved water saving irrigation methord using micro irrigation so as to increase the productivity and to gain more income.	WRO: Sterengthening Tank bund,desilting supply channel ,Repair or reconstruction of sluice & weir,inlet & Culverts and Demarcation for all tanks  Agri Engg: Providing morden agricultural mechineries, drip and sprinkler irrigation and training components.
				TNAU: SRI in Paddy,Pulses after Rice in the residual soil moisture,Creation of awareness about Improved Production Technology through Training,Precision Farming in Sugarcane, Banana &Vegetables	TNAU: SRI in Paddy,Pulses after Rice in the residual soil moisture,Creation of awareness about Improved Production Technology through Training,Precision Farming in Sugarcane, Banana &Vegetables

				Horticulture: Area expansion under horticultural crops such as Vegetables, Fruits, and Flowers .  Agri Mktg: One training programme proposed for WUA @ Rs. 0.50 lakhs  Agricuture:	Horticulture: Area expansion under horticultural crops such as Vegetables, Fruits, and Flowers .  Agri Mktg: One training programme proposed for WUA @ Rs. 0.50 lakhs  Agricuture:
				Fisheries:NIL	Fisheries: NIL
				AH: Veterinary dispensary, animal	AH: Fodder plots in ayacut areas only,
				insurance, grazing lands into fodder plots.	azola demo,infertility camps, supply of minerl mixture, awareness to farmers.
2	30.10.2008	Mambakkam, Mamandur kottivakkam, Athilivakkam, Kalavai.	Scrub jungles are to be cleared, tank to be Desilted and bund to be strengthened, Damaged sluices and weirs are to be repaired / reconstructed, supply and surplus channels are to be desilted, Shutters are to be provided for	WRO: Sterengthening Tank bund, desilting supply channel ,Repair or reconstruction of sluice & weir, inlet &Culverts and Demarcation for all tanks	WRO: Sterengthening Tank bund,desilting supply channel ,Repair or reconstruction of sluice & weir,inlet & Culverts and Demarcation for all tanks
		raiavai	the inlets Field channels are to be linned, encroachments in the WSA are to be evicted and demarcated, Social Bore wells are to be errected, All the mordern agricultural machineries & equipments are to be provided, Ground water recharge ponds (agriculture ponds) are to be provided and Vetinary hospitals are to be provided	Agri Engg: 1.) Providing required modern agricultural machineries and equiptment for mechanised farming.  2.) Provision of farm ponds with fish culture for in come generation activities.  3.) Awareness creation through training and exposure visit for adoption of improved water saving irrigation methord using micro irrigation so as to increase the productivity and to gain more income.	Agri Engg: Providing morden agricultural mechineries, drip and sprinkler irrigation and training components.
				TNAU: SRI in Paddy, Pulses after Rice in the residual soil moisture, Creation of awareness about Improved Production Technology through Training, Precision Farming in Sugarcane, Banana & Vegetables	TNAU: SRI in Paddy,Pulses after Rice in the residual soil moisture,Creation of awareness about Improved Production Technology through Training,Precision Farming in Sugarcane, Banana &Vegetables

				Horticulture: Area expansion under horticultural crops such as Vegetables, Fruits, and Flowers .  Agri Mktg: One storage godown to be constructed @ Rs.4.00 lakhs  Agricuture:	constructed @ Rs.4.00 lakhs  Agricuture:
				Fisheries:Farm ponds.	Fisheries:Farm ponds.
				<b>AH:</b> Veterinary dispensary, animal insurance, grazing lands into fodder plots.	AH: Fodder plots in ayacut areas only, azola demo,infertility camps, supply of minerl mixture, awareness to farmers.
3	31.10.2008	Katchoor,Peru njeri, Pondavakkam, Pennalurpettai, Srinivasapura	Scrub jungles are to be cleared, tank to be Desilted and bund to be strengthened, Damaged sluices and weirs are to be repaired / reconstructed, supply and surplus channels are to be desilted, Shutters are to be provided for	WRO: Sterengthening Tank bund, desilting supply channel ,Repair or reconstruction of sluice & weir, inlet &Culverts and Demarcation for all tanks	WRO: Sterengthening Tank bund, desilting supply channel ,Repair or reconstruction of sluice & weir, inlet & Culverts and Demarcation for all tanks
		m.	the inlets Field channels are to be linned, encroachments in the WSA are to be evicted and demarcated, Social Bore wells are to be errected, All the mordern agricultural machineries & equipments are to be provided, Ground water recharge ponds (agriculture ponds) are to be provided and Vetinary hospitals are to be provided	Agri Engg: 1.) Providing required modern agricultural machineries and equiptment for mechanised farming.  2.) Provision of farm ponds with fish culture for in come generation activities.  3.) Awareness creation through training and exposure visit for adoption of improved water saving irrigation methord using micro irrigation so as to increase the productivity and to gain more income.	mechineries, drip and sprinkler irrigation
				TNAU: SRI in Paddy, Pulses after Rice in the residual soil moisture, Creation of awareness about Improved Production Technology through Training, Precision Farming in Sugarcane, Banana & Vegetables	TNAU: SRI in Paddy,Pulses after Rice in the residual soil moisture,Creation of awareness about Improved Production Technology through Training,Precision Farming in Sugarcane, Banana &Vegetables

				<b>Horticulture: A</b> rea expansion under horticultural crops such as Vegetables, Fruits, and Flowers .	<b>Horticulture: A</b> rea expansion under horticultural crops such as Vegetables, Fruits, and Flowers .
				Agri Mktg: NIL	Agri Mktg: NIL
				Agricuture:	Agricuture:
				Fisheries: Fish seed rearing in cages	Fisheries: Fish seed rearing in cages
				AH: Live stock loans	AH: Health camp infertility camps
4	01.11.2008	Puducheri, Avicheri, Peritivakkam, Velagapuram.	Scrub jungles are to be cleared, tank to be Desilted and bund to be strengthened, Damaged sluices and weirs are to be repaired / reconstructed, supply and surplus channels are to be desilted, Shutters are to be provided for	WRO: Sterengthening Tank bund, desilting supply channel ,Repair or reconstruction of sluice & weir, inlet &Culverts and Demarcation for all tanks  Agri Engg: 1.) Providing required	WRO: Sterengthening Tank bund,desilting supply channel ,Repair or reconstruction of sluice & weir,inlet & Culverts and Demarcation for all tanks  Agri Engg: Providing morden agricultural
			the inlets Field channels are to be linned, encroachments in the WSA are to be evicted and demarcated, Social Bore wells are to be errected, All the mordern agricultural machineries & equipments are to be provided, Ground water recharge ponds (agriculture ponds) are to be provided and Vetinary hospitals are to be provided	modern agricultural machineries and equiptment for mechanised farming.  2.)Provision of farm ponds with fish culture for in come generation activities.  3.) Awareness creation through training and exposure visit for adoption of improved water saving irrigation methord using micro irrigation so as to increase the productivity and to gain more income.	mechineries, drip and sprinkler irrigation and training components.
				TNAU: SRI in Paddy,Pulses after Rice in the residual soil moisture,Creation of awareness about Improved Production Technology through Training,Precision Farming in Sugarcane, Banana &Vegetables	TNAU: SRI in Paddy,Pulses after Rice in the residual soil moisture,Creation of awareness about Improved Production Technology through Training,Precision Farming in Sugarcane, Banana &Vegetables
				<b>Horticulture: A</b> rea expansion under horticultural crops such as Vegetables, Fruits, and Flowers .	<b>Horticulture: A</b> rea expansion under horticultural crops such as Vegetables, Fruits, and Flowers .

				Agri Mktg: One exposure visit proposed @ Rs. 1.00 lakh  Agricuture:  Fisheries: Farm ponds, Aquaculture in irrigation tank.  AH: Conversion of grazing lands into fodder plots.	Agri Mktg: One exposure visit proposed @ Rs. 1.00 lakh  Agricuture:  Fisheries: Farm ponds, Aquaculture in irrigation tank.  AH: Fedder plots in ayacut areas only. Azola demo plots
5	04.11.2008	Manjankaranai, Annathana kakavakkam, Kannigaipair, Alapakkam, 82. Panapakkam, Velapakkam,	Scrub jungles are to be cleared, tank to be Desilted and bund to be strengthened, Damaged sluices and weirs are to be repaired / reconstructed, supply and surplus channels are to be desilted, Shutters are to be provided for the inlets Field channels are to be linned, encroachments in the WSA are to be evicted and demarcated, Social Bore wells are to be errected, All the mordern agricultural machineries & equipments are to be provided, Ground water recharge ponds (agriculture ponds) are to be provided	WRO: Sterengthening Tank bund, desilting supply channel ,Repair or reconstruction of sluice & weir, inlet &Culverts and Demarcation for all tanks  Agri Engg: 1.) Providing required modern agricultural machineries and equiptment for mechanised farming.  2.) Provision of farm ponds with fish culture for in come generation activities.  3.) Awareness creation through training and exposure visit for adoption of improved water saving irrigation methord using micro irrigation so as to increase the productivity and to gain more income.	WRO: Sterengthening Tank bund, desilting supply channel ,Repair or reconstruction of sluice & weir, inlet & Culverts and Demarcation for all tanks  Agri Engg: Providing morden agricultural mechineries, drip and sprinkler irrigation and training components.
				TNAU: SRI in Paddy,Pulses after Rice in the residual soil moisture,Creation of awareness about Improved Production Technology through Training,Precision Farming in Sugarcane, Banana &Vegetables  Horticulture: Area expansion under	TNAU: SRI in Paddy,Pulses after Rice in the residual soil moisture,Creation of awareness about Improved Production Technology through Training,Precision Farming in Sugarcane, Banana &Vegetables  Horticulture: Area expansion under
				horticultural crops such as Vegetables, Fruits, and Flowers .  Agri Mktg: NIL	horticultural crops such as Vegetables, Fruits, and Flowers .  Agri Mktg: NIL

				Agricuture:	Agricuture:
				Fisheries:	Fisheries: Seed rearing in cages.
				<b>AH:</b> Veterniary dispensary, Animal insurance	AH: Fodder plots in ayacut areas only, azola demo,infertility camps, supply of minerl mixture, awareness to farmers.
6 05.11.2008	05.11.2008	Maladur, Kalpattu, Enambakkam, Vengal, Vadamadurai, Erumainaickan kuppam, Kakavakkam.	Kalpattu, Enambakkam, Vengal, Vengal, Vadamadurai, Erumainaickan kuppam, Kakavakkam.  Calcal	WRO: Sterengthening Tank bund, desilting supply channel ,Repair or reconstruction of sluice & weir, inlet &Culverts and Demarcation for all tanks	WRO: Sterengthening Tank bund, desilting supply channel ,Repair or reconstruction of sluice & weir, inlet & Culverts and Demarcation for all tanks
				Agri Engg: 1.) Providing required modern agricultural machineries and equiptment for mechanised farming. 2.)Provision of farm ponds with fish culture for in come generation activities. 3.) Awareness creation through training and exposure visit for adoption of improved water saving irrigation methord using micro irrigation so as to increase the productivity and to gain more income.	Agri Engg: Providing morden agricultural mechineries, drip and sprinkler irrigation and training components.
				TNAU: SRI in Paddy, Pulses after Rice in the residual soil moisture, Creation of awareness about Improved Production Technology through Training, Precision Farming in Sugarcane, Banana & Vegetables	TNAU: SRI in Paddy,Pulses after Rice in the residual soil moisture,Creation of awareness about Improved Production Technology through Training,Precision Farming in Sugarcane, Banana &Vegetables
				Horticulture: Area expansion under horticultural crops such as Vegetables, Fruits, and Flowers.	Horticulture: Area expansion under horticultural crops such as Vegetables, Fruits, and Flowers .
				Agri Mktg: NIL	Agri Mktg: NIL
				Agricuture:	Agricuture:
				Fisheries: Seed rearing in cages.	Fisheries: Seed rearing in cages.

				AH: Veterniary dispensary, Animal insurance	AH: Fodder plots in ayacut areas only, azola demo,infertility camps, supply of minerl mixture, awareness to farmers.
7	06.11.2008	43. Panapakkam, Sennankaranai , Latchivakkam,	Scrub jungles are to be cleared, tank to be Desilted and bund to be strengthened, Damaged sluices and weirs are to be repaired / reconstructed, supply and surplus channels are to be desilted, Shutters are to be provided for	WRO: Sterengthening Tank bund,desilting supply channel ,Repair or reconstruction of sluice & weir,inlet &Culverts and Demarcation for all tanks	WRO: Sterengthening Tank bund, desilting supply channel ,Repair or reconstruction of sluice & weir,inlet & Culverts and Demarcation for all tanks
		Perandur, Palavakkam, Uthukkottai.  The inlets Field channels are to be linned, encroachments in the WSA are to be evicted and demarcated, Social Bore wells are to be errected, All the mordern agricultural machineries & equipments are to be provided, Ground water recharge ponds (agriculture ponds) are to be provided and Vetinary hospitals are to be provided	Agri Engg: 1.) Providing required modern agricultural machineries and equiptment for mechanised farming.  2.) Provision of farm ponds with fish culture for in come generation activities.  3.) Awareness creation through training and exposure visit for adoption of improved water saving irrigation methord using micro irrigation so as to increase the productivity and to gain more income.	Agri Engg: Providing morden agricultural mechineries, drip and sprinkler irrigation and training components.	
				TNAU: SRI in Paddy,Pulses after Rice in the residual soil moisture,Creation of awareness about Improved Production Technology through Training,Precision Farming in Sugarcane, Banana &Vegetables	TNAU: SRI in Paddy,Pulses after Rice in the residual soil moisture,Creation of awareness about Improved Production Technology through Training,Precision Farming in Sugarcane, Banana &Vegetables
				<b>Horticulture:</b> Area expansion under horticultural crops such as Vegetables, Fruits, and Flowers .	Horticulture: Area expansion under horticultural crops such as Vegetables, Fruits, and Flowers .
				Agri Mktg: NIL	Agri Mktg: NIL
				Agricuture:	Agricuture:
				<b>Fisheries:</b> Farm ponds. Aquaculture in irrigation tank.	<b>Fisheries:</b> Farm ponds. Aquaculture in irrigation tank.

				AH: Live stock loans insurance	AH: Fodder plots in ayacut areas only, azola demo,infertility camps, supply of minerl mixture, awareness to farmers.
8	07.11.2008	Athupakkam, Ariyapakkam, Soolaimeni, Sengarai, sengiagaram.	Scrub jungles are to be cleared, tank to be Desilted and bund to be strengthened, Damaged sluices and weirs are to be repaired / reconstructed, supply and surplus channels are to be desilted. Shutters are to be provided for	WRO: Sterengthening Tank bund,desilting supply channel ,Repair or reconstruction of sluice & weir,inlet &Culverts and Demarcation for all tanks	WRO: Sterengthening Tank bund, desilting supply channel ,Repair or reconstruction of sluice & weir,inlet & Culverts and Demarcation for all tanks
		30 I giagarani.	to be desilted, Shutters are to be provided for the inlets Field channels are to be linned, encroachments in the WSA are to be evicted and demarcated, Social Bore wells are to be errected, All the mordern agricultural machineries & equipments are to be provided, Ground water recharge ponds (agriculture ponds) are to be provided and Vetinary hospitals are to be provided	Agri Engg: 1.) Providing required modern agricultural machineries and equiptment for mechanised farming.  2.) Provision of farm ponds with fish culture for in come generation activities.  3.) Awareness creation through training and exposure visit for adoption of improved water saving irrigation methord using micro irrigation so as to increase the productivity and to gain more income.	Agri Engg: Providing morden agricultural mechineries, drip and sprinkler irrigation and training components.
				TNAU: SRI in Paddy,Pulses after Rice in the residual soil moisture,Creation of awareness about Improved Production Technology through Training,Precision Farming in Sugarcane, Banana &Vegetables	TNAU: SRI in Paddy,Pulses after Rice in the residual soil moisture,Creation of awareness about Improved Production Technology through Training,Precision Farming in Sugarcane, Banana &Vegetables
				Horticulture: Area expansion under horticultural crops such as Vegetables, Fruits, and Flowers.	Horticulture: Area expansion under horticultural crops such as Vegetables, Fruits, and Flowers.
				Agri Mktg: Commodity group training one @ Rs.0.50 lakhs, Cluster level training @ Rs. 1.00 lakh	Agri Mktg: Commodity group training one @ Rs.0.50 lakhs, Cluster level training @ Rs. 1.00 lakh
				Agricuture:	Agricuture:
				<b>Fisheries:</b> Aquaculture in irrigation tank.	<b>Fisheries:</b> Aquaculture in irrigation tank.

				<b>AH:</b> Veterinary dispensary, animal insurance, grazing lands into fodder plots.	AH: Fodder plots in ayacut areas only, azola demo,infertility camps, supply of minerl mixture, awareness to farmers.
9	07.11.2008	Chinnambedu, Arani, Kilmeni, Vadakkunallur, Durainallur.	Scrub jungles are to be cleared, tank to be Desilted and bund to be strengthened, Damaged sluices and weirs are to be repaired / reconstructed, supply and surplus channels are to be desilted, Shutters are to be provided for the inlets, Field channels are to be linned, encroachments in the WSA are to be evicted and demarcated, Social Bore wells are to be errected, All the mordern agricultural machineries & equipments are to be provided, Ground water recharge ponds (agriculture ponds) and storage go downs are to be provided and Vetinary hospitals are to be provided	WRO: Sterengthening Tank bund, desilting supply channel ,Repair or reconstruction of sluice & weir, inlet & Culverts and Demarcation for all tanks  Agri Engg: 1.) Providing required modern agricultural machineries and equiptment for mechanised farming.  2.) Provision of farm ponds with fish culture for in come generation activities.  3.) Awareness creation through training and exposure visit for adoption of	WRO: Sterengthening Tank bund, desilting supply channel ,Repair or reconstruction of sluice & weir,inlet & Culverts and Demarcation for all tanks  Agri Engg: Providing morden agricultural mechineries, drip and sprinkler irrigation and training components.
				improved water saving irrigation methord using micro irrigation so as to increase the productivity and to gain more income.	
				TNAU: SRI in Paddy,Pulses after Rice in the residual soil moisture,Creation of awareness about Improved Production Technology through Training,Precision Farming in Sugarcane, Banana &Vegetables	TNAU: SRI in Paddy,Pulses after Rice in the residual soil moisture,Creation of awareness about Improved Production Technology through Training,Precision Farming in Sugarcane, Banana &Vegetables
				Horticulture: Area expansion under horticultural crops such as Vegetables, Fruits, and Flowers.	Horticulture: Area expansion under horticultural crops such as Vegetables, Fruits, and Flowers .
				Agri Mktg: NIL	Agri Mktg: NIL
				Agricuture:	Agricuture:
				Fisheries: NIL	Fisheries: NIL

				<b>AH:</b> Veterinary dispensary, animal insurance, grazing lands into fodder plots.	AH: Fodder plots in ayacut areas only, azola demo,infertility camps, supply of minerl mixture, awareness to farmers.
10	08.11.2008	Pondavakkam, Peravallur, Perunjeri, Vairavan kuppam,	Scrub jungles are to be cleared, tank to be Desilted and bund to be strengthened, Damaged sluices and weirs are to be repaired / reconstructed, supply and surplus channels are to be desilted. Shutters are to be provided for	WRO: Sterengthening Tank bund,desilting supply channel ,Repair or reconstruction of sluice & weir,inlet &Culverts and Demarcation for all tanks	WRO: Sterengthening Tank bund, desilting supply channel ,Repair or reconstruction of sluice & weir,inlet & Culverts and Demarcation for all tanks
		Bandikavanur.		Agri Engg: 1.) Providing required modern agricultural machineries and equiptment for mechanised farming.  2.) Provision of farm ponds with fish culture for in come generation activities.  3.) Awareness creation through training and exposure visit for adoption of improved water saving irrigation methord using micro irrigation so as to increase the productivity and to gain more income.	Agri Engg: Providing morden agricultural mechineries, drip and sprinkler irrigation and training components.
				TNAU: SRI in Paddy, Pulses after Rice in the residual soil moisture, Creation of awareness about Improved Production Technology through Training, Precision Farming in Sugarcane, Banana & Vegetables	TNAU: SRI in Paddy,Pulses after Rice in the residual soil moisture,Creation of awareness about Improved Production Technology through Training,Precision Farming in Sugarcane, Banana &Vegetables
				<b>Horticulture:</b> Area expansion under horticultural crops such as Vegetables, Fruits, and Flowers.	Horticulture: Area expansion under horticultural crops such as Vegetables, Fruits, and Flowers .
				Agri Mktg: One exposure visit proposed @ Rs. 1.00 lakh	Agri Mktg: One exposure visit proposed @ Rs. 1.00 lakh
				Agricuture:  Fisheries: Aquaculture in irrigation tank. Farm ponds.	Agricuture:  Fisheries: Aquaculture in irrigation tank. Farm ponds.

				<b>AH:</b> Veterinary dispensary, animal insurance, grazing lands into fodder plots.	AH: Fodder plots in ayacut areas only, azola demo,infertility camps, supply of minerl mixture, awareness to farmers.
11	12.11.2008	Akkarapakkam, Thiunilai, Amirthanallur, Kadanallur, Panayancheri	Scrub jungles are to be cleared, tank to be Desilted and bund to be strengthened, Damaged sluices and weirs are to be repaired / reconstructed, supply and surplus channels are	WRO: Sterengthening Tank bund,desilting supply channel ,Repair or reconstruction of sluice & weir,inlet &Culverts and Demarcation for all tanks	WRO: Sterengthening Tank bund, desilting supply channel ,Repair or reconstruction of sluice & weir,inlet & Culverts and Demarcation for all tanks
		Panayancheri, Rallapady, Maduravasal.  to be desilted, Shutters are to be provided for the inlets Field channels are to be linned, encroachments in the WSA are to be evicted and demarcated, Panayanchery inlet and Akkarapakkam weir to be reconstructed, Social Bore wells are to be errected, All the mordern agricultural machineries & equipments are to be provided, Ground water recharge ponds (agriculture ponds) are to be provided	Agri Engg: 1.) Providing required modern agricultural machineries and equiptment for mechanised farming.  2.) Provision of farm ponds with fish culture for in come generation activities.  3.) Awareness creation through training and exposure visit for adoption of improved water saving irrigation methord using micro irrigation so as to increase the productivity and to gain more income.	Agri Engg: Providing morden agricultural mechineries, drip and sprinkler irrigation and training components.	
				TNAU: SRI in Paddy,Pulses after Rice in the residual soil moisture,Creation of awareness about Improved Production Technology through Training,Precision Farming in Sugarcane, Banana &Vegetables	TNAU: SRI in Paddy,Pulses after Rice in the residual soil moisture,Creation of awareness about Improved Production Technology through Training,Precision Farming in Sugarcane, Banana &Vegetables
				Horticulture: Area expansion under horticultural crops such as Vegetables, Fruits, and Flowers.	Horticulture: Area expansion under horticultural crops such as Vegetables, Fruits, and Flowers.
				Agri Mktg: NIL	Agri Mktg: NIL
				Agricuture:	Agricuture:
				Fisheries: NIL	Fisheries: NIL

				<b>AH:</b> Veterinary dispensary, animal insurance, grazing lands into fodder plots.	AH: Fodder plots in ayacut areas only, azola demo,infertility camps, supply of minerl mixture, awareness to farmers.
12	13.11.2008	Nelvoy, Mangalam, serppedu, Paleswaram,	Scrub jungles are to be cleared, tank to be Desilted and bund to be strengthened, Damaged sluices and weirs are to be repaired / reconstructed, supply and surplus channels are	WRO: Sterengthening Tank bund,desilting supply channel ,Repair or reconstruction of sluice & weir,inlet &Culverts and Demarcation for all tanks	WRO: Sterengthening Tank bund, desilting supply channel ,Repair or reconstruction of sluice & weir,inlet & Culverts and Demarcation for all tanks
		Karadiputhur, Mukkarampakk am, Karani, Puduvoyal.	to be desilted, Shutters are to be provided for the inlets Field channels are to be linned, encroachments in the WSA are to be evicted and demarcated, Social Bore wells are to be errected, All the mordern agricultural machineries & equipments are to be provided, Ground water recharge ponds (agriculture ponds) are to be provided and Vetinary hospitals are to be provided	Agri Engg: 1.) Providing required modern agricultural machineries and equiptment for mechanised farming.  2.) Provision of farm ponds with fish culture for in come generation activities.  3.) Awareness creation through training and exposure visit for adoption of improved water saving irrigation methord using micro irrigation so as to increase the productivity and to gain more income.	Agri Engg: Providing morden agricultural mechineries, drip and sprinkler irrigation and training components.
				TNAU: SRI in Paddy, Pulses after Rice in the residual soil moisture, Creation of awareness about Improved Production Technology through Training, Precision Farming in Sugarcane, Banana & Vegetables	TNAU: SRI in Paddy,Pulses after Rice in the residual soil moisture,Creation of awareness about Improved Production Technology through Training,Precision Farming in Sugarcane, Banana &Vegetables
				Horticulture: Area expansion under horticultural crops such as Vegetables, Fruits, and Flowers.	Horticulture: Area expansion under horticultural crops such as Vegetables, Fruits, and Flowers .
				Agri Mktg: NIL	Agri Mktg: NIL
				Agricuture:	Agricuture:
				Fisheries: NIL	Fisheries: NIL
				AH: Veterinary dispensary, animal insurance, grazing lands into fodder plots.	AH: Fodder plots in ayacut areas only, azola demo,infertility camps, supply of minerl mixture, awareness to farmers.

13	06.11.2008	Peruvoyal, Keelmudalamb edu, Melmudalambe du, A. N.	Scrub jungles are to be cleared, tank to be Desilted and bund to be strengthened, Damaged sluices and weirs are to be repaired / reconstructed, supply and surplus channels are to be desilted, Shutters are to be provided for	WRO: Sterengthening Tank bund,desilting supply channel ,Repair or reconstruction of sluice & weir,inlet &Culverts and Demarcation for all tanks	WRO: Sterengthening Tank bund,desilting supply channel ,Repair or reconstruction of sluice & weir,inlet & Culverts and Demarcation for all tanks
		Kuppam, Palavakkam, Erukkuvoy.	the inlets Field channels are to be linned, encroachments in the WSA are to be evicted and demarcated, Social Bore wells are to be errected, All the mordern agricultural machineries & equipments are to be provided, Ground water recharge ponds (agriculture ponds) are to be provided and Vetinary hospitals are to be provided	Agri Engg: 1.) Providing required modern agricultural machineries and equiptment for mechanised farming.  2.) Provision of farm ponds with fish culture for in come generation activities.  3.) Awareness creation through training and exposure visit for adoption of improved water saving irrigation methord using micro irrigation so as to increase the productivity and to gain more income.	Agri Engg: Providing morden agricultural mechineries, drip and sprinkler irrigation and training components.
				TNAU: SRI in Paddy,Pulses after Rice in the residual soil moisture,Creation of awareness about Improved Production Technology through Training,Precision Farming in Sugarcane, Banana &Vegetables	TNAU: SRI in Paddy,Pulses after Rice in the residual soil moisture,Creation of awareness about Improved Production Technology through Training,Precision Farming in Sugarcane, Banana &Vegetables
				Horticulture: Area expansion under horticultural crops such as Vegetables, Fruits, and Flowers.	Horticulture: Area expansion under horticultural crops such as Vegetables, Fruits, and Flowers .
			Ţ	Agri Mktg: NIL	Agri Mktg: NIL
		1	Ţ	Agricuture:	Agricuture:
		1		<b>Fisheries:</b> Aquaculture in irrigation tank. Form Ponds 1	Fisheries: Aquaculture in irrigation tank. Form Ponds 2
				AH: Veterinary dispensary, animal insurance, grazing lands into fodder plots.	AH: Fodder plots in ayacut areas only, azola demo,infertility camps, supply of minerl mixture, awareness to farmers.

14	07.11.2008	Panbakkam, Gummudipoon di, Enathimelpakk	Scrub jungles are to be cleared, tank to be Desilted and bund to be strengthened, Damaged sluices and weirs are to be repaired / reconstructed, supply and surplus channels are	WRO: Sterengthening Tank bund, desilting supply channel ,Repair or reconstruction of sluice & weir, inlet &Culverts and Demarcation for all tanks	WRO: Sterengthening Tank bund, desilting supply channel ,Repair or reconstruction of sluice & weir, inlet & Culverts and Demarcation for all tanks
		am.  to be desilted, Shutters are to be provided for the inlets Field channels are to be linned, encroachments in the WSA are to be evicted and demarcated, Social Bore wells are to be errected, All the mordern agricultural machineries & equipments are to be provided, Ground water recharge ponds (agriculture ponds) are to be provided and Vetinary hospitals are to be provided	Agri Engg: 1.) Providing required modern agricultural machineries and equiptment for mechanised farming.  2.) Provision of farm ponds with fish culture for in come generation activities.  3.) Awareness creation through training and exposure visit for adoption of improved water saving irrigation methord using micro irrigation so as to increase the productivity and to gain more income.	Agri Engg: Providing morden agricultural mechineries, drip and sprinkler irrigation and training components.	
			<b>TNAU:</b> SRI in Paddy, Pulses after Rice in the residual soil moisture, Creation of awareness about Improved Production Technology through Training, Precision Farming in Sugarcane, Banana & Vegetables	TNAU: SRI in Paddy,Pulses after Rice in the residual soil moisture,Creation of awareness about Improved Production Technology through Training,Precision Farming in Sugarcane, Banana &Vegetables	
				Horticulture: Area expansion under horticultural crops such as Vegetables, Fruits, and Flowers.	Horticulture: Area expansion under horticultural crops such as Vegetables, Fruits, and Flowers .
				<b>Agri Mktg:</b> One cluster level training @ Rs. 1.00 lakh	Agri Mktg: One cluster level training @ Rs. 1.00 lakh
				Agricuture:	Agricuture:
				Fisheries: Aquaculture in irrigation tanks.	Fisheries: Aquaculture in irrigation tanks.
				AH: Veterinary dispensary, animal	AH: Fodder plots in ayacut areas only,
				insurance, grazing lands into fodder plots.	azola demo,infertility camps, supply of minerl mixture, awareness to farmers.

15	08.11.2008	Ayyanallur, Kuruviagaram, Rettambedu, Vadzhuthigaim	Scrub jungles are to be cleared, tank to be Desilted and bund to be strengthened, Damaged sluices and weirs are to be repaired / reconstructed, supply and surplus channels are	WRO: Sterengthening Tank bund,desilting supply channel ,Repair or reconstruction of sluice & weir,inlet &Culverts and Demarcation for all tanks	WRO: Sterengthening Tank bund, desilting supply channel ,Repair or reconstruction of sluice & weir,inlet & Culverts and Demarcation for all tanks
		edu.	encroachments in the WSA are to be evicted and demarcated, Social Bore wells are to be errected, All the mordern agricultural machineries & equipments are to be provided, Ground water recharge ponds (agriculture ponds) are to be provided and Vetinary hospitals are to be provided	Agri Engg: 1.) Providing required modern agricultural machineries and equiptment for mechanised farming.  2.) Provision of farm ponds with fish culture for in come generation activities.  3.) Awareness creation through training and exposure visit for adoption of improved water saving irrigation methord using micro irrigation so as to increase the productivity and to gain more income.	Agri Engg: Providing morden agricultural mechineries, drip and sprinkler irrigation and training components.
				TNAU: SRI in Paddy, Pulses after Rice in the residual soil moisture, Creation of awareness about Improved Production Technology through Training, Precision Farming in Sugarcane, Banana & Vegetables	TNAU: SRI in Paddy,Pulses after Rice in the residual soil moisture,Creation of awareness about Improved Production Technology through Training,Precision Farming in Sugarcane, Banana &Vegetables
				Agri Mktg: NIL	Agri Mktg: NIL
				<b>Horticulture:</b> Area expansion under horticultural crops such as Vegetables, Fruits, and Flowers.	Horticulture: Area expansion under horticultural crops such as Vegetables, Fruits, and Flowers .
				Agricuture:	Agricuture:
				Fisheries: Fish seed rearing in cages.	Fisheries: Fish seed rearing in cages.
				<b>AH:</b> Veterinary dispensary, animal insurance, grazing lands into fodder plots.	AH: Fodder plots in ayacut areas only, azola demo,infertility camps, supply of minerl mixture, awareness to farmers.

	nervali.	the inlets Field channels are to be provided for encroachments in the WSA are to be evicted and demarcated, Social Bore wells are to be errected, All the mordern agricultural machineries & equipments are to be provided, Ground water recharge ponds (agriculture ponds) are to be provided and Vetinary hospitals are to be provided	Agri Engg: 1.) Providing required modern agricultural machineries and equiptment for mechanised farming.  2.) Provision of farm ponds with fish culture for in come generation activities.  3.) Awareness creation through training and exposure visit for adoption of	Agri Engg: Providing morden agricultural mechineries, drip and sprinkler irrigation and training components.
Nath Ther	Thervali.	encroachments in the WSA are to be evicted and demarcated, Social Bore wells are to be errected, All the mordern agricultural machineries & equipments are to be provided, Ground water recharge ponds (agriculture ponds) are to be provided and Vetinary hospitals	improved water saving irrigation methord using micro irrigation so as to increase the productivity and to gain more income.	
			TNAU: SRI in Paddy,Pulses after Rice in the residual soil moisture,Creation of awareness about Improved Production Technology through Training,Precision Farming in Sugarcane, Banana &Vegetables	TNAU: SRI in Paddy,Pulses after Rice in the residual soil moisture,Creation of awareness about Improved Production Technology through Training,Precision Farming in Sugarcane, Banana &Vegetables
			Agri Mktg: Constructing one collection centre @ Rs.3.00 lakhs	Agri Mktg: Constructing one collection centre @ Rs.3.00 lakhs
			Fisheries: NIL	Fisheries: NIL
			Agricuture:	Agricuture:
			<b>Horticulture:</b> Area expansion under horticultural crops such as Vegetables, Fruits, and Flowers.	Horticulture: Area expansion under horticultural crops such as Vegetables, Fruits, and Flowers .
			<b>AH:</b> Veterinary dispensary, animal insurance, grazing lands into fodder plots.	AH: Fodder plots in ayacut areas only, azola demo,infertility camps, supply of minerl mixture, awareness to farmers.

17	12.11.2008	Paranambedu, Kilikadi, sompattu, Kollanur, Kanagambakk am, Kollur.	Scrub jungles are to be cleared, tank to be Desilted and bund to be strengthened, Damaged sluices and weirs are to be repaired / reconstructed, supply and surplus channels are to be desilted, Shutters are to be provided for the inlets Field channels are to be linned, encroachments in the WSA are to be evicted and demarcated, Social Bore wells are to be errected, All the mordern agricultural machineries & equipments are to be provided, Ground water recharge ponds (agriculture ponds) are to be provided and Vetinary hospitals are to be provided	WRO: Sterengthening Tank bund, desilting supply channel ,Repair or reconstruction of sluice & weir, inlet &Culverts and Demarcation for all tanks  Agri Engg: 1.) Providing required modern agricultural machineries and equiptment for mechanised farming.  2.) Provision of farm ponds with fish culture for in come generation activities.  3.) Awareness creation through training and exposure visit for adoption of improved water saving irrigation methord using micro irrigation so as to increase the productivity and to gain more income.  Horticulture: Area expansion under horticultural crops such as Vegetables,	WRO: Sterengthening Tank bund, desilting supply channel ,Repair or reconstruction of sluice & weir, inlet & Culverts and Demarcation for all tanks  Agri Engg: Providing morden agricultural mechineries, drip and sprinkler irrigation and training components.  Horticulture: Area expansion under horticultural crops such as Vegetables,
				Fruits, and Flowers .  Agricuture:	Fruits, and Flowers .  Agricuture:
				Agri Mktg: NIL	Agri Mktg: NIL
				<b>TNAU:</b> SRI in Paddy, Pulses after Rice in the residual soil moisture, Creation of awareness about Improved Production Technology through Training, Precision Farming in Sugarcane, Banana & Vegetables	TNAU: SRI in Paddy,Pulses after Rice in the residual soil moisture,Creation of awareness about Improved Production Technology through Training,Precision Farming in Sugarcane, Banana &Vegetables
				<b>Fisheries:</b> Farm ponds. Aquaculture in irrigation tank.	<b>Fisheries:</b> Farm ponds. Aquaculture in irrigation tank.
				<b>AH:</b> Veterinary dispensary, animal insurance, grazing lands into fodder plots.	AH: Fodder plots in ayacut areas only, azola demo,infertility camps, supply of minerl mixture, awareness to farmers.

18	04.11.2008	Kummanglam, Thadaperumpa kkam, Aladu, Kumara sirlapakkam.	Scrub jungles are to be cleared, tank to be Desilted and bund to be strengthened, Damaged sluices and weirs are to be repaired / reconstructed, supply and surplus channels are to be desilted, Retaining wall to be extended, Shutters are to be provided for the outlets Field channels are to be linned, encroachments in the WSA are to be evicted and demarcated, Social	WRO: Sterengthening Tank bund, desilting supply channel ,Repair or reconstruction of sluice & weir,inlet &Culverts and Demarcation for all tanks  AH: Veterinary dispensary, animal insurance, grazing lands into fodder plots.	WRO: Sterengthening Tank bund, desilting supply channel ,Repair or reconstruction of sluice & weir,inlet & Culverts and Demarcation for all tanks  AH: Fodder plots in ayacut areas only, azola demo,infertility camps, supply of minerl mixture, awareness to farmers.
		Bore wells are to be errected, All the morderr agricultural machineries & equipments are to be provided, Ground water recharge ponds (agriculture ponds) are to be provided and Vetinary hospitals are to be provided	Agri Engg: 1.) Providing required modern agricultural machineries and equiptment for mechanised farming.  2.) Provision of farm ponds with fish culture for in come generation activities.  3.) Awareness creation through training and exposure visit for adoption of improved water saving irrigation methord using micro irrigation so as to increase the productivity and to gain more income.	Agri Engg: Providing morden agricultural mechineries, drip and sprinkler irrigation and training components.	
				Agricuture:	Agricuture:
				<b>Horticulture:</b> Area expansion under horticultural crops such as Vegetables, Fruits, and Flowers.	Horticulture: Area expansion under horticultural crops such as Vegetables, Fruits, and Flowers.
				Agri Mktg: NIL	Agri Mktg: NIL
				Fisheries: NIL	Fisheries: NIL
				<b>TNAU:</b> SRI in Paddy,Pulses after Rice in the residual soil moisture,Creation of awareness about Improved Production Technology through Training,Precision Farming in Sugarcane, Banana &Vegetables	TNAU: SRI in Paddy, Pulses after Rice in the residual soil moisture, Creation of awareness about Improved Production Technology through Training, Precision Farming in Sugarcane, Banana & Vegetables

19	05.11.2008	Eliambedu, Kattavur, Arasur, Apaalavaram, Andavoval	Scrub jungles are to be cleared, tank to be Desilted and bund to be strengthened, Damaged sluices and weirs are to be repaired / reconstructed, supply and surplus channels are	WRO: Sterengthening Tank bund, desilting supply channel ,Repair or reconstruction of sluice & weir, inlet &Culverts and Demarcation for all tanks	WRO: Sterengthening Tank bund, desilting supply channel ,Repair or reconstruction of sluice & weir,inlet & Culverts and Demarcation for all tanks
	Andavoyal, Sitrasur.  to be desilted, Retaining wall to be extended, Shutters are to be provided for the inlets Field channels are to be linned, encroachments in the WSA are to be evicted and demarcated, Social Bore wells are to be errected, All the mordern agricultural machineries & equipments are to be provided, Ground water recharge ponds (agriculture ponds) and storage go downs are to be provided and Vetinary hospitals are to be provided	Agri Engg: 1.) Providing required modern agricultural machineries and equiptment for mechanised farming.  2.) Provision of farm ponds with fish culture for in come generation activities.  3.) Awareness creation through training and exposure visit for adoption of improved water saving irrigation methord using micro irrigation so as to increase the productivity and to gain more income.	Agri Engg: Providing morden agricultural mechineries, drip and sprinkler irrigation and training components.		
				Agricuture:	Agricuture:
				TNAU: SRI in Paddy,Pulses after Rice in the residual soil moisture,Creation of awareness about Improved Production Technology through Training,Precision Farming in Sugarcane, Banana &Vegetables	TNAU: SRI in Paddy,Pulses after Rice in the residual soil moisture,Creation of awareness about Improved Production Technology through Training,Precision Farming in Sugarcane, Banana &Vegetables
				<b>Horticulture:</b> Area expansion under horticultural crops such as Vegetables, Fruits, and Flowers.	<b>Horticulture:</b> Area expansion under horticultural crops such as Vegetables, Fruits, and Flowers .
				Agri Mktg: NIL	Agri Mktg: NIL
				Fisheries: Farm ponds.	Fisheries: Farm ponds.
				<b>AH:</b> Veterinary dispensary, animal insurance, grazing lands into fodder plots.	<b>AH:</b> Fodder plots in ayacut areas only, azola demo,infertility camps, supply of minerl mixture, awareness to farmers.

20	20   06.11.2008	Medur, Vidathandalam , Vembedu, Avur, Ilupakkam, Panapakkam, Kumarajeri, Periyakarambu r.	Damaged sluices, weirs and inlets are to be repaired / reconstructed, supply and surplus channels are to be desilted, Retaining wall to be extended, Shutters are to be provided for the outlets Field channels are to be linned,	WRO: Sterengthening Tank bund, desilting supply channel ,Repair or reconstruction of sluice & weir, inlet &Culverts and Demarcation for all tanks  Agri Engg: 1.) Providing required modern agricultural machineries and equiptment for mechanised farming.  2.) Provision of farm ponds with fish culture for in come generation activities.  3.) Awareness creation through training and exposure visit for adoption of improved water saving irrigation methord using micro irrigation so as to increase the productivity and to gain more income.	WRO: Sterengthening Tank bund, desilting supply channel ,Repair or reconstruction of sluice & weir,inlet & Culverts and Demarcation for all tanks  Agri Engg: Providing morden agricultural mechineries, drip and sprinkler irrigation and training components.
				Agricuture:	Agricuture:
				TNAU: SRI in Paddy, Pulses after Rice in the residual soil moisture, Creation of awareness about Improved Production Technology through Training, Precision Farming in Sugarcane, Banana & Vegetables	TNAU: SRI in Paddy,Pulses after Rice in the residual soil moisture,Creation of awareness about Improved Production Technology through Training,Precision Farming in Sugarcane, Banana &Vegetables
				<b>Horticulture:</b> Area expansion under horticultural crops such as Vegetables, Fruits, and Flowers.	Horticulture: Area expansion under horticultural crops such as Vegetables, Fruits, and Flowers .
				Agri Mktg: NIL	Agri Mktg: NIL
				Fisheries: Farm ponds.	Fisheries: Farm ponds.
				<b>AH:</b> Veterinary dispensary, animal insurance, grazing lands into fodder plots.	AH: Fodder plots in ayacut areas only, azola demo,infertility camps, supply of minerl mixture, awareness to farmers.

21	07.11.2008	Erisivan, Lakshmipuram, Perumbedu, Kolur,	Scrub jungles are to be cleared, tank to be Desilted and bund to be strengthened, Damaged sluices and weirs are to be repaired / reconstructed, supply and surplus channels are	WRO: Sterengthening Tank bund,desilting supply channel ,Repair or reconstruction of sluice & weir,inlet &Culverts and Demarcation for all tanks	WRO: Sterengthening Tank bund, desilting supply channel ,Repair or reconstruction of sluice & weir, inlet & Culverts and Demarcation for all tanks
	Uppunelvoyal.  to be desilted, Shutters are to be provided for the inlets Field channels are to be linned, encroachments in the WSA are to be evicted and demarcated, Social Bore wells are to be errected, All the mordern agricultural machineries & equipments are to be provided, Ground water recharge ponds (agriculture ponds) are to be provided and Vetinary hospitals are to be provided	Agri Engg: 1.) Providing required modern agricultural machineries and equiptment for mechanised farming.  2.) Provision of farm ponds with fish culture for in come generation activities.  3.) Awareness creation through training and exposure visit for adoption of improved water saving irrigation methord using micro irrigation so as to increase the productivity and to gain more income.	Agri Engg: Providing morden agricultural mechineries, drip and sprinkler irrigation and training components.		
				Agricuture:	Agricuture:
				TNAU: SRI in Paddy,Pulses after Rice in the residual soil moisture,Creation of awareness about Improved Production Technology through Training,Precision Farming in Sugarcane, Banana &Vegetables	TNAU: SRI in Paddy,Pulses after Rice in the residual soil moisture,Creation of awareness about Improved Production Technology through Training,Precision Farming in Sugarcane, Banana &Vegetables
				Horticulture: Area expansion under horticultural crops such as Vegetables, Fruits, and Flowers.	Horticulture: Area expansion under horticultural crops such as Vegetables, Fruits, and Flowers .
				Agri Mktg: NIL	Agri Mktg: NIL
				<b>Fisheries:</b> Aquaculture in irrigation tank. Farm ponds.	<b>Fisheries:</b> Aquaculture in irrigation tank. Farm ponds.
			AH: Veterinary dispensary, animal insurance, grazing lands into fodder plots.	AH: Fodder plots in ayacut areas only, azola demo,infertility camps, supply of minerl mixture, awareness to farmers.	

22   10.11.2008	Guduvanjeri, Sirlapakkam, Thiruppalaivan am, Onbakkam, Kanchivoyal, Pakkam, Avurivakkam, Puvami, Periyaveppath ur.	Desilted and bund to be strengthened, Damaged sluices and weirs are to be repaired / reconstructed, supply and surplus channels are to be desilted, Shutters are to be provided for the inlets Field channels are to be linned, encroachments in the WSA are to be evicted and demarcated, Social Bore wells are to be errected, All the mordern agricultural machineries & equipments are to be provided, Ground water recharge ponds (agriculture ponds) are to be provided and Vetinary hospitals are to be provided and check dams are to be provided across the surplus the courses.	WRO: Sterengthening Tank bund, desilting supply channel ,Repair or reconstruction of sluice & weir,inlet &Culverts and Demarcation for all tanks  Agri Engg: 1.) Providing required modern agricultural machineries and equiptment for mechanised farming.  2.) Provision of farm ponds with fish culture for in come generation activities.  3.) Awareness creation through training and exposure visit for adoption of improved water saving irrigation methord using micro irrigation so as to increase the productivity and to gain more income.	WRO: Sterengthening Tank bund, desilting supply channel ,Repair or reconstruction of sluice & weir,inlet & Culverts and Demarcation for all tanks  Agri Engg: Providing morden agricultural mechineries, drip and sprinkler irrigation and training components.
			Agricuture:  TNAU: SRI in Paddy,Pulses after Rice in the residual soil moisture,Creation of awareness about Improved Production Technology through Training,Precision Farming in Sugarcane, Banana &Vegetables  Horticulture: Area expansion under horticultural crops such as Vegetables, Fruits, and Flowers.  Fisheries: Farm ponds 2 Nos.  Agri Mktg: NIL  AH: Veterinary dispensary, animal insurance, grazing lands into fodder plots.	Agricuture:  TNAU: SRI in Paddy,Pulses after Rice in the residual soil moisture,Creation of awareness about Improved Production Technology through Training,Precision Farming in Sugarcane, Banana &Vegetables  Horticulture: Area expansion under horticultural crops such as Vegetables, Fruits, and Flowers.  Fisheries: Farm ponds 2 Nos.  Agri Mktg: NIL  AH: Fodder plots in ayacut areas only, azola demo,infertility camps, supply of minerl mixture, awareness to farmers.

23	11.11.2008	Kudinelvoyal, Seliambedu, Pallipalayam,. Keerapakkam, Kanganimedu, Seganyam, Umippedu, Annamaluaiche ri.	Scrub jungles are to be cleared, tank to be Desilted and bund to be strengthened, Damaged sluices and weirs are to be repaired / reconstructed, supply and surplus channels are to be desilted, Shutters are to be provided for the inlets Field channels are to be linned, encroachments in the WSA are to be evicted and demarcated, Social Bore wells are to be errected, All the mordern agricultural machineries & equipments are to be provided, Ground water recharge ponds (agriculture ponds) are to be provided	WRO: Sterengthening Tank bund, desilting supply channel ,Repair or reconstruction of sluice & weir, inlet & Culverts and Demarcation for all tanks  Agri Engg: 1.) Providing required modern agricultural machineries and equiptment for mechanised farming. 2.) Provision of farm ponds with fish culture for in come generation activities. 3.) Awareness creation through training and exposure visit for adoption of improved water saving irrigation	WRO: Sterengthening Tank bund, desilting supply channel ,Repair or reconstruction of sluice & weir, inlet & Culverts and Demarcation for all tanks  Agri Engg: Providing morden agricultural mechineries, drip and sprinkler irrigation and training components.
				methord using micro irrigation so as to increase the productivity and to gain more income.	Agricuture:
				Agricuture:  TNAU: SRI in Paddy,Pulses after Rice in the residual soil moisture,Creation of awareness about Improved Production Technology through Training,Precision Farming in Sugarcane, Banana &Vegetables	TNAU: SRI in Paddy,Pulses after Rice in the residual soil moisture,Creation of awareness about Improved Production Technology through Training,Precision Farming in Sugarcane, Banana &Vegetables
				Horticulture: Area expansion under horticultural crops such as Vegetables, Fruits, and Flowers.	Horticulture: Area expansion under horticultural crops such as Vegetables, Fruits, and Flowers .
				Agri Mktg: NIL	Agri Mktg: NIL
				Fisheries: Farm ponds 2 Nos.	Fisheries: Farm ponds 2 Nos.
				AH: Veterinary dispensary, animal insurance, grazing lands into fodder plots.	AH: Fodder plots in ayacut areas only, azola demo,infertility camps, supply of minerl mixture, awareness to farmers.

24	05.11.2008	1.2008 Sirupalaverkad u, Kadapakkam, Pralyambakka m,	Desilted and bund to be strengthened, Damaged sluices and weirs are to be repaired / reconstructed, supply and surplus channels are to be desilted, Shutters are to be provided for the inlets Field channels are to be linned, encroachments in the WSA are to be evicted and demarcated, Social Bore wells are to be errected, All the mordern agricultural machineries & equipments are to be provided, Ground water recharge ponds (agriculture ponds) are to be provided	WRO: Sterengthening Tank bund,desilting supply channel ,Repair or reconstruction of sluice & weir,inlet &Culverts and Demarcation for all tanks	WRO: Sterengthening Tank bund, desilting supply channel ,Repair or reconstruction of sluice & weir, inlet & Culverts and Demarcation for all tanks
		Thagaperunbul am.		Agri Engg: 1.) Providing required modern agricultural machineries and equiptment for mechanised farming.  2.) Provision of farm ponds with fish culture for in come generation activities.  3.) Awareness creation through training and exposure visit for adoption of improved water saving irrigation methord using micro irrigation so as to increase the productivity and to gain more income.	Agri Engg: Providing morden agricultural mechineries, drip and sprinkler irrigation and training components.
				Agricuture:	Agricuture:
				TNAU: SRI in Paddy, Pulses after Rice in the residual soil moisture, Creation of awareness about Improved Production Technology through Training, Precision Farming in Sugarcane, Banana & Vegetables	TNAU: SRI in Paddy,Pulses after Rice in the residual soil moisture,Creation of awareness about Improved Production Technology through Training,Precision Farming in Sugarcane, Banana &Vegetables
				Horticulture: Area expansion under horticultural crops such as Vegetables, Fruits, and Flowers.	Horticulture: Area expansion under horticultural crops such as Vegetables, Fruits, and Flowers .
				Agri Mktg: NIL	Agri Mktg: NIL
				Fisheries: NIL	Fisheries: NIL
				AH: Veterinary dispensary, animal insurance, grazing lands into fodder plots.	AH: Fodder plots in ayacut areas only, azola demo,infertility camps, supply of minerl mixture, awareness to farmers.

25	06.11.2008	Vanjivakkam, Thathamanji, Kattur, Voyalur, Thiuvellavoyal, Velur,	Scrub jungles are to be cleared, tank to be Desilted and bund to be strengthened, Damaged sluices and weirs are to be repaired / reconstructed, supply and surplus channels are to be desilted, Shutters are to be provided for the inlets Field channels are to be linned,	WRO: Sterengthening Tank bund, desilting supply channel ,Repair or reconstruction of sluice & weir, inlet &Culverts and Demarcation for all tanks  Agri Engg: 1.) Providing required	WRO: Sterengthening Tank bund, desilting supply channel ,Repair or reconstruction of sluice & weir,inlet & Culverts and Demarcation for all tanks  Agri Engg: Providing morden agricultural
			encroachments in the WSA are to be evicted and demarcated, Social Bore wells are to be errected, All the mordern agricultural machineries & equipments are to be provided, Ground water recharge ponds (agriculture ponds) are to be provided and Vetinary hospitals are to be provided	modern agricultural machineries and equiptment for mechanised farming.  2.)Provision of farm ponds with fish culture for in come generation activities.  3.) Awareness creation through training and exposure visit for adoption of improved water saving irrigation methord using micro irrigation so as to increase the productivity and to gain more income.	mechineries, drip and sprinkler irrigation and training components.
				Agricuture:	Agricuture:
				TNAU: SRI in Paddy,Pulses after Rice in the residual soil moisture,Creation of awareness about Improved Production Technology through Training,Precision Farming in Sugarcane, Banana &Vegetables	TNAU: SRI in Paddy,Pulses after Rice in the residual soil moisture,Creation of awareness about Improved Production Technology through Training,Precision Farming in Sugarcane, Banana &Vegetables
				<b>Horticulture:</b> Area expansion under horticultural crops such as Vegetables, Fruits, and Flowers.	Horticulture: Area expansion under horticultural crops such as Vegetables, Fruits, and Flowers .
				Agri Mktg: NIL	Agri Mktg: NIL
				Fisheries: Farm ponds	Fisheries: Farm ponds
				<b>AH:</b> Veterinary dispensary, animal insurance, grazing lands into fodder plots.	AH: Fodder plots in ayacut areas only, azola demo,infertility camps, supply of minerl mixture, awareness to farmers.

26	07.11.2008	Elavambedu, Vannipakkam, Anuppampattu, Athipattu.	Scrub jungles are to be cleared, tank to be Desilted and bund to be strengthened, Damaged sluices and weirs are to be repaired / reconstructed, supply and surplus channels are to be desilted, Shutters are to be provided for the inlets Field channels are to be linned, encroachments in the WSA are to be evicted and demarcated, Social Bore wells are to be errected, All the mordern agricultural machineries & equipments are to be provided, Ground water recharge ponds (agriculture ponds) are to be provided	WRO: Sterengthening Tank bund,desilting supply channel ,Repair or reconstruction of sluice & weir,inlet &Culverts and Demarcation for all tanks  Agri Engg: 1.) Providing required modern agricultural machineries and equiptment for mechanised farming. 2.)Provision of farm ponds with fish culture for in come generation activities. 3.) Awareness creation through training and exposure visit for adoption of improved water saving irrigation methord using micro irrigation so as to increase the productivity and to gain more income.	WRO: Sterengthening Tank bund, desilting supply channel ,Repair or reconstruction of sluice & weir,inlet & Culverts and Demarcation for all tanks  Agri Engg: Providing morden agricultural mechineries, drip and sprinkler irrigation and training components.
				Agricuture:	Agricuture:
				TNAU: SRI in Paddy, Pulses after Rice in the residual soil moisture, Creation of awareness about Improved Production Technology through Training, Precision Farming in Sugarcane, Banana & Vegetables	TNAU: SRI in Paddy,Pulses after Rice in the residual soil moisture,Creation of awareness about Improved Production Technology through Training,Precision Farming in Sugarcane, Banana &Vegetables
				Horticulture: Area expansion under horticultural crops such as Vegetables, Fruits, and Flowers.	Horticulture: Area expansion under horticultural crops such as Vegetables, Fruits, and Flowers .
				Agri Mktg: NIL	Agri Mktg: NIL
				Fisheries: NIL	Fisheries: NIL
				<b>AH:</b> Veterinary dispensary, animal insurance, grazing lands into fodder plots.	AH: Fodder plots in ayacut areas only, azola demo,infertility camps, supply of minerl mixture, awareness to farmers.

27	12.11.2008	Athreyamagala m, Devadanam, Nalur.	Scrub jungles are to be cleared, tank to be Desilted and bund to be strengthened, Damaged sluices and weirs are to be repaired / reconstructed, supply and surplus channels are to be desilted, Shutters are to be provided for the inlets Field channels are to be linned, encroachments in the WSA are to be evicted and demarcated, Social Bore wells are to be errected, All the mordern agricultural machineries & equipments are to be provided, Ground water recharge ponds (agriculture ponds) are to be provided	WRO: Sterengthening Tank bund, desilting supply channel ,Repair or reconstruction of sluice & weir, inlet &Culverts and Demarcation for all tanks  Agri Engg: 1.) Providing required modern agricultural machineries and equiptment for mechanised farming. 2.) Provision of farm ponds with fish culture for in come generation activities. 3.) Awareness creation through training and exposure visit for adoption of improved water saving irrigation methord using micro irrigation so as to increase the productivity and to gain more income.	WRO: Sterengthening Tank bund, desilting supply channel ,Repair or reconstruction of sluice & weir,inlet & Culverts and Demarcation for all tanks  Agri Engg: Providing morden agricultural mechineries, drip and sprinkler irrigation and training components.
				Agricuture:  TNAU: SRI in Paddy,Pulses after Rice in the residual soil moisture,Creation of awareness about Improved Production Technology through Training,Precision Farming in Sugarcane, Banana &Vegetables  Horticulture: Area expansion under horticultural crops such as Vegetables, Fruits, and Flowers.	Agricuture:  TNAU: SRI in Paddy,Pulses after Rice in the residual soil moisture,Creation of awareness about Improved Production Technology through Training,Precision Farming in Sugarcane, Banana &Vegetables  Horticulture: Area expansion under horticultural crops such as Vegetables, Fruits, and Flowers.
				Agri Mktg: NIL	Agri Mktg: NIL
				Fisheries: NIL	Fisheries: NIL
				<b>AH:</b> Veterinary dispensary, animal insurance, grazing lands into fodder plots.	AH: Fodder plots in ayacut areas only, azola demo,infertility camps, supply of minerl mixture, awareness to farmers.

# **DETAILS OF WUAS PROPOSED IN ARANIYAR SUB BASIN**

WUA NO	TANK AND VILLAGES IT COVERS	NAME OF WUA	AYACUT IN Ha
	SYSTEM TANKS		
WUA - 1	Kakkavakkam Hissa	Kakkavakkam Hissa Tank Water Users Association	540.955
WUA - 2	Latchivakkam	Latchivakkam Tank Water Users Association	171.940
WUA - 3	Palavakkam Hissa	Palavakkam Hissa, Sirunai Errakulam and Palavakkam Kuppam Thangal water users Association	103.055
WUA - 4	Perandur	Perandur Tank Water Users Association	268.390
WUA - 5	Sengarai Hissa	Sengarai Hissa,Ammaneri,Ayyaneri and Soolaimeni tanks water users Association	321.850
WUA - 6	Senjiagaram	Senjiagaram ,Odai Thangal and Singilikuppam water users Association	136.770
WUA - 7	Rettambedu	Rettambedu Tank Water Users Association	215.155
WUA - 8	Uthukottai Hissa	Uthukottai Hissa Tank Water Users Association	342.290
WUA - 9	Mukkarambakkam	Mukkarambakkam Tank Water Users Association	171.040
WUA -10	Enathimelpakkam	Enathimelpakkam Tank Water Users Association	153.650
WUA -11	Kumarasirlapakkam	Kumarasirlapakkam Tank Water Users Association	129.400

WUA -12	Perumbedu	Perumbedu Tank Water Users Association	318.440
	NON SYSTEM TANKS		
WUA -13	Arani	Arani Tank Water Users Association	245.630
WUA-14	Bandikavanur large&small	Bandikavanur large and small tanks water user Association	113.595
WUA-15	Chinnambedu large	Chinnambedu large Tank Water Users Association	670.620
WUA-16	Chinnambedu small	Chinnambedu small Tank Water Users Association	46.140
WUA-17	Kilmeni	Kilmeni Tank Water Users Association	79.005
WUA -18	Peravallur	Peravallur Tank Water Users Association	80.130
WUA -19	Perunchery	Perunchery Tank Water Users Association	73.375
WUA -20	Pondavakkam pudu	Pondavakkam pudu Tank Water Users Association	50.590
WUA -21	Vadakkunallur	Vadakkunallur Tank Water Users Association	81.655
WUA -22	Vairavankuppam	Vairavankuppam Tank Water Users Association	18.240
WUA -23	Maduravasal	Maduravasal Tank Water Users Association	196.525
WUA -24	Tirunilai	Tirunilai Tank Water Users Association	93.635

WUA -25	Puduvoyal	Puduvoyal Tank Water Users Association	145.345
WUA -26	Annamalaicheri large	Annamalaicheri Large and small tank water users Association	121.375
WUA -27	Avurivakkam	Avurivakkam Tank Water Users Association	39.025
WUA -28	Aladu	Aladu Tank and Periya Thangal water users Association	175.630
WUA -29	Erisivan	Erisivan Tank Water Users Association	39.620
WUA -30	llupakkam	Ilupakkam Tank Water Users Association	96.380
WUA -31	Kallur	Kallur Tank Water Users Association	182.510
WUA -32	Kanchivoyal	Kanchivoyal Tank Water Users Association	44.855
WUA -33	Kanganimedu	Kanganimedu Tank Water Users Association	37.275
WUA -34	Keerapakkam	Keerapakkam Tank Water Users Association	67.580
WUA -35	Kolur large	Kolur large Tank Water Users Association	268.610
WUA -36	Kolur small	Kolur small Tank Water Users Association	127.480
WUA -37	Kudinelvoyal	Kudinelvoyal Tank Water Users Association	62.325
WUA -38	Kumaranjeri	Kumaranjeri Tank Water Users Association	66.115

WUA -39	Kummangalam	Kummangalam Tank Water Users Association	96.085
WUA -40	Lakshmipuram	Lakshmipuram Tank Water Users Association	28.135
WUA -41	Manopuram	Manopuram Tank Water Users Association	50.180
WUA -42	Onbakkam	Onbakkam Tank Water Users Association	79.130
WUA -43	Panapakkam	Panapakkam Tank Water Users Association	99.390
WUA -44	Periyaveppathur Large&small	Periyaveppathur Tank and Thangal water users Association	138.500
WUA -45	Poovami large&small	Poovami large and small Tanks water users Association	135.540
WUA -46	Pallipalayam	Pallipalayam Tank Water Users Association	91.860
WUA -47	Periyakarambur Hissa	Periyakarambur Hissa and small Tanks water users Association	246.985
WUA -48	Pakkam large	Pakkam large Tank Water Users Association	84.985
WUA -49	Seliyambedu Aleri	Seliyambedu Aleri Tank Water Users Association	71.625
WUA -50	Sirlapakkam large	Sirlapakkam large and small Tanks water users Association	129.410
WUA -51	Sitrasur	Sitrasur Tank Water Users Association	43.800
WUA -52	Segayam large&small	Segayam large and small Tanks water users Association	166.190

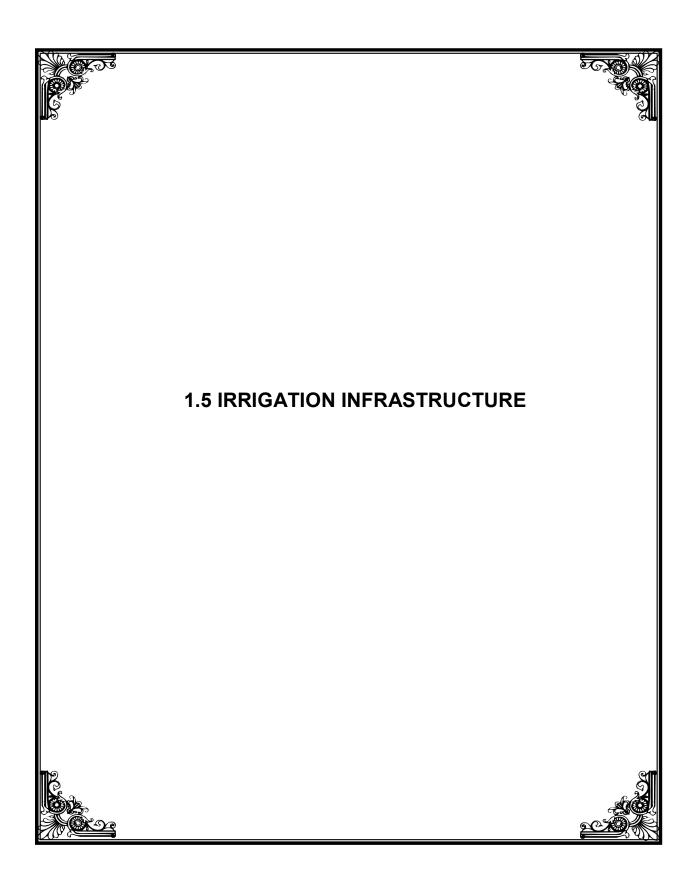
WUA -53	Tadaperumbakkam Tank	Tadaperumbakkam Tank Tank Water Users Association	208.410
WUA -54	Thiruppalaivanam	Thiruppalaivanam Tank Water Users Association	152.625
WUA -55	Uppunelvoyal	Uppunelvoyal Tank Water Users Association	118.570
WUA -56	Umippedu	Umippedu Tank Water Users Association	88.020
WUA -57	Vembedu	Vembedu Tank Water Users Association	73.610
WUA -58	Vidathandalam	Vidathandalam Tank Water Users Association	65.970
WUA -59	Anuppampattu thangal	Anuppampattu thangal Tank Water Users Association	234.670
WUA -60	Athreyamangalam	Athreyamangalam Tank Water Users Association	122.600
WUA -61	Devadanam	Devadanam Tank Water Users Association	273.550
WUA -62	Elavambedu	Elavambedu Tank Water Users Association	262.320
WUA -63	Kadapakkam large&small	Kadapakkam large&small Tank Water Users Association	107.395
WUA -64	Pralayambakkam	Pralayambakkam Tank Water Users Association	196.455
WUA -65	Sirupalaverkadu seepaneri	Sirupalaverkadu seepaneri Tank Water Users Association	56.875
WUA -66	Thangalperumbulam	Thangalperumbulam Tank Water Users Association	195.735

WUA -67	Velur palla er& Ammanerii	Velur palla er& Ammanerii Tank Water Users Association	253.160
		Association	
WUA -68	Vannipakkam large&small	Vannipakkam large&small Tank Water Users Association	401.690
WUA -69	Kanagambakkam& Kollur	Kanagambakkam & Kollur Tank Water Users Association	82.610
WUA -70	Sennavaram	Sennavaram Tank Water Users Association	51.685
WUA-71	Durainallur	Durainallur Tank Water Users Association	79.630
WUA -72	Akkarapakkam	Akkarapakkam Tank Water Users Association	174.275
WUA -73	Amirthanallur& Kadanallur	Amirthanallur & Kadanallur Tanks Water Users Association	146.040
WUA -74	Thervazhi kuttan Thangal	Thervazhi kuttan Thangal Water Users Association	85.640
WUA -75	82. Panapakkam large&Chitheri	82. Panapakkam large&Chitheri Tank Water Users Association	254.485
WUA -76	Panayancheri	Panayancheri Tank Water Users Association	184.305
WUA -77	Rallapadi large	Rallapadi large Tank Water Users Association	66.785
WUA -78	Velapakkam large	Velapakkam large Tank Water Users Association	108.820
WUA -79	Ariyapakkam	Ariyapakkam Tank Water Users Association	53.700
WUA -80	Alapakkam	Alapakkam Tank Water Users Association	74.545

WUA -81	Athupakkam	Athupakkam Tank Water Users Association	119.250
WUA -82	Enambakkam	Enambakkam Tank Water Users Association	72.480
WUA -83	Kalpattu	Kalpattu Tank Water Users Association	92.570
WUA -84	Kannigaipair	Kannigaipair Tank Water Users Association	559.730
WUA -85	Malandur	Malandur Tank Water Users Association	108.085
WUA -86	Manjankaranai large & Small	Manjankaranai large & Small Tank Water Users Association	205.450
WUA -87	43. Panapakkam	43. Panapakkam Tank Water Users Association	150.250
WUA -88	Sennankaranai	Sennankaranai Tank Water Users Association	125.825
WUA -89	Vadamadurai	Vadamadurai Tank Water Users Association	601.000
WUA -90	Ammambakkam,Chellamm Seethanjeri a,&Kandigai Kanigal Kunda	Ammambakkam,Chellamma Seethanjeri,&Kandigai Kanigal Kunda Tank Water Users Association	118.120
WUA -91	Athilivakkam&Perumal odai	Athilivakkam&Perumal odai Tank Water Users Association	43.400
WUA -92	Avicheri Chitheri& Pudhucheri	Avicheri Chitheri & Pudhucheri Tank Water Users Association	142.235
WUA -93	Gunipalayam Peddha Cheruvu &East	Gunipalayam Peddha Cheruvu &East Tank Water Users Association	97.755
WUA -94	Kalavai	Kalavai Tank Water Users Association	61.490

WUA -95	Katchur Natteri& Pondavakkam Mukkani Thangal	Katchur Natteri& Pondavakkam Mukkani Thangal Tank Water Users Association	391.855
WUA -96	Mamandur Kottavakkam	Mamandur Kottavakkam Tank Water Users Association	36.610
WUA -97	Mambakkam	Mambakkam Tank Water Users Association	204.885
WUA -98	Pennalurpettai Chinna Pennalurpettai Chinna Cheruvu Tank Water Users Association		79.685
WUA -99	Pennalurpettai Big	Pennalurpettai Big Tank Water Users Association	127.415
WUA -100	Peritivakkam Large & Small	Peritivakkam Large & Small Tank Water Users Association	44.415
WUA -101	Vazhudalambedu Large & Small	Vazhudalambedu Large & Small Tank Water Users Association	83.185
WUA -102	Kannalur Pudhu Eri	Kannalur Pudhu Eri Tank Water Users Association	67.815
WUA -103	Velekapuram Nagaleri	Velekapuram Nagaleri Tank Water Users Association	101.745
WUA -104	Srinivasapuram Kasthuri Naidukunda&Putheri	Srinivasapuram Kasthuri Naidukunda&Putheri Tank Water Users Association	22.570
WUA -105	Velekapuram Big	Velekapuram Big Tank Water Users Association	105.005
WUA -106	Karani	Karani Tank Water Users Association	74.070
WUA -107	Mangalam	Mangalam Tank Water Users Association	42.550
WUA -108	Nelvoy	Nelvoy Tank Water Users Association	144.675

WUA -109	Paleswaram	Paleswaram Tank Water Users Association	67.295
WUA -110	Serpedu	Serpedu Tank Water Users Association	85.390
WUA -111	Athupakkam Large	Athupakkam Large Tank Water Users Association	175.955
WUA -112 A.N. Kuppam		A.N. Kuppam Tank Water Users Association	133.435
WUA -113 Ayyanallur Large		Ayyanallur Large Tank Water Users Association	258.905
WUA -114 Chinnacholiambakkam Ochan Thangal		Chinnacholiambakkam Ochan Thangal Tank Water Users Association	83.585
WUA -115	Erukkuvoy	Erukkuvoy Tank Water Users Association	764.665
WUA -116	Gummidipoondi Perumanjaneri	Gummidipoondi Perumanjaneri and Hissa Tanks water users Association	581.670
WUA -117	Kuruviagaram	Kuruviagaram Tank Water Users Association	272.660
WUA -118	Melakalani Hissa	Melakalani Hissa Tank Water Users Association	198.515
WUA -119	Melmudalambedu	Melmudalambedu Tank Water Users Association	203.000
WUA -120	Palavakkam	Palavakkam Tank Water Users Association	195.750
WUA -121	Palaya Gummidipoondi Thamarai	Palaya Gummidipoondi Thamarai Tank Water Users Association	56.280
		Total	18618.890



# 1.5 IRRIGATION INFRASTRUCTURE

#### ABSTRACT ON THE DETAILS OF THE IRRIGATION INFRASTRUCTURES AVAILABLE / WORKS TAKEN UP UNDER IAMWARM PROJECT

Name of Sub Basin: Araniyar

SL. NO.	DETAILS	ANICUT		SYSTEM TANKS			NON SYSTEM TANKS			IY OTHER SUPPLY HANNEL			
		NOS	SUPPLY CHANNEL IN KM	AYACUT	NOS	SUPPLY CHANNEL IN KM	AYACUT	NOS	SUPPLY CHANNEL IN KM	AYACUT	LENGTH	AYACUT	REMARKS
1	Available infrastructure in Sub Basin	2	35.50	No Direct Ayacut	38	71.700	6200.88	136	151.365	16118.235	-	-	
2	Infrastructure excluded in IAMWARM Projects since works carried out under various schemes from 2000	-	-	No Direct Ayacut	-	-	-	11	2.500	1447.545	-	-	
3	Infrastructrures that does not require any Re-habilitation works	_	-	No Direct Ayacut	-	-	-		-		-	-	
4	Works taken up in IAMWARM Project	2	35.50	-	38	71.700	6200.880	125	148.865	14670.69	-	-	

- 1. Certified that the panchayat union tanks are not considered in this project.
- 2. Certified that the tanks executed under various schemes(Viz.WRCP I ,NABARD,PART II schemes etc) since 2000 were not proposed in this project.

# 1. List of Anicuts with details of Villages, Block, Taluk, District, Direct Ayacut Area, Capacity etc:

SL. NO.	ANICUT	VILLAGE	BLOCK	TALUK	DISTRIC T	DIRECT AYACUT AREA IN Ha	CAPACITY
1	Surutapalli Anicut	Surutapalli (A.P.)	Sathiyavedu ( A.P)	Nagalapuram (A.P)	Chittoor (A.P)		
2	A.N. Kuppam Anicut	A. N. Kuppam	Gummudipoodi	Gummudipoodi	Tiruvallur		
3	Lakshmipuram Anicut	Lakshmipuram	Minjur	Ponneri	Tiruvallur		

# 2. List of System and Non System tanks with details of Villages, Block, Taluk, District, Direct Ayacut Area, Capacity etc.

Name of the Sub-Basin: Araniar Sub Basin District: Thiruvallur

SI. No.	Name of Tank/Anicut/ Supply Channel	Name of Village	Block	Taluk	Ayacut in ha.	Remarks
	SYSTEM TANKS					
ı	SURUTAPALLAI ANICUT					
1	Uthukottai Hissa Tank	Uthukottai, Tharatchi, Perandur	Ellapuram	Uthukottai	342.290	
2	Kakkavakkam Hissa Tank	Kakkavakkam, Vannankuppam, Thottaredykuppam, Tholavedu, paruthimenikuppam, Thandalam.	Ellapuram	Uthukottai	540.955	
3	Soolaimeni Thudapatheri	Soolaimeni	Ellapuram	Uthukottai	40.290	
4	Sengarai Hissa Tank	Sengarai	Ellapuram	Uthukottai	281.860	
5	Sengarai Ammaneri Tank	Sengarai	Ellapuram	Uthukottai		
6	Sengarai Ayyaneri Tank	Sengarai	Ellapuram	Uthukottai		
7	Latchivakkam Tank	Latchivakkam	Ellapuram	Uthukottai	171.940	
8	Perandur Tank	Perandur	Ellapuram	Uthukottai	268.390	
9	Senjiagaram Tank	Senjiagaram	Ellapuram	Uthukottai	136.770	
10	Senjiagaram Odai Thangal	Senjiagaram	Ellapuram	Uthukottai		JOINT
11	Senjiagaram Singilikuppam Tank	Senjiagaram	Ellapuram	Uthukottai		JOINT
12	Palavakkam Hissa Tank	Palavakkam	Ellapuram	Uthukottai	103.055	

13	Sirunai Errakulam Tank	Palavakkam	Ellapuram	Uthukottai		
14	Palavakkam Kuppam Thangal	Palavakkam	Ellapuram	Uthukottai		
		TOTAL	14		1885.550	
15	Mukkarambakkam Tank	Mukkarambakkam	Gummidipoondi	Gummidipoondi	171.040	
II	A.N.KUPPAM ANICUT					
1	Kilmudalambedu Tank	Kilmudalambedu	Gummidipoondi	Gummidipoondi	210.065	
2	Panpakkam Large Tank	Panpakkam	Gummidipoondi	Gummidipoondi	139.810	
3	Panpakkam Small Tank	Panpakkam	Gummidipoondi	Gummidipoondi	45.000	
4	Peruvoyal Tank	Peruvoyal	Gummidipoondi	Gummidipoondi	123.000	
5	Peruvoyal Putheri	Peruvoyal	Gummidipoondi	Gummidipoondi	66.070	
6	Enathimelpakkam Tank	Enathimelpakkam	Gummidipoondi	Gummidipoondi	153.650	
		TOTAL	7		908.635	
7	Asanapudhur Tank	Asanapudhur	Minjur	Ponneri	99.790	
8	Avoor Large Tank	Avoor	Minjur	Ponneri	283.290	
9	Avoor Chitheri	Avoor	Minjur	Ponneri	30.760	
10	Aplavaram Tank	Arasur	Minjur	Ponneri	53.125	
11	Andavoyal Tank	Arasur	Minjur	Ponneri	49.475	
12	Arasur Tank	Arasur	Minjur	Ponneri	91.315	
13	Eliambedu Tank	Eliambedu	Minjur	Ponneri	97.055	
14	Guduvanjeri Hissa Tank	Guduvanjeri	Minjur	Ponneri	136.630	
15	Kattavur Hissa Tank	Kattavur	Minjur	Ponneri	314.850	
16	Medur large Tank	Medur	Minjur	Ponneri	811.820	

17	Medur Krishnan Thangal	Joint	Minjur	Ponneri	0.000	
18	Vanjivakkam Large & Small Tank	Vanjivakkam	Minjur	Ponneri	224.170	
19	Kilikodi Tank	Kilikodi	Minjur	Ponneri	204.980	
20	Paranambedu Tank	Paranambedu	Minjur	Ponneri	98.230	
21	Sombattu Tank	Sombattu	Minjur	Ponneri	463.365	
III	LAKSHMIPURAM ANICUT					
1	Kumarasirulapakkam Tank	Aladu	Minjur	Ponneri	129.400	
2	Perumbedu Tank	Perumbedu	Minjur	Ponneri	318.440	
		TOTAL	17		3406.695	
	NON SYSTEM TANKS					
1	82. Panapakkam Tank	82. Panapakkam	Ellapuram	Uthukottai	176.525	
2	Alapakkam Tank	Alapakkam	Ellapuram	Uthukottai	74.545	
3	Enambakkam Tank	Enambakkam	Ellapuram	Uthukottai	72.480	
4	Kalpattu Tank	Kalpattu	Ellapuram	Uthukottai	92.570	
5	Malandur Tank	Malandur	Ellapuram	Uthukottai	108.085	
6	Panapakkam Chitheri	82. Panapakkam	Ellapuram	Uthukottai	77.960	
7	Vadamadurai Tank	Vadamadurai	Ellapuram	Uthukottai	601.000	
8	Manjankaranai Tank	Manjankaranai	Ellapuram	Uthukottai	89.030	
9	Ariyapakkam Tank	Athupakkam	Ellapuram	Uthukottai	53.700	
10	Athupakkam Tank	Athupakkam	Ellapuram	Uthukottai	119.250	
11	Kannigaipair Tank	Kannigaipair	Ellapuram	Uthukottai	559.730	
12	Manjankaranai Small Tank	Manjankaranai	Ellapuram	Uthukottai	116.420	
		_1			l	

13	43. Panapakkam Tank	43. Panapakkam	Ellapuram	Uthukottai	150.250	
14	Sennankaranai Tank	Sennankaranai	Ellapuram	Uthukottai	125.825	
15	Akkarapakkam Tank	Akkarapakkam	Ellapuram	Uthukottai	174.275	
16	Rallapadi Tank	Rallapadi	Ellapuram	Uthukottai	66.785	
17	Thirunilai Tank	Thirunilai	Ellapuram	Uthukottai	93.635	
18	Maduravasal Tank	Maduravasal	Ellapuram	Uthukottai	196.525	
19	Panayancheri Tank	Panayancheri	Ellapuram	Uthukottai	184.305	
20	Velapakkam Tank	Velapakkam	Ellapuram	Uthukottai	108.820	
21	Kadanallur Tank	Kadanallur	Ellapuram	Uthukottai	52.895	
22	Amirthanallur Tank	Amirthanallur	Ellapuram	Uthukottai	146.040	
		TOTAL	22		3440.650	
23	Ammambakkam Tank	Ammambakkam	Poondi	Uthukottai	56.630	
24	Ammambakkam Chellamma Tank	Ammambakkam	Poondi	Uthukottai		JOINT
25	Seethanjeri Tank	Ammambakkam	Poondi	Uthukottai	67.680	
26	Chellamakandigai Kanigalagunda	Ammambakkam	Poondi	Uthukottai		JOINT
27	Avicheri Chitheri	Avicheri	Poondi	Uthukottai	56.235	
28	Kunipalayam Peddha Cheruvu	Gunipalayam	Poondi	Uthukottai	45.585	
29	Gunipalayam East Tank	Gunipalayam	Poondi	Uthukottai	52.170	
30	Pennalurpettai Chinna Cheruvu	Pennalurpettai	Poondi	Uthukottai	79.665	
31	Pennalurpettai Big Tank	Pennalurpettai	Poondi	Uthukottai	127.415	
32	Srinivasapuram Kasthuri Naidukunda	Pennalurpettai	Poondi	Uthukottai		JOINT

33	Srinivasapuram Putheri	Pennalurpettai	Poondi	Uthukottai		JOINT
34	Pudhucheri Tank	Pudhucheri	Poondi	Uthukottai	96.085	
35	Athilivakkam Tank & Perumal odai	Athilivakkam	Poondi	Uthukottai	43.400	
36	Mambakkam Tank	Mambakkam	Poondi	Uthukottai	204.885	
37	Kalavai Tank	Kalavai	Poondi	Uthukottai	61.490	
38	Peritivakkam Large & Small Tank	Perittivakkam	Poondi	Uthukottai	44.415	
39	Katchur Natteri	Katchur	Poondi	Uthukottai	391.855	
40	Pondavakkam Mukkani Thangal	Katchur	Poondi	Uthukottai		
41	Velekapuram Big Tank	Velakapuram	Poondi	Uthukottai	124.770	
42	Velekapuram Nagaleri	Velakapuram	Poondi	Uthukottai	81.975	
43	Mamandur Kottavakkam Tank	Velakapuram	Poondi	Uthukottai	40.010	
		TOTAL	21		1574.265	
44	Karani Tank	Karani	Gummidipoondi	Gummidipoondi	74.070	
45	Mangalam Tank	Mangalam	Gummidipoondi	Gummidipoondi	42.550	
46	Nelvoy Tank	Nelvoy	Gummidipoondi	Gummidipoondi	144.675	
47	Paleswaram Tank	Paleswaram	Gummidipoondi	Gummidipoondi	67.295	
48	Serpedu Tank	Serpedu	Gummidipoondi	Gummidipoondi	85.390	
49	A.N. Kuppam Tank	A.N. Kuppam	Gummidipoondi	Gummidipoondi	133.435	
50	Erukkuvoy Tank	Erukkuvoy, Manali	Gummidipoondi	Gummidipoondi	764.665	
51	Gummidipoondi Perumanjaneri	Palaya GPD	Gummidipoondi	Gummidipoondi	80.450	
52	Gummidipoondi Hissa Large	GPD, Verkadu	Gummidipoondi	Gummidipoondi	501.220	
02	201111111111111111111111111111111111111	0. 2, 10.made	Communication	Communication	001.220	

53	Kannalur Pudhu Eri	Kannalur	Gummidipoondi	Gummidipoondi	67.815	
54	Melmudalambedu Tank	Melmudalambedu	Gummidipoondi	Gummidipoondi	203.000	
55	Palavakkam Tank	Palavakkam	Gummidipoondi	Gummidipoondi	185.750	
56	Athupakkam Large Tank and Kannaputheri Small	Athupakkam	Gummidipoondi	Gummidipoondi	175.955	
57	Ayyanallur Large Tank	Ayyanallur	Gummidipoondi	Gummidipoondi	258.905	
58	Ayyanallur Small Tank	Ayyanallur	Gummidipoondi	Gummidipoondi	157.405	
59	Chinnacholiambakkam Ochan Thangal	Peria Choliambakkam	Gummidipoondi	Gummidipoondi	83.585	
60	Kuruviagarak Tank	Kuruviagaram	Gummidipoondi	Gummidipoondi	272.660	
61	Melakalani Hissa Tank	Melakalani	Gummidipoondi	Gummidipoondi	198.515	
62	Palaya Gummidipoondi Thamarai	Palaya GPD	Gummidipoondi	Gummidipoondi		
63	Rettambedu Tank	Rettambedu	Gummidipoondi	Gummidipoondi	215.155	
64	Sennavaram Tank	Sennavaram	Gummidipoondi	Gummidipoondi	51.685	
65	Thervali Kuttankulam Thangal and Thervali Thamarai	Thervazhi	Gummidipoondi	Gummidipoondi	46.365	
66	Vazhudalambedu Large & Small	Vazhudalambedu	Gummidipoondi	Gummidipoondi	83.185	
67	Vellambakkam Small	Joint	Gummidipoondi	Gummidipoondi		
68	Pudhuvoyal Tank	Pudhuvoyal	Gummidipoondi	Ponneri	145.345	
	TOTAL		25		4039.075	
69	Kanagambakkam Tank	Kanagambakkam	Minjur	Ponneri	40.500	
70	Kollur Tank	Kollur	Minjur	Ponneri	42.110	
71	Aladu Peria Thangal	Aladu	Minjur	Ponneri	62.320	
72	Erisivan Tank	Erisivan	Minjur	Ponneri	41.200	

73	Kummangalam Tank	Ponneri	Minjur	Ponneri	96.085	
74	Lakshmipuram Tank	Lakshmipuram	Minjur	Ponneri	40.135	
75	Manopuram Tank	Aladu	Minjur	Ponneri	50.180	
76	Thadaperumbakkam Tank	Thadaperumbakkam	Minjur	Ponneri	208.410	
77	Aladu Tank	Aladu	Minjur	Ponneri	113.310	
78	Onbakkam Tank	Thirupalaivanam	Minjur	Ponneri	79.130	
79	Sitrarasur Tank	Arasur	Minjur	Ponneri	43.800	
80	Thirupalaivanam Tank	Thirupalaivanam	Minjur	Ponneri	152.625	
81	Vembedu Tank	Vembedu	Minjur	Ponneri	73.610	
82	Vidathandalam Tank	Medur	Minjur	Ponneri	65.970	
83	Annamalaicheri Large Tank	Annamalaicheri	Minjur	Ponneri	121.375	
84	Annamalaicheri Small Tank	Annamalaicheri	Minjur	Ponneri		JOINT
85	Avurivakkam Tank	Avurivakkam	Minjur	Ponneri	41.025	
86	Kanchivoyal Tank	Thirupalaivanam	Minjur	Ponneri	44.855	
87	Kolur Small Tank	Kolur	Minjur	Ponneri	127.480	
88	Kolur Large Tank	Kolur	Minjur	Ponneri	268.610	
89	Poovamai Large Tank	Poovamai	Minjur	Ponneri	135.540	
90	Poovamai Small Tank	Joint	Minjur	Ponneri		JOINT
91	Pakkam Large Tank	Pakkam	Minjur	Ponneri	84.985	
92	Sirulapakkam Large Tank	Sirulapakkam	Minjur	Ponneri	129.410	
93	Sirulapakkam Small Tank	Joint	Minjur	Ponneri		JOINT

94	llupakkam Tank	llupakkam	Minjur	Ponneri	96.380	
95	Kanganimedu Tank	Kanganimedu	Minjur	Ponneri	40.275	
96	Kudinelvoyal Tank	Agaram	Minjur	Ponneri	62.325	
97	Kumaranjeri Tank	Kumaranjeri	Minjur	Ponneri	66.115	
98	Panapakkam Tank	Panapakkam	Minjur	Ponneri	99.390	
99	Periyaveppathur Large	Sirulapakkam	Minjur	Ponneri	138.500	
100	Periyaveppathur Thangal	Joint	Minjur	Ponneri		
101	Periyakarumbur Hissa Tank	Periakarumbur	Minjur	Ponneri	202.665	
102	Periyakarumbur Small Tank	Periakarumbur	Minjur	Ponneri	44.320	
103	Seliambedu Aleri	Devambedu	Minjur	Ponneri	71.625	
104	Seganyam Large Tank	Sekanyam	Minjur	Ponneri	166.190	
105	Seganyam Small Tank	Joint	Minjur	Ponneri		JOINT
106	Umipedu Tank	Sekanyam	Minjur	Ponneri	88.020	
107	Keerapakkam Tank	Keerapakkam	Minjur	Ponneri	67.580	
108	Kallur Tank	Kallur	Minjur	Ponneri	182.510	
109	Uppunelvoyal Tank	Uppunelvoyal	Minjur	Ponneri	118.570	
110	Pallipalayam Tank	Pallipalayam	Minjur	Ponneri	91.860	
111	Anuppampattu Thangal	Anuppampattu	Minjur	Ponneri	234.670	
112	Athreyamangalam Tank	Aladu	Minjur	Ponneri	122.600	
113	Devadanam Tank	Devadanam	Minjur	Ponneri	273.550	
114	Kadapakkam Large Tank	Kadapakkam	Minjur	Ponneri	107.395	
		•				

115	Kadapakkam Small Tank	Kadapakkam	Minjur	Ponneri		JOINT
116	Pralayambakkam Tank	Pralayambakkam	Minjur	Ponneri	196.455	
117	Sirupalaverkadu Seepaneri	Sirupalaverkadu	Minjur	Ponneri	56.875	
118	Sirupalaverkadu Araneri	Sirupalaverkadu	Minjur	Ponneri		JOINT
119	Thangal Perumbulam Tank	Thangal Perumbulam	Minjur	Ponneri	195.735	
120	Velur Palleri	Velur	Minjur	Ponneri	53.825	
121	Velur Ammaneri	Velur	Minjur	Ponneri	199.335	
122	Elavambedu Tank	Elavambedu	Minjur	Ponneri	262.320	
123	Vannipakkam Large Tank	Vannipakkam	Minjur	Ponneri	200.885	
124	Vannipakkam Small Tank	Vannipakkam	Minjur	Ponneri		JOINT
		TOTAL	56		5502.635	
125	Arani Tank	Arani	Cholavaram	Ponneri	245.630	
126	Chinnambedu Large Tank	Chinnambedu	Cholavaram	Ponneri	670.620	
127	Chinnambedu Small Tank	Chinnambedu	Cholavaram	Ponneri	46.140	
128	Durainallur Tank	Durainallur	Cholavaram	Ponneri	79.630	
129	Kilmeni Tank	Kilmeni	Cholavaram	Ponneri	79.005	
130	Peravallur Tank	Peravallur	Cholavaram	Ponneri	80.130	
131	Perunjeri Tank	Perunjeri	Cholavaram	Ponneri	73.375	
132	Pondavakkam Pudhu Eri	Pondavakkam	Cholavaram	Ponneri	50.590	
133	Vadakkunallur Tank	Vadakkunallur	Cholavaram	Ponneri	81.655	
104	Vairavanlauna ana Tank	Vairavankuppam	Cholavaram	Ponneri	41.240	
134	Vairavankuppam Tank	Valiavarikopparri	onora varani	1 01111011	41.240	

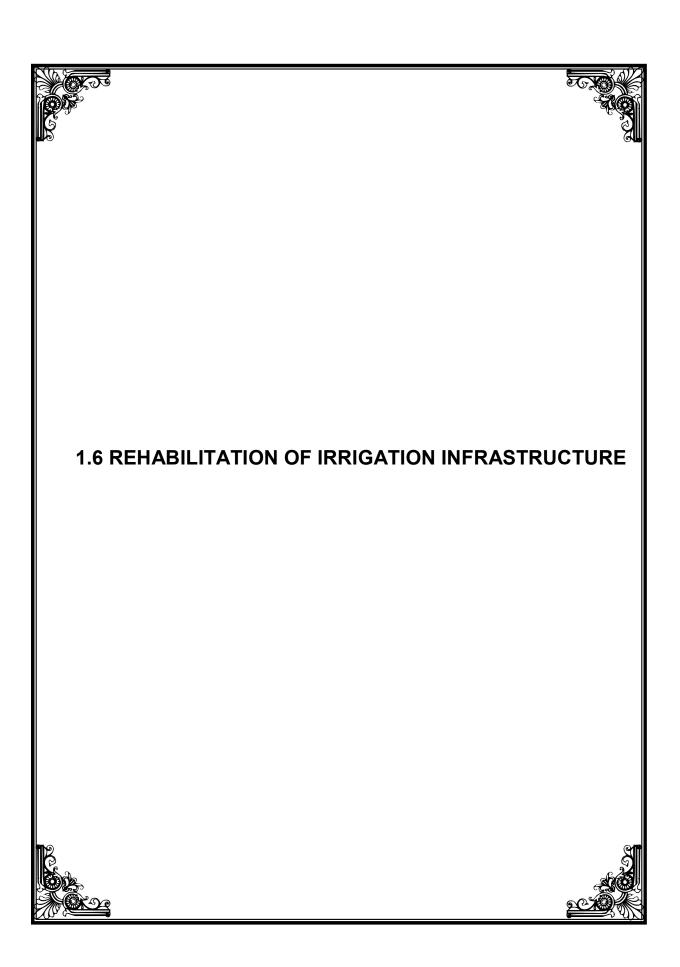
	Bandikavanur  Bandikavanur	Cholavaram Cholavaram	Ponneri Ponneri	55.105 58.490	
	TOTAL	12		1561.610	

#### 3. LIST OF SUPPLY CHENNALS WITH DETAILS OF FEEDING TANKS

SL. NO.	RESERVOIRS / ANICUTS / DIVIDING DAMS / BED DAMS / OFF-TAKES		PPLY NNAL	FEEDING TANKS
		LEFT	RIGHT	
1	Surutapalli Anicut	Left		15 Nos.
2	A.N. Kuppam Anicut	Left		20 Nos.
3	Lakshmipuram Anicut	Left	Right	1 + 3 = 4 Nos.

# 4. LIST OF TANKS / ANICUTS EXECUTED UNDER VARIOUS SCHEMES (VIZ. PART II SCHEME, NABARD, WRCP I ETC., ) SINCE 2000

SL. NO.	NAME OF ANICUT / TANKS	AYACUT IN HA	SCHEME IN WHICH EXECUTED	AMOUNT RS IN LAKHS	DETAILS OF COMPONENTS EXECUTED	REMARKS
1	Peravallur Tank	80.130	NABARD	10.00	Bund,Sluice & selective lining	
2	Manjan karanai	89.030	NABARD	10.00	Bund,Sluice & selective lining	
3	Palavakkam	195.750	NABARD	10.00	Bund,Sluice & selective lining	
4	Keerapakkam	67.580	NABARD	62.26	Bund,Sluice & selective lining	
5	Kallur	182.510	NABARD	56.83	Bund,Sluice & selective lining	
6	Uppunelvoyal	118.570	NABARD	31.07	Bund,Sluice & selective lining	
7	Pallipalayam	91.860	NABARD	35.66	Bund,Sluice & selective lining	
8	Kadapakkam Large	81.340	NABARD	22.50	Bund,Sluice & selective lining	
9	Melmudalambedu	203.00	PART II	30.00	Bund,Sluice	
10	Tadaperumbakkam	208.410	PART II	31.54	Bund,Sluice & selective lining	
11	Aladu Tank	113.310	PART II	17.00	Bund,Sluice	
	Total	1431.490				



## 1.6 Rehabilitation of Irrigation Infrastructure

## 1.6.1 Structural Status & Deficiencies in the System

#### 1.6 Rehabilitation of Irrigation Infrastructure

1.6.1 Structural Status & Deficiencies in the System

The following are the present structural condition of the Araniyar sub-basin system.

- 1. The tank irrigation system is a old system existing for more than 100 Years as such requires Rehabilitation.
- 2. Heavy accumulation of silt due to non rehabilitating for several years.
- 3. Lack of adequate control of regulating structures like Tank Sluices and weirs etc.,
- 4. The damaged (or) dilapidated condition of the existing Tank Sluices, Weirs etc. and supply channels causes to poor standard of the entire conveyance system.
- 5. The System and Non system tanks are to be rehabilitated with Strengthening of Tank Bunds which are below standard and dameges occurs during floods.
- 6. Heavy encroachment prevailing in the water spread area and channel couse due to proximity to the metropolitan city. Hence Demarcation and eviction of encroachment is essential.

#### Salient Features of Proposals:

In order to improve the conveyance and Operational Efficiency in Irrigation, it is now proposed to improve and modernize the Irrigation Infrastructures in Araniyar Sub basin.

- Suruttapalli Anicut: Desilting the supply channels by earthwork excavation, providing lining to selective reaches of supply channel and demarcation of boundaries.
- 2. A.N.Kuppam Anicut:Repairs to the damaged Aprons, Revetment to the side slopes at selected places, Repairs to Head sluice, Replacing scour vent shutters and outlet shutters.Desilting the supply channels by earthwork excavation and providing lining to selective reaches and repairs to existing bed lining and demarcation of boundaries.

- 3. **Lakshmipuram anicut**: Repairs to U/S and D/S Aprons, Repairs to Head sluice shutters and scour vent shutters, Repairs to Anicut Complex and Desilting the supply channels by earthwork excavation. Standardisation of upstream flood bank and repairs to revetment.
- 4. Repairing, Restoring the traditional water bodies (i.e. Non System and System tanks)
  - a. Desilting the supply channels by earthwork excavation.
  - b. Strengthening the bunds of the tanks to the standards wherever necessary for effectively storing the water and conveying it to the entire command area and also for conveying agriculture inputs to the field.
  - c. Reconstruction and Repairs to the damaged Tank Sluices.
  - d. Recostruction and Repairs to the damaged weirs
  - e. Providing revetments and Retaining walls in selective area of the tanks
  - f. Providing S.G. Shutter / Plug arrangements to Sluices.
  - g. Removing, Repairing and re fixing in position of the existing S.G. shuttering arrangements and providing locking arrangements etc.,
  - h. Fixing Demarcation concrete pillar at water spread area and along the channel courses and eviction of encroachment.
  - i. Providing Culverts and inlets wherever required at tanks.

#### 1.6.2 Expected Outcome

- 1. Increase in conveyance efficiency from 43% to 53%
- 2. The present Gap area of 3378.62 Ha and Partially irrigated area of 6904.545 Ha have been proposed to be converted as a fully irrigated area. The permanent gap area of 365.97 Ha is left as it is since it is consisting of buildings, permanent structures etc
- 3. The following irrigation infrastructure development works are proposed in the sub basin.

Repairs to 2 anicuts and supply channel from Anicuts Lining the supply channel for a length of 0.900 KM Desilting of supply channel for a length of 256.06 KM Reconstruction of Tank sluices for 332 Nos Repairs to Tank sluices for 15 Nos
Reconstruction of Tank Weirs for 17 Nos
Repairs to Tank Weirs 161 Nos
Standardisation of Tank Bund for 316.420 KM
Demarcation of boundaries for 158 Tanks
Providing Measuring Device 299 Nos in 158 tanks.

Other works such as Culverts, Inlets, outlet etc for 58 tanks

			Ви	ınd		Sluic	e		We	ir	Supply ( Desil		Supply C			nicut pairs	g Device			
SI. No.	Name of Tank / Anicut	Ayacut in Hectare	Length	Amt.	Re cons No	Re pair No	Amt.	Re cons No	Re pair No	Amt.	Length	Amt.	Length	Amt.	No	Amt	Measuring	Amt	Others (Inlet, Culvert, etc.)	Amount in Lakhs
1	Ammambakkam Tank	56.63	760	9.83	1	0	3.58	0	1	0.71	400	0.52	0	0	0	0	1	0.18	0.63	15.45
2	Ammambakkam ChellammaTank		750	8.41	1	0	2.82	0	1	2.76	500	0.88	0	0	0	0			0.61	15.48
3	Avicheri Chitteri	56.235	700	7.8	2	0	4.68	0	1	1.26	400	0.52	0	0	0	0	1	0.18	0.61	15.05
4	Seethanjeri Tank	67.68	735	7.58	2	0	8.26	0	1	1.67	300	0.44	0	0	0	0	1	0.18	0.58	18.71
5	Chellama Kandigai Kanigalagunta		690	6.75	1	0	2.48	0	1	0.62	400	0.58	0	0	0	0			0.57	11
6	Gunipalayam Pedda Cheruvu	45.585	1067	10.43	0	0	0	0	1	11.63	1000	1.42	0	0	0	0	1	0.18	0.83	24.49
7	Gunipalayam East Tank	52.17	1000	9.66	1	0	2.88	0	1	2.47	1000	1.8	0	0	0	0	1	0.18	1.36	18.35
8	Pennalurpet Chianna Cheruvu	79.665	1100	0	1	0	2.94	0	0	0	1200	1.37	0	0	0	0	1	0.18	0.85	5.34
9	Pennalurpet Big Tank		712	7.01	1	0	3.33	0	1	10.33	1100	1.04	0	0	0	0	1	0.18	0.53	22.42

10	Srinivasapuram Kasturi Naidu gunta	127.42	512	5.52	1	0	3.47	0	1	0.96	700	0.85	0	0	0	0			0.4	11.2
11	Srinivasapuram Pudueri		700	6.99	1	0	3.21	0	1	2.24	700	1.81	0	0	0	0	1	0.18	0.55	14.98
12	Puduchery Tank	96.085	1707	14.42	1	0	3.38	0	1	3.94	800	0.73	0	0	0	0	1	0.18	1.33	23.98
13	Athilivakkam Tank & Perumal odai	43.4	914	10.15	1	0	3.46	0	1	1.75	1000	1.79	0	0	0	0	1	0.18	0.72	18.05
14	Mambakkam Tank	204.89	1890	14.53	2	0	6.66	0	1	1.85	1000	1.21	0	0	0	0	1	0.18	1.3	25.73
15	Kalavai Tank	61.49	470	5.29	1	0	4.87	0	1	1.51	1000	1.61	0	0	0	0	1	0.18	0.36	13.82
16	Perittivakkam Large & Small	44.415	1640	13.34	1	0	2.52	0	1	1.61	1000	2.09	0	0	0	0	1	0.18	1.28	21.02
17	Katchur Netteri	391.86	2590	21.06	1	0	3.35	0	1	8.66	6000	3.84	0	0	0	0	1	0.18	1.98	39.07
18	Mamandur Kottavakkam Tank	40.01	700	6.33	2	0	3.72	0	0	0	1100	0.97	0	0	0	0	1	0.18	0.55	11.75
19	Pondavakkam Moongani Thangal	0	680	6.17	1	0	1.85	0	0	0	400	0.36	0	0	0	0			0.53	8.91
20	Velagapuram Big Tank	124.77	1100	14.24	1	0	2.73	0	1	7.55	1300	1.26	0	0	0	0	1	0.18	1.28	27.24
21	Velagapuram Nagaleri	81.975	1646	9.91	1	0	3.55	0	0	0	1200	1.02	0	0	0	0	1	0.18	0.87	15.53
	Providing Bed bar																		114	3.73
	Total	1574	22063	195.42	24	0	73.7	0	17	61.52	22500	26.11	0	0	0	0	17	3.06	17.72	381.30

	<u>Fackage i</u>	10																		
			Вι	ınd		Sluic	e		We	ir	Supply ( Desi		Supply C			nicut pairs	g Device			
SI. No.	Name of Tank / Anicut	Ayacut in Hectare	Length	Amt.	Re cons No	Re pair No	Amt.	Re cons No	Re pair No	Amt.	Length	Amt.	Length	Amt.	No	Amt	Measuring	Amt	Others (Inlet, Culvert, etc.)	Amount in Lakhs
1	Suruttapalli Anicut										14000	20	900	48				0	7.43	55.43
2	Lachivakkam Tank	171.94	2012	18.85	3	0	9.24	0	2	6.14	200	0.29	0		0	0	2	0.36	1.51	36.39
3	Perandur Tank	268.39	2426	23.27	5	0	15.2	0	1	2.64	900	0	0	0	0	0	2	0.36	5.11	46.61
4	Sengiagaram Tank	136.77	945	6.36	1	0	2.12	0	1	3.43	1700	3.84	0	0	0	0	2	0.36	1.91	18.02
5	Sengiagaram Odai Thangal	0	427	2.71	1	0	1.81	0	1	0	700	1.59	0	0	0	0	2	0.36	5.16	11.63
6	Sengiagaram Singilikuppam	0	640	4.8	1	0	1.72	0	1	2.1	1000	2.28	0	0	0	0	2	0.36	3.54	14.8
7	Uthukottai Hissa Tank	342.29	1910	18.42	6	0	18.2	0	1	2.96	3400	3.22	0	0	0	0	3	0.54	5.47	48.78
8	Kakkavakkam Hissa Tank	540.96	2652	23.55	4	0	15	0	2	7.74	800	3.53	0	0	0	0	3	0.54	5.41	55.76
9	Sulaimeni Thodapatheri	40.29	1265	7.31	1	0	1.96	0	1	4.3	600	1.11	0	0	0	0	2	0.36	2.73	17.77
10	Sengarai Hissa Tank	281.86	2499	18.75	3	0	12.8	0	1	5.37	600	0.62	0	0	0	0	3	0.54	5.85	43.94

11	Sengarai Ammaneri Tank	0	314	2.15	1	0	2.03	0	1	1.93	500	1.13	0	0	0	0	2	0.36	1.14	8.74
12	Sengarai Ayyaneri	0	762	3.59	1	0	2.85	0	1	2.42	2800	2.39	0	0	0	0	2	0.36	3.06	14.67
13	Palavakkam Hissa Tank	103.06	1707	12.84	2	0	10.3	0	2	29.71	1200	1.19	0	0	0	0	3	0.54	3.02	57.58
14	Sirunai Erakulam Tank	0	360	2.54	1	0	1.73	0	0	0	700	0.71	0	0	0	0	2	0.36	2.63	7.97
15	Palavakkam Kuppam Thangal	0	550	3.92	2	0	4.37	0	1	3.24	700	0.71	0	0	0	0	2	0.36	1.07	13.67
	Providing Bed bar																		150	5.95
	Total	1886	18469	149.06	32	0	99.3	0	16	71.98	29800	42.61	900	48	0	0	32	5.76	47.61	457.71

	Package N	0. 0																		
			Вι	ınd		Sluic	e		We	ir	Supply ( Desil	Channel ting	Supply C			nicut pairs	Measuring Device			
SI. No.	Name of Tank / Anicut	Ayacut in Hectare	Length	Amt.	Re cons No	Re pair No	Amt.	Re cons No	Re pair No	Amt.	Length	Amt.	Length	Amt.	No	Amt	Measurin	Amt	Others (Inlet, Culvert, etc.)	Amount in Lakhs
1	82. Panapakkam Tank	176.53	2735	21.37	2	0	6.52	0	2	8.96	300	2.99	0	0	0	0	3	0.54	4.78	45.16
2	Alapakkam Tank	74.545	760	6.43	2	0	5.35	0	2	7.52	1200	0	0	0	0	0	2	0.36	2.22	21.88
3	Enambakkam Tank	72.48	1567	13.89	3	0	9.13	0	1	4.82	2000	1.56	0	0	0	0	2	0.36	4.3	34.06
4	Kalpattu Tank	92.57	1360	12.19	4	0	12.3	0	4	7.28	1700	1.73	0	0	0	0	3	0.54	3.73	37.77
5	Malandur Tank	108.09	900	9.47	2	0	8.99	0	1	8.55	1200	0	0	0	0	0	3	0.54	2.5	30.05
6	82. Panappakkam Chitteri	77.96	2422	19.58	3	0	9.36	0	1	6.49	2400	0	0	0	0	0	2	0.36	6.28	42.07
7	Vadamadurai Tank	601	3095	20.51	4	0	12	0	3	15.97	5200	5.27	0	0	0	0	4	0.72	9.2	63.69
8	Manjankaranai Tank	89.03			W	ork c	lone un	ider M	ILA F	und								0	0	0
9	Ariyapakkam Tank	53.7	1173	10.44	3	0	5.53	0	1	2.15	700	0	0	0	0	0	2	0.36	2.72	21.2
10	Athupakkam Tank	119.25	1707	40.7	2	0	4.55	0	1	3.27	1400	0	0	0	0	0	3	0.54	4.33	53.39

11	Kannigaiper Tank	559.73	4562	45.45	5	0	14.6	0	3	15.65	2900	2.91	0	0	0	0	3	0.54	10.89	90.02
12	Manjankaranai Small Tank	116.42	770	6.28	1	0	4.4	0	0	0	1500	0	0	0	0	0	3	0.54	2.4	13.62
13	43. Panappakkam Tank	150.25	2256	17.53	4	0	9.97	0	1	5.99	3000	2.96	0	0	0	0	3	0.54	6.25	43.24
14	Sennankaranai Tank	125.83	1244	9.44	1	0	2.28	0	1	5.19	3200	3.15	0	0	0	0	2	0.36	4.34	24.76
	Providing Bed bar																		135	4.24
	Total	2417	24551	233.28	36	0	105	0	21	91.84	26700	20.57	0	0	0	0	35	6.3	63.94	525.15

	Package No. 4																			
			Βι	ınd		Sluic	e		We	ir	Supply C Desil		Supply C linir			nicut pairs	g Device			
SI.	Name of Tank / Anicut	Ayacut in Hectare	Length	Amt.	Re cons No	Re pair No	Amt.	Re cons No	Re pair No	Amt.	Length	Amt.	Length	Amt.	No	Amt	Measuring Device	Amt	Others (Inlet, Culvert, etc.)	Amount in Lakhs
1	Arani Tank	245.6	3565	30.47	2	2	11.1	0	2	3.71	3000	4.5	0	0	0	0	3	0.54	3.76	54.09
2	Chinnambedu Large Tank	670.6	5820	40	3	4	26	0	2	11	4600	4.5	0	0	0	0	3	0.54	12.93	94.97
3	Chinnambedu Small Tank	46.14	1385	10.3	2	0	2	0	1	2	500	1.5	0	0	0	0	1	0.18	2.11	18.09
4	Durainallur Tank	79.63	1995	16	2	0	4.1	0	1	3.3	2000	1.93	0	0	0	0	2	0.36	0.78	26.47
5	Kilmeni Tank	79.005	1630	13.82	2	0	4.72	0	2	7.55	1700	2.41	0	0	0	0	2	0.36	2.45	31.31
6	Peruncheri Tank	73.375	590	4.67	2	0	2.54	0	1	0.89	500	0	0	0	0	0	2	0.36	0.65	9.11
7	Pondavakkam Pudhu Eri	50.59	1435	12.11	2	0	3.47	0	1	0.32	500	0	0	0	0	0	2	0.36	1.32	17.58
8	Vadakkunallur Tank	81.655	1845	16.5	1	0	3.64	0	1	4.22	500	0	0	0	0	0	2	0.36	1.52	26.24
9	Vairavankuppam Tank	41.24	1675	13.93	2	0	4.36	1	0	2.65	500	0	0	0	0	0	2	0.36	1.44	22.74

10	Akkarapakkam Tank	174.28	2580	22.23	4	0	12.5	1	1	7.07	1500	0	0	0	0	0	2	0.36	2.5	44.65
11	Rallapadi Tank	66.785	1075	8.41	1	0	2.64	0	1	0.12	600	0	0	0	0	0	2	0.36	1.03	12.56
	rtanapaar rant		1070	0.11		J	2.0 .			0.12	000						_	0.00	1.00	12.00
12	Tirunilai Tank	93.635	2560	21.45	2	0	6.5	0	0	0	400	0	0	0	0	0	2	0.36	1.97	30.28
13	Puduvoyal Tank	145.35	1705	14.16	1	0	2.54	0	1	0.54	1800	2.96	0	0	0	0	2	0.36	1.8	22.36
14	Peravallur Tank	80.13			W	ork d	one un	der M	LA F	und										
	Providing Bed																			
	bar																		92	2.28
	Total	1928	27860	224.05	26	6	86.1	2	14	43.37	18100	17.8	0	0	0	0	27	4.86	34.26	412.73

			Вι	ınd		Sluic	e		We	ir	Supply C Desil		Supply C			nicut pairs	Ðu €			
SI. No.	Name of Tank / Anicut	Ayacut in Hectare	Length	Amt.	Re cons No	Re pair No	Amt.	Re cons No	Re pair No	Amt.	Length	Amt.	Length	Amt.	No	Amt	ivieasurihg Device	Amt	Others (Inlet, Culvert, etc.)	Amount in Lakhs
1	Bandikavanur Big Tank	55.105	1405	13.98	1	0	1.65	0	1	2.82	300	0	0	0	0	0	2	0.36	0.88	19.69
2	Bandikavanur Chitheri	58.49	585	5.7	1	0	1.55	0	1	0.85	500	0	0	0	0	0	1	0.18	0.6	8.88
3	Maduravasal Tank	196.53	3210	32.95	3	0	9.99	0	1	1.73	1700	2.39	0	0	0	0	2	0.36	3.29	50.71
4	Panayancheri Tank	184.31	3710	37.45	2	0	6.04	0	1	1.64	4300	6.31	0	0	0	0	2	0.36	5.5	57.3
5	Velappakkam Tank	108.82	1680	15.24	1	0	1.64	0	0	0	1100	1.44	0	0	0	0	2	0.36	2.01	20.69
6	Karani Tank	74.07	1905	18.18	2	1	3.4	0	1	1.2	2000	2.66	0	0	0	0	2	0.36	1.89	27.69
7	Mangalam Tank	42.55	1950	8.7	1	0	1.5	0	1	0.64	500	0	0	0	0	0	1	0.18	0.82	11.84
8	Nelvoy Tank	144.68	1980	19.93	1	0	1.98	0	1	0.43	1615	2.68	0	0	0	0	2	0.36	2.29	27.67
9	Paleswaram Tank	67.295	1100	9.95	2	0	3.29	0	1	4.15	500	0	0	0	0	0	2	0.36	0.77	18.52
10	Serpedu Tank	85.39	900	9.67	0	1	2.5	0	1	1.61	500	0.5	0	0	0	0	2	0.36	0.8	15.44
11	Kadanallur Tank	52.895	1200	11.84	1	0	2.33	0	1	1.07	500	0	0	0	0	0	2	0.36	3.08	18.68

	Total	1387	22713	230.75	20	2	48.7	0	10	16.14	15515	18.23	0	0	0	0	24	4.32	25.97	346.39
	Providing Bed bar																		79	2.26
13	Mukkarambakkam	171.04	803	22.49	2	0	6.76	0	0	0	1500	2.25	0	0	0	0	2	0.36	2.22	34.08
12	Amirthanallur Tank	146.04	2285	24.67	3	0	6.09	0	0	0	500	0	0	0	0	0	2	0.36	1.82	32.94

	r ackage No. o		Di	ınd		Sluic			We	ir	Supply C		Supply C			nicut				
SI. No.	Name of Tank / Anicut	Ayacut in Hectare	Length	Amt.	Re cons No	Re pair No	Amt.	Re cons No	Re pair No	Amt.	Desil Length	ting Amt.	linin	g Amt.	Re No	pairs Amt	ivieasuring Device	Amt	Others (Inlet, Culvert, etc.)	Amount in Lakhs
1	A.N.Kuppam Tank	133.44	2440	22.4	1	0	2.43	0	2	4.45	2500	2.3	0	0	0	0	1	0.18	3.19	34.95
2	Erukkuvouy Tank	764.67	1770	15.8	1	0	2.4	0	1	3.3	1500	2.25	0	0	0	0	1	0.18	2.63	26.56
3	Gummudipoondi Hissa Large Tank	501.22	3750	27.87	2	0	4.62	0	2	5.88	6000	5.8	0	0	0	0	2	0.36	2.2	46.73
4	Gummidipoondi Perumanjeri	80.45	700	7.8	1	0	1.89	0	1	1.83	800	0.8	0	0	0	0	1	0.18	1.13	13.63
5	Kannalur Pudhu Eri	67.815	1920	14.74	1	0	2.14	0	1	1.95	1000	2	0	0	0	0	1	0.18	0.53	21.54
6	Kankambakkam Tank	40.5	1100	10.65	2	0	3.86	0	1	3.42			0	0	0	0	1	0.18	0.97	19.08
7	Kollur Tank	42.11	1300	11.1	1	0	1.95	0	1	2.44			0	0	0	0	1	0.18	0	15.67
8	Kilikkodi Tank	204.98	2480	22.32	1	0	1.95	0	1	4.89			0	0	0	0	1	0.18	3.61	32.95
9	Kilmudalambedu Tank	210.07	3800	28.42	2	0	4.23	0	1	7.28	500	1.8	0	0	0	0	2	0.36	5.58	47.67
10	Panpakkam Large Tank	139.81	2740	23.21	1	0	2.28	0	1	8.24	1200	0.95	0	0	0	0	2	0.36	2.64	37.68
11	Panpakkam Small Tank	45	1000	9.2	1	0	1.98	0	1	3.35			0	0	0	0	1	0.18	1.48	16.19
12	Peruvoyal Tank	123	2330	19.88	1	0	2.23	0	1	5.48			0	0	0	0	1	0.18	4.05	31.82

13	Peruvoyal Putheri	66.07	1580	12.8	1	0	1.88	0	1	3.48			0	0	0	0	1	0.18	2.95	21.29
14	Melmudalambedu Tank	203			Work	( don	e Unde	r Part	i II Sc	heme								0	0	0
15	Palavakkam Tank	185.75			W	ork d	one un	der M	LA F	und							0	0	0	
16	A.N. KUPPAM ANICUT			16000 10.2											1	66		0	2	78.65
	Providing Bed bar																	143	5.00	
	Total	2808	26910	226.19	16	0	33.8	0	15	55.99	29500	26.1	0	0	1	66	16	2.88	32.96	449.41

	r ackage No. 1																			
			Bu	Bund		Sluic	e		We	ir	Supply C Desil		Supply C			icut pairs	g Device			
SI. No.	Name of Tank / Anicut	Ayacut in Hectare	Length	Amt.	Re cons No	Re pair No	Amt.	Re cons No	Re pair No	Amt.	Length	Amt.	Length	Amt.	No	Amt	Measuring	Amt	Others (Inlet, Culvert, etc.)	Amount in Lakhs
1	Athupakkam Large Tank		670	6.2	2	0	3.98	0	1	1.48			0	0	0	0	2	0.36	0.96	12.98
2	Authupakkam Kannaputheri Small	175.96	930	7.31	1	0	1.88	0	2	6.57	1500	0	0	0	0	0	1	0.18	1.45	17.39
3	Ayanallur Large Tank	258.91	3480	31.94	2	0	5.06	0	3	7.44	1000	1.97	0	0	0	0	2	0.36	2.85	49.62
4	Ayanallur Small Tank	157.41	1460	14.71	1	0	3.94	0	1	2.66	1000	1.51	0	0	0	0	1	0.18	1.71	24.71
5	Chinnasoliambakkam Ochan Thangal	83.585	900	8.33	2	0	3.89	0	1	4.42	3000	3.83	0	0	0	0	1	0.18	2.9	23.55
6	Kuruviagaram Tank	272.66	2190	18.64	3	0	6.16	0	1	5.87	2000	3	0	0	0	0	2	0.36	5.17	39.2
7	Melakalani Hissa Katteri	198.52	1830	16.45	2	0	5.68	0	1	3.87	2500	2.4	0	0	0	0	2	0.36	2.6	31.36
8	Rettambedu Tank	215.16	3340	28.2	1	0	1.88	0	1	3.48	1200	1	0	0	0	0	2	0.36	2.89	37.81
9	Palaya Gummudi- poondi Thamarai	0	1140	12.72	1	0	3.36	0	1	2.54	1000	1.9	0	0	0	0	2	0.36	1.24	22.12
10	Sennavaram Tank	51.685	800	7.14	1	0	2.42	0	1	3.5		0	0	0	0	0	1	0.18	0.89	14.13

	Thervali																			
	Kuttankulam																			
	Thangal &																			
11	Thamarai	46.365	1475	11.45	1	0	1.84	0	1	0.51		0	0	0	0	0	2	0.36	1.53	15.69
	\/																			
12	Vazhudalambudu Large & Small Tank	83.185	820	10.11	1	0	2.19	0	1	4.25		0	0	0	0	0	2	0.36	3	19.91
	Paranambedu																			
13	Tank	98.23	1790	14.6	1	0	2.35	0	1	2.79		0	0	0	0	0	2	0.36	1.22	21.32
14	Sombattu Tank	463.37	3200	23.1	2	0	3.8	0	2	7.33		0	0	0	0	0	2	0.36	3.02	37.61
	Enadimelpakkam																			
15	Tank	153.65	1490	12.87	2	0	6.09	0	2	10.81		0	0	0	0	0	2	0.36	3.86	33.99
	Providing Bed bar																		61	1.97
-																			_	
	Total	2259	25515	223.77	23	0	54.5	0	20	67.52	13200	15.61	0	0	0	0	26	4.68	35.29	403.36

	r ackage No. 1																			
			Bu	Bund		Sluic	e		We	ir	Supply C Desil		Supply C			icut pairs	g Device			
SI. No.	Name of Tank / Anicut	Ayacut in Hectare	Length	Amt.	Re cons No	Re pair No	Amt.	Re cons No	Re pair No	Amt.	Length	Amt.	Length	Amt.	No	Amt	Measuring	Amt	Others (Inlet, Culvert, etc.)	Amount in Lakhs
1	Athupakkam Large Tank		670	6.2	2	0	3.98	0	1	1.48			0	0	0	0	2	0.36	0.96	12.98
2	Authupakkam Kannaputheri Small	175.96	930	7.31	1	0	1.88	0	2	6.57	1500	0	0	0	0	0	1	0.18	1.45	17.39
3	Ayanallur Large Tank	258.91	3480	31.94	2	0	5.06	0	3	7.44	1000	1.97	0	0	0	0	2	0.36	2.85	49.62
4	Ayanallur Small Tank	157.41	1460	14.71	1	0	3.94	0	1	2.66	1000	1.51	0	0	0	0	1	0.18	1.71	24.71
5	Chinnasoliambakkam Ochan Thangal	83.585	900	8.33	2	0	3.89	0	1	4.42	3000	3.83	0	0	0	0	1	0.18	2.9	23.55
6	Kuruviagaram Tank	272.66	2190	18.64	3	0	6.16	0	1	5.87	2000	3	0	0	0	0	2	0.36	5.17	39.2
7	Melakalani Hissa Katteri	198.52	1830	16.45	2	0	5.68	0	1	3.87	2500	2.4	0	0	0	0	2	0.36	2.6	31.36
8	Rettambedu Tank	215.16	3340	28.2	1	0	1.88	0	1	3.48	1200	1	0	0	0	0	2	0.36	2.89	37.81
9	Palaya Gummudi- poondi Thamarai	0	1140	12.72	1	0	3.36	0	1	2.54	1000	1.9	0	0	0	0	2	0.36	1.24	22.12
10	Sennavaram Tank	51.685	800	7.14	1	0	2.42	0	1	3.5		0	0	0	0	0	1	0.18	0.89	14.13

	Thervali																			
	Kuttankulam																			
	Thangal &																			
11	Thamarai	46.365	1475	11.45	1	0	1.84	0	1	0.51		0	0	0	0	0	2	0.36	1.53	15.69
	W -last tastatas																			
12	Vazhudalambudu Large & Small Tank	83.185	820	10.11	1	0	2.19	0	1	4.25		0	0	0	0	0	2	0.36	3	19.91
	Paranambedu																			
13	Tank	98.23	1790	14.6	1	0	2.35	0	1	2.79		0	0	0	0	0	2	0.36	1.22	21.32
14	Sombattu Tank	463.37	3200	23.1	2	0	3.8	0	2	7.33		0	0	0	0	0	2	0.36	3.02	37.61
	Enadimelpakkam																			
15	Tank	153.65	1490	12.87	2	0	6.09	0	2	10.81		0	0	0	0	0	2	0.36	3.86	33.99
	Providing Bed bar																		61	1.97
-								_					_	_					_	
	Total	2259	25515	223.77	23	0	54.5	0	20	67.52	13200	15.61	0	0	0	0	26	4.68	35.29	403.36

	Package No. 6																			
			Bu	ınd		Sluic	e		Wei	ir	Supply C Desil		Supply C linir			nicut pairs	g Device			
SI. No.	Name of Tank / Anicut	Ayacut in Hectare	Length	Amt.	Re cons No	Re pair No	Amt.	Re cons No	Re pair No	Amt.	Length	Amt.	Length	Amt.	No	Amt	Measuring	Amt	Others (Inlet, Culvert, etc.)	Amount in Lakhs
1	Aladu Periathangal	62.32	1030	9.28	2	0	3.86	0	1	7.83	500	0	0	0	0	0	2	0.32	0.83	22.12
2	Erisivan Tank	41.2	775	6.79	4	0	0.97	0	1	0.46	2000	3.8	0	0	0	0	2	0.32	1.34	13.68
3	Lakshmipuram Tank	40.135	720	6.83	4	0	7.12	0	1	3.3	1500	0	0	0	0	0	2	0.32	0.32	17.89
4	Kummangalam Tank	96.085	2830	26.24	3	0	9.83	0	1	4.79	3000	0	0	0	0	0	2	0.32	3.13	44.31
5	Manopuram Tank	50.18	910	8.36	3	0	5	0	1	3.3	1500	0	0	0	0	0	2	0.32	0.97	17.95
6	Kumara sirulapakkam	129.4	2335	16.68	4	0	7.32	0	3	5.45	1800	1.65	0	0	0	0	2	0.32	10.77	42.19
7	Perumbedu	318.44	4300	37.48	4	0	2.73	0	2	1.45	5000	7.16	0	0	0	0	2	0.32	3.28	52.42
8	Asanabudur	99.79	3885	34.48	4		1.21	0	2	2.9	2000	0	0	0	0	0	2	0.32	9.49	48.4
9	Eliambedu Tank	97.055	3020	29.24	3		6.73	0	1	4.69	2000	0	0	0	0	0	2	0.32	1.46	42.44
10	Guduvancheri Hissa Tank	136.63	2940	24.14	6		10.2	0	2	8.28	1000	1.07	0	0	0	0	2	0.32	5.71	49.73
11	Kattavoor Hissa Tank	314.85	3860	34.51	6		10.6	0	1	3.95	1250	1.74	0	0	0	0	2	0.32	2.33	53.4
12	Thadaperumba- kkam Tank	208.41			Worl	k don	e unde	r Part	II Sc	heme										0

13	Aladu Tank	113.31			Work	( don	e unde	r Part	II Sc	heme										0
14	LAKSHMIPURAM ANICUT										4600	4.77			1	0			0	4.77
	Providing Bed																			
	bar																		123	3.61
	Total	1708	26605	234.03	43	0	65.5	0	16	46.4	26150	20.19	0	0	1	0	22	3.52	39.63	412.91

	Package No. 9																			
			Βι	ınd		Sluic	e		We	ir	Supply C Desil		Supply C linir			icut pairs	g Device			
SI. No.	Name of Tank / Anicut	Ayacut in Hectare	Length	Amt.	Re cons No	Re pair No	Amt.	Re cons No	Re pair No	Amt.	Length	Amt.	Length	Amt.	No	Amt	Measuring	Amt	Others (Inlet, Culvert, etc.)	Amount in Lakhs
1	Onbakkam Tank	79.13	1570	13.79	4	0	5.41	0	2	1.14			0	0	0	0	2	0.32	1.39	22.05
2	Sitrarusur Tank	43.8	1530	11.15	1	0	2	0	1	0.66			0	0	0	0	2	0.32	0.85	14.98
3	Thiruppalaivanam Tank	152.63	2615	23.8	4	0	5.6	0	3	0.9	1500	1.75	0	0	0	0	2	0.32	2.45	34.82
4	Vembedu Tank	73.61	2735	24.62	4	0	0	0	1	0.26	2000	1.42	0	0	0	0	2	0.32	1.75	28.37
5	Vidathandalam Tank	65.97	2100	16.99	4	0	5.78	0	1	1.46	500	0	0	0	0	0	2	0.32	2.19	26.74
6	Applavaram Tank	53.125	1555	14.92	2	0	4	0	2	0	1500	0	0	0	0	0	2	0.32	1.3	20.54
7	Andavoyal Tank	49.475	2635	25.43	3	0	5.69	0	2	6.35	1200	0	0	0	0	0	2	0.32	2.34	40.13
8	Arasur Tank	91.315	4590	34.16	3	0	2.05	0	1	0.31	1700	0	0	0	0	0	2	0.32	0.15	36.99
9	Medur Large Tank		6875	67.3	8	0	19.5	0	2	7.19	10000	7.94	0	0	0	0	2	0.32	4.98	107.27
10	Medur Krishnan Thangal	811.82	770	6.56	2	0	1.66	0	1	0		_	0	0	0	0	2	0.32	0.63	9.17
	Providing Bed bar																		93	3
	Total	1421	26975	238.72	35	0	51.7	0	16	18.27	18400	11.11	0	0	0	0	20	3.2	18.03	344.06

			Вι	ınd		Sluic	е		Wei	r	Supply C Desil		Supply C			nicut pairs	g Device			
SI. No.	Name of Tank / Anicut	Ayacut in Hectare	Length	Amt.	Re cons No	Re pair No	Amt.	Re cons No	Re pair No	Amt.	Length	Amt.	Length	Amt.	No	Amt	Measuring	Amt	Others (Inlet, Culvert, etc.)	Amount in Lakhs
1	Annamalaicheri Large Tank		3785	27.01	1	0	1.84	0	1	0.29	0	0	0	0	0	0	3	0.48	1.12	30.74
2	Annamalaicheri Small Tank	121.38	945	7.66	2	0	1.68	0	1	0.12	500	0	0	0	0	0	1	0.16	1.12	10.74
3	Avurivakkam Tank	41.025	2865	21.08	3	0	2.23	0	1	3.77	1000	0	0	0	0	0	2	0.32	2.19	29.59
4	Kanchivoyal Tank	44.855	1170	8.97	3	0	4.46	0	1	0	2000	2.19	0	0	0	0	2	0.32	1.14	17.08
5	Kolur Small Tank	127.48	2805	22.8	4	0	3.93	0	1	0.16	500	0	0	0	0	0	1	0.16	2.9	29.95
6	Kolur Large Tank	268.61	3320	24.42	6	0	7.04	0	1	0	1000	1.82	0	0	0	0	3	0.48	3.62	37.38
7	Poovami Large Tank		2805	18.13	2	0	2.37	0	1	0	3000	0	0	0	0	0	2	0.32	2.29	23.11
8	Poovami Small Tank	135.54	1005	7.49	0	0	0	0	0	0	500	0	0	0	0	0	1	0.16	1.51	9.16
9	Pakkam Large Tank	84.985	2560	19.44	2	0	3.27	0	1	0.5	1000	0	0	0	0	0	2	0.32	1.21	24.74
10	Sirulapakkam Large Tank	129.41	3020	23.86	4	0	4.54	0	1	0	2000	0	0	0	0	0	2	0.32	0.75	29.47

11	Sirulapakkam Small Tank		430	5.57	2	0	1.71	0	1	0	500	0	0	0	0	0	2	0.32	0.77	8.37
12	Avoor Large Tank	283.29	4835	34.22	6	0	4.93	0	1	0	2500	0	0	0	0	0	3	0.48	4.84	44.47
13	Avoor Chittheri	30.76	610	4.89	2	0	2.74	0	1	2.68	500	0	0	0	0	0	2	0.32	0.63	11.26
	Providing Bed bar																		81	2.39
	Total	1267	30155	225.54	37	0	40.7	0	12	7.52	15000	4.01	0	0	0	0	26	4.16	24.09	308.45

			Ви	ınd		Sluic	e		We	ir	Supply C Desil		Supply C			nicut pairs	g Device			
SI. No.	Name of Tank / Anicut	Ayacut in Hectare	Length	Amt.	Re cons No	Re pair No	Amt.	Re cons No	Re pair No	Amt.	Length	Amt.	Length	Amt.	No	Amt	Measuring Device	Amt	Others (Inlet, Culvert, etc.)	Amount in Lakhs
1	lluppakkam Tank	96.38	2350	19.71	2	0	9.47	0	0	0	1300	0	0	0	0	0	2	0.32	2.14	31.64
2	Kanganimedu Tank	40.275	1250	11.1	1	0	2.52	1	0	5.72	500	0	0	0	0	0	2	0.32	1	20.66
3	Kudinelvoyal Tank	62.325	2775	23.52	1	1	2.33	0	1	0.97	3000	5.22	0	0	0	0	2	0.32	2.09	34.45
4	Kumarancheri Tank	66.115	2670	22.26	1	0	2.1	2	0	6.53	1500	5.81	0	0	0	0	2	0.32	1.46	38.48
5	Panappakkam Tank	99.39	3105	26.8	2	0	4.36	0	1	0.5	1500	6.87	0	0	0	0	2	0.32	1.22	40.07
6	Periaveppathur Large Tank		2410	19.36	3	0	4.81	1	1	4.33	1500	2.73	0	0	0	0	2	0.32	1.64	33.19
7	Periaveppathur Thangal	138.5	2010	18.71	3	0	6.26	0	1	3.29	1500	0	0	0	0	0	2	0.32	1.35	29.93
8	Periyakarumbur Hissa Tank	202.67	4225	28.84	3	2	7.43	1	0	5.08	5000	0	0	0	0	0	2	0.32	4.27	45.94
9	Periaykarumbur Small Tank	44.32	715	6.78	0	0	0	0	0	0	500	0	0	0	0	0	2	0.32	0.53	7.63
10	Seliambedu Aleri	71.625	1555	12.46	0	2	1.94	0	1	0.1	500	0	0	0	0	0	2	0.32	1.2	16.02
11	Seganyam Large Tank	166.19	2575	21	2	1	6.39	1	0	6.12	3000	2.25	0	0	0	0	2	0.32	1.53	37.61

12	Seganyam Small Tank		1975	8.32	0	0	0	0	0	0	600	0	0	0	0	0	2	0.32	0.63	9.27
13	Umippedu Tank	88.02	1495	12.65	2	0	4.7	0	1	0	1000	0	0	0	0	0	2	0.32	1.66	19.33
14	Keerapakkam Tank	67.58			W	ork o	done ur	nder N	IABA	RD										0
15	Kallur Tank	182.51			W	ork o	done ur	nder N	IABA	RD										0
16	Uppunelvoyal Tank	118.57			W	ork o	done ur	nder N	IABA	RD										0
17	Pallipalayam Tank	91.86			W	ork o	done ur	nder N	IABA	RD										0
	Providing Bed bar						_							_				_	108	3.1
	Total	1536	29110	231.51	20	6	52.3	6	6	32.64	21400	22.88	0	0	0	0	26	4.16	20.72	367.32

	Package No. 12																			
			Вι	ınd	,	Sluic	e		We	ir	Supply ( Desil	Channel ting	Supply C			nicut pairs	Measuring Device			
SI. No.	Name of Tank / Anicut	Ayacut in Hectare	Length	Amt.	Re cons No	Re pair No	Amt.	Re cons No	Re pair No	Amt.	Length	Amt.	Length	Amt.	No	Amt	Measurin	Amt	Others (Inlet, Culvert, etc.)	Amount in Lakhs
1	Annupampattu Thangal	234.67	1150	12.71	1	0	1.76	1	0	3.7	1050	7.05	0	0	0	0	2	0.32	0.93	26.47
2	Thangalperumbulam Tank	195.74	2780	30.06	2	0	3.98	1	0	5.06		0	0	0	0	0	2	0.32	2.46	41.88
3	Vannipakkam Large Tank		6455	32.13	0	0	0	0	0	0	1350	0	0	0	0	0	2	0.32	1.99	34.44
4	Vannipakkam Small Tank	200.89	950	9.89	1	0	1.98	0	0	0	1250	0	0	0	0	0	2	0.32	1.06	13.25
5	Vellur Amman Eri	199.34	1640	18.93	2	0	3.85	1	0	5.36	1250	4.64	0	0	0	0	2	0.32	2.32	35.42
6	Vellur Palla Eri	53.825	3040	34.66	2	0	4.37	1	0	10.06	1250	5.6	0	0	0	0	2	0.32	3	58.01
7	Devadhanam Tank	273.55	2355	23.48	2	0	5.37	1	0	15.01	1300	2.84	0	0	0	0	2	0.32	2.64	49.66
8	Atherayamangalam Tank	122.6	1625	18.72	1	0	1.99	0	0	0	1300	0	0	0	0	0	2	0.32	1.57	22.6
9	Elavambedu Tank	262.32	1370	16.09	2	0	3.63	1	0	4.53	2000	0	0	0	0	0	2	0.32	1.46	26.03
10	Prelayambakkam Tank	196.46	2800	28.36	2	0	5.18	0	0	0	2950	0	0	0	0	0	2	0.32	2.77	36.63

11	Kadapakkam Large			I	W	ork c	lone ur	ider N	IABA	RD										
12	Kadapakkam Small Tank	107.4	1875	18.54	1	0	1.94	1	0	4.28		0	0	0	0	0	2	0.32	3.45	28.53
13	Sirupalverkadu Seepaneri		2105	19.4	0	0	0	1	0	6.16			0	0	0	0	2	0.32	3.12	29
14	Sirupalverkadu Araneri	56.875	900	10.57	1	0	1.93	0	0	0	3050	0	0	0	0	0	2	0.32	0.93	13.75
15	Vanjivakkam Large & Small	224.17	6445	71.9	2	0	4.98	1	0	5.18	3050	7.45	0	0	0	0	2	0.32	6.27	96.1
	Providing Bed bar				·			·											66	2.31
	Total	2128	35490	345.44	19	0	41	9	0	59.34	19800	27.58	0	0	0	0	28	4.48	33.97	514.08

# Insfrastructure - ABSTRACT

(Amount in Lakhs)

		Bui			Sluic			Weir		Sup <sub>l</sub> Chan Desil	nel	Supp Channel			nicut epairs		Measuring Device	Others	bed bar	
Name of Package	Ayacut in Hectare	Length	Amt.	Recon No	Repair No	Amt.	Recon No	Repair No	Amt.	Length	Amt.	Length	Amt.	No	Amt	No	Amt	(Inlet, Culvert, etc.)	Amt	Amount in Lakhs
Package No. 1	1574.265	22063	195.42	24	0	73.74	0	17	61.52	22500	26.11	0	0	0	0	17	3.06	17.72	3.73	381.30
Package No. 2	1885.55	18469	149.06	32	0	99.31	0	16	71.98	29800	42.61	900	48	0	0	32	5.76	35.04	5.95	457.71
Package No. 3	2417.37	24551	233.28	36	0	104.98	0	21	91.84	26700	20.57	0	0	0	0	35	6.3	63.94	4.24	525.15
Package No. 4	1928.055	27860	224.05	26	6	86.11	2	14	43.37	18100	17.8	0	0	0	0	27	4.86	34.26	2.28	412.73
Package No. 5	1387.2	22713	230.75	20	2	48.72	0	10	16.14	15515	18.23	0	0	0	0	24	4.32	25.97	2.26	346.39
Package No. 6	2807.87	26910	226.19	16	0	33.84	0	15	55.99	29500	26.1	0	0	1	66.45	16	2.88	32.96	5.00	449.41
Package No. 7	2258.66	25515	223.77	23	0	54.52	0	20	67.52	13200	15.61	0	0	0	0	26	4.68	35.29	1.97	403.36
Package No. 8	1707.805	26605	234.03	43	0	65.53	0	16	46.4	26150	20.19	0	0	1	0	22	3.52	39.63	3.61	412.91
Package No. 9	1420.87	26975	238.72	35	0	51.73	0	16	18.27	18400	11.11	0	0	0	0	20	3.2	18.03	3.00	344.06
Package No: 10	1267.33	30155	225.54	37	0	40.74	0	12	7.52	15000	4.01	0	0	0	0	26	4.16	24.09	2.39	308.45
Package No: 11	1536.325	29110	231.51	20	6	52.31	6	6	32.64	21400	22.88	0	0	0	0	26	4.16	20.72	3.10	367.32
Package No: 12	2127.815	35490	345.44	19	0	40.96	9	0	59.34	19800	27.58	0	0	0	0	28	4.48	33.97	2.31	514.08
Total	22319.115	316416	2757.8	331	14	752.49	17	163	572.5	256065	252.8	900	48	2	66.45	299	51.4	381.62	39.84	4922.87

# **B. WRO COST TABLE**

Sl. No	Description of work	Quantity	Amount in Lakhs	Remarks
I. Tank	<b>Component</b>			
1	Strengthening of Tank Bund	<b>316. 416</b> KM	2757.76	
2	Reconstruction of Tank Sluice	332 Nos	750.5	
3	Repairs to Tank Sluice	15 Nos	. 752.5	
4	Reconstruction of Tank Weir	17 Nos		
5	Repairs to Tank Weir	161 nos	572.5	
6	Desilting of Supply Channels	<b>256. 06</b> Km	252.80	
7	Lining of Supply Channels	0.900 KM	48.00	
	Demarcation of Boundaries &			
8	Encroachment eviction, Others(	158 Nos	381.60	
	Inlets,outlets,culverts etc)			
9	Repairs to Anicuts	2 Nos	66.50	
10	Measuring Devices	299Nos	51.40	
11	Providing Bed Bar		39.84	
	Total		4922.87	
II. Non	Tank Component		Nil	
	Environment Cell		18.50	
	Ground Water			
	Total		4941.37	

1). Tank component

= 4941.37 lakhs

2). Non-Tank component

= 0 lakhs

Total = 4941.37 Lakhs

# C. ( PHYSICAL AND FINANCIAL PROGRAM )

SI.	Description	I Ye	ar	II Ye	ear	Total			
No		Quantity	Amount in Lakhs	Quantity	Amount in Lakhs	Quant	tity	Amount in Lakhs	
1	Anicuts								
а	Repairs to	1 No	12.00	1 No	60.20	2	Nos	66.50	
	Anicuts								
2	Tanks								
a	Strengthening of Tank Bund	126.00Km	936.00	190.416Km	1821.76	316.416	KM	2757.76	
b	Recostruction of sluices	143 Nos	331.00	189 Nos	421.50	332	Nos	752.50	
c	Repairs to sluices	7 Nos	331.00	8 Nos	421.30	15	Nos	732.30	
d	Reconstruction of weir	4 Nos	271.00	13Nos	301.50	17	Nos	572.50	
e	Repairs to weir	79 Nos	271.00	82 Nos	301.30	161	Nos	372.30	
f	Desilting of supply channel	100 Km	114.00	156.06Km	138.80	256.06	KM	252.80	
g	Lining the Supply Channel	0.500 Km	26.60	0.400 Km	21.40	0.900	KM	48.00	
h	Demarcation of boundaries Demarcation of Boundaries & Encroachment eviction, Others( Inlets,outlets,culv erts etc)	42%	160.30	58%	221.30	158	Nos	381.60	
10	Measuring Devices	45%	23.00	55%	28.40	299	Nos	51.40	
11	Providing Bed Bar	45%	18.00	55%	21.84			39.84	
	Total		1892.00		3030.87			4922.87	

# **ARANIYAR SUB BASIN – PACKAGE ABSTRACT**

SI.No.	Package	Amount in Lakhs
1	Package No.1	381.30
2	Package No.2	457.71
3	Package No.3	525.15
4	Package No.4	412.73
5	Package No.5	346.39
6	Package No.6	449.41
7	Package No.7	403.36
8	Package No.8	412.91
9	Package No.9	344.06
10	Package No.10	308.45
11	Package No.11	367.32
12	Package No.12	514.08
	Provision for Environment cell	18.50
	Total	4941.37

SI.No	Name of Tank	Amount in Rs
1	Ammambakkam Tank	1527065
2	Ammambakkam ChellammaTank	1547250
3	Avicheri Chitteri	1487359
4	Seethanjeri Tank	1852786
5	Chellama Kandigai Kanigalagunta	1100253
6	Gunipalayam Pedda Cheruvu	2431056
7	Gunipalayam East Tank	1817461
8	Pennalurpet Chianna Cheruvu	516373
9	Pennalurpet Big Tank	2223690
10	Srinivasapuram Kasturi Naidu gunta	1120034
11	Srinivasapuram Pudueri	1480431
12	Puduchery Tank	2380365
13	Athilivakkam Tank & Perumal odai	1786646
14	Mambakkam Tank	2554893
15	Kalavai Tank	1363566
16	Perittivakkam Large & Small	2084452
17	Katchur Netteri	3888926
18	Mamandur Kottavakkam Tank	1156985
19	Pondavakkam Moongani Thangal	890503
20	Velagapuram Big Tank	2706346
21	Velagapuram Nagaleri	1534603
22	Providing Measuring Device	306000
23	Providing Bed Bar	373481
	Total	38130000

SI.No	Name of Tank	Amount in Rs
1	Suruttapalli Anicut	5543842
2	Lachivakkam Tank	3603380
3	Perandur Tank	4625404
4	Sengiagaram Tank	1765606
5	Sengiagaram Odai Thangal	1127029
6	Sengiagaram Singilikuppam	1443495
7	Uthukottai Hissa Tank	4823869
8	Kakkavakkam Hissa Tank	5521609
9	Sulaimeni Thodapatheri	1741839
10	Sengarai Hissa Tank	4339862
11	Sengarai Ammaneri Tank	838493
12	Sengarai Ayyaneri	1430688
13	Palavakkam Hissa Tank	5703598
14	Sirunai Erakulam Tank	761062
15	Palavakkam Kuppam Thangal	1330369
16	Providing Measuring Device	576000
	Providing Bed Bar	595687
	Total	45771000

SI.No	Name of Tank	Amount in Rs
1	82. Panapakkam Tank	4462515
2	Alapakkam Tank	2151635
3	Enambakkam Tank	3370779
4	Kalpattu Tank	3722136
5	Malandur Tank	2951549
6	82. Panappakkam Chitteri	4170143
7	Vadamadurai Tank	6297113
8	Ariyapakkam Tank	2084993
9	Athupakkam Tank	5285082
10	Kannigaiper Tank	8947732
11	Manjankaranai Small Tank	1307823
12	43. Panappakkam Tank	4270589
13	Sennankaranai Tank	2439599
14	Providing Measuring Device	630000
	Providing Bed Bar	424065
	Total	52515000

SI.No	Name Of Tank	Amount in Rs
1	Arani Tank	5350338
2	Chinnambedu Large Tank	9443207
3	Chinnambedu Small Tank	1791632
4	Durainallur Tank	2611928
5	Kilmeni Tank	3095431
6	Peruncheri Tank	874984
7	Pondavakkam Pudhu Eri	1722188
8	Vadakkunallur Tank	2588612
9	Vairavankuppam Tank	2238921
10	Akkarapakkam Tank	4429697
11	Rallapadi Tank	1220208
12	Tirunilai Tank	2991681
13	Puduvoyal Tank	2200613
14	Flow measuring Devices	486000
	Providing Bed Bar	228367
	Total	41273000

Sl.No	Name Of Tank	Amount in Rs
1	Bandikavanur Big Tank	1968850
2	Bandikavanur Chitheri	868798
3	Maduravasal Tank	5035708
4	Panayancheri Tank	5693935
5	Velappakkam Tank	2033273
6	Karani Tank	2733505
7	Mangalam Tank	1165003
8	Nelvoy Tank	2731178
9	Paleswaram Tank	1815111
10	Serpedu Tank	1508542
11	Kadanallur Tank	1832750
12	Amirthanallur Tank	3257922
13	Mukkarambakkam	3372740
14	Flow Measuring devices	396000
	Providing Bed Bar	226838
	Total	34639000

SI.No	Name of Tank	Amount in Rs
1	A.N. Kuppam Tank	3477000
2	Erukkuvoy Hissa Tank	2638000
3	Gummudipoondi Hissa Large Tank	4637000
4	Gummudipoondi Perumanjeri Tank	1345000
5	Kannalur Pudu Eri	2136000
6	Kilmudalambedu Tank	4731000
7	Panpakkam Large Tank	3732000
8	Panpakkam Small Tank	1601000
9	Peruvoyal Tank	3164000
10	Peruvoyal Putheri	2111000
11	Kanakambakkam Tank	1890000
12	Kollur Tank	1549000
13	Kilikodi Tank	3277000
14	A.N. Kuppam Anicut	7865000
15	Measuring device	288000
	Providing Bed Bar	500357
	Total	44941000

SI.No	Name of Tank	Amount in Rs
1	Athupakkam Large Tank	1261705
2	Authupakkam Kannaputheri Small Tank	1720410
3	Ayanallur Large Tank	4926518
4	Ayanallur Small Tank	2453371
5	Chinnasoliambakkam Ochan Thangal	2337823
6	Kuruviagaram Tank	3884551
7	Melakalani Hissa Katteri	3098524
8	Rettanbedu Tank	3745288
9	Palaya Gummudipoondi Thamarai	2175160
10	Sennavaram Tank	1395016
11	Thervali Kuttankulam Thangal & Thamarai	1532789
12	Vazhudalambudu Large & Small Tank	1955144
13	Paranambedu Tank	2095993
14	Sombattu Tank	3725694
15	Enadimelpakkam Tank	3363784
16	Flow Measuring devices	468000
	Providing Bed Bar	196978
	Total	40336000

SI.No	Name of Tank	Amount in Rs
1	Aladu Periya Thangal Tank	2178622
2	Erisivan Tank	1335091
3	Lakshmipuram Tank	1757061
4	Kummangalam Tank	4397942
5	Manopuram Tank	1763240
6	Kumarasirulapakkam Tank	4186619
7	Perumbedu Tank	5207987
8	Asanabudur Tank	4808320
9	Eliambedu Tank	4211527
10	Guduvancheri Tank	4940924
11	Kattavur Tank	5307402
12	Lakshmipuram Anicut	477555
13	Flow Measuring devices	357797
	Providing Bed Bar	361476
	Total	41291000

SI.No	Name of Tank	Amount in Rs
1	Onbakkam Tank	2173280
2	Sitrasur Tank	1465484
3	Thiruppalaivanam Tank	3449781
4	Vembedu Tank	2805195
5	Vidathandalam Tank	2641711
6	Appalavaram Tank	2022003
7	Andavoyal Tank	3980035
8	Arasur Tank	3666967
9	Medur Large Tank	10665532
10	Medur Krishnan Thangal Tank	884187
11	Flow Measuring devices	352100
	Providing Bed Bar	300311
	Total	34406000

SI.No	Name of Tank	Amount in Rs
1	Annamalaicheri Large Tank	3025703
2	Annamalaicheri Small Tank	1058138
3	Avurivakkam Tank	2926693
4	Kanchivoyal Tank	1675629
5	Kolur Small Tank	2978841
6	Kolur Large Tank	3689985
7	Poovami Large Tank	2279978
8	Poovami Small Tank	900192
9	Pakkam Large Tank	2442446
10	Sirulapakkam Large Tank	2915078
11	Sirulapakkam Small Tank	805395
12	Avur large Tank	4399099
13	Avur Chitheri	1093194
14	Flow Measuring devices	416370
	Providing Bed Bar	239703
	Total	30845000

SI.No	Name of Tank	Amount in Rs
1	Ilupakkam Tank	3132627
2	Kanganimedu Tank	2033929
3	Kudinelvoyal Tank	3412877
4	Kumarancheri Tank	3815715
5	Panapakkam Tank	3974825
6	Periyavepathur Large Tank	3287290
7	Periyavepathur Thangal Tank	2961027
8	Periyakarumbur Hissa Tank	4562144
9	Periyakarumbur Small Tank	731615
10	Seliambedu Aleri	1570076
11	Seganyam Large Tank	3728887
12	Seganyam Small Tank	895285
13	Umippedu Tank	1900455
14	Flow Measuring devices	416199
	Providing Bed Bar	310108
	Total	36732000

SI.No	Name of Tank	Amount in Rs
1	Annupampattu Thangal	2614807
2	Thangalperumbulam Tank	4157082
3	Vannipakkam Large Tank	3413440
4	Vannipakkam Small Tank	1292905
5	Vellur Amman Eri	3509921
6	Vellur Palla Eri	5768429
7	Devadhanam Tank	4934296
8	Atherayamangalam Tank	2227802
9	Elavambedu Tank	2570562
10	Prelayambakkam Tank	3630305
11	Kadapakkam Small Tank	2821297
12	Sirupalverkadu Seepaneri	2867813
13	Sirupalverkadu Araneri	1342801
14	Vanjivakkam Tank	9577158
15	Flow Measuring devices	448595
	Providing Bed Bar	230934
	Total	51408000

# TANK DETAILS WITH FREE BOARD PROVIDED

NAME OF SUB BASIN : ARANIYAR

		MAXIMUM	FREE B	OARD	LENGTH	
SL.NO.	NAME OF THE TANK	HEIGHT OF BUND	PROVIDED PREVIOUSLY	PROVIDED NOW	LENGTH OF BUND	
1	Ammambakkam	3.50	0.90	1.50	760	
2	Ammambakkam Chellamma	2.70	1.00	1.50	750	
3	Avicheri Chitheri	2.60	1.20	1.50	700	
4	Chellamma Kandigai Kanigala Kunda	2.50	1.10	1.50	690	
5	Gunipalayam Peddha Cheruvu	3.00	0.90	1.50	1067	
6	Gunipalayam East	2.90	1.00	1.50	1000	
7	Seethanjeri	3.10	1.20	1.50	735	
8	Pennalurpettai Chinna Cheruvu	1.80	0.90	1.50	1100	
9	Pennalurpettai Big	3.10	1.00	1.50	712	
10	Pudhucheri Tank	3.50	1.10	1.50	1707	
11	Srinivasapuram Kasthuri Naidukunda	2.50	1.00	1.50	512	
12	Srinivasapuram Putheri	2.20	0.90	1.50	700	
13	Athilivakkam Tank	2.90	1.20	1.50	914	
13	Perumal Odai	1.80	0.90	1.50	915	
14	Mamandur Kottavakkam Tank	2.60	1.00	1.50	700	
15	Mambakkam Tank	3.70	1.10	1.50	1890	
16	Kalavai Tank	2.90	1.00	1.50	470	
17	Peritivakkam Large & Small Tank	3.15	0.90	1.50	1640	
18	Katchur Natteri	2.70	0.90	1.50	2590	
19	Pondavakkam Mukkani Thangal	2.10	1.00	1.50	680	
20	Velekapuram Big Tank	3.40	1.20	1.50	1646	

21	Velekapuram Nagaleri	2.60	1.10	1.50	1100
22	Latchivakkam Tank	2.80	0.90	1.50	2012
23	Perandur Tank	3.20	1.00	1.50	2426
24	Senjiagaram Tank	2.90	1.20	1.50	945
25	Senjiagaram Odai Thangal	2.40	0.90	1.50	427
26	Senjiagaram Singilikuppam Tank	2.90	1.00	1.50	640
27	Uthukottai Hissa Tank	3.40	1.10	1.50	1910
28	Kakkavakkam Hissa Tank	3.60	1.20	1.50	2652
29	Soolaimeni Thudapatheri	2.50	1.10	1.50	1265
30	Sengarai Hissa Tank	3.00	1.00	1.50	2499
31	Sengarai Ammaneri Tank	2.40	1.00	1.50	314
32	Sengarai Ayyaneri Tank	2.70	0.90	1.50	762
33	Palavakkam Hissa Tank	3.40	0.90	1.50	1707
34	Sirunai Errakulam Tank	2.90	1.00	1.50	360
35	Palavakkam Kuppam Thangal	2.50	1.10	1.50	550
36	82. Panapakkam Tank	3.60	1.00	1.50	2256
37	Alapakkam Tank	3.50	0.90	1.50	760
38	Enambakkam Tank	3.20	1.00	1.50	1567
39	Kalpattu Tank	3.00	0.90	1.50	1360
40	Malandur Tank	2.90	1.00	1.50	900
41	Panapakkam Chitheri	2.50	1.20	1.50	2422
42	Vadamadurai Tank	3.70	1.10	1.50	3095
43	Ariyapakkam Tank	2.80	1.20	1.50	1173
44	Athupakkam Tank	3.40	1.00	1.50	1707
45	Kannigaipair Tank	3.50	1.20	1.50	4562

46	Manjankaranai Small Tank	2.50	1.00	1.50	770
47	43. Panapakkam Tank	3.80	1.10	1.50	2256
48	Sennankaranai Tank	3.20	1.00	1.50	1244
49	Arani	3.80	1.20	1.50	3565
50	Chinnambedu large	4.60	0.90	1.50	5820
51	Chinnambedu small	2.90	0.90	1.50	1390
52	Durainallur	3.40	1.00	1.50	1995
53	Kilmeni	2.80	1.00	1.50	1630
54	Perunchery	2.60	0.90	1.50	591
55	Pondavakkam pudu	2.90	0.90	1.50	1189
56	Vadakkunallur	3.10	1.00	1.50	1845
57	Vairavankuppam	3.00	1.20	1.50	1675
58	Akkarapakkam	3.40	1.10	1.50	2580
59	Rallapadi large	3.10	0.90	1.50	1075
60	Tirunilai	3.20	1.00	1.50	2560
61	Puduvoyal	3.20	1.20	1.50	1463
62	Bandikavanur large	2.80	1.00	1.50	1405
63	Bandikavanur small	2.40	1.20	1.50	585
64	Maduravasal	3.50	1.15	1.50	3215
65	Panayancheri	3.30	1.10	1.50	3710
66	Velapakkam large	2.90	1.05	1.50	1680
67	Karani	3.10	0.90	1.50	1950
68	Mangalam	2.90	1.10	1.50	914
69	Nelvoy	3.20	1.00	1.50	1980
70	Paleswaram	2.50	1.00	1.50	1097

	Serpedu	3.30	0.90	1.50	000
72 I				1.50	900
	Kadanallur	2.40	0.90	1.50	1200
73	Amirthanallur	2.90	1.00	1.50	2286
74	Mukkarambakkam	3.30	1.20	1.50	2210
75	A.N. Kuppam Tank	3.50	1.10	1.50	2400
76 I	Erukkuvoy Tank	3.40	0.90	1.50	1750
	Gummidipoondi Perumanjaneri	3.90	1.00	1.50	700
78	Gummidipoondi Hissa	4.20	1.20	1.50	3750
79 I	Kannalur Pudhu Eri	2.70	0.90	1.50	1400
80 I	Kanagambakkam	3.20	1.00	1.50	1200
81 I	Kollur Tank	3.40	0.90	1.50	1300
82 I	Kilikodi Tank	2.90	1.15	1.50	2286
83 I	Kilmudalambedu	3.20	1.20	1.50	3815
84 I	Panpakkam Large	4.20	1.00	1.50	2660
85 I	Panpakkam Small	2.70	1.00	1.50	730
86 I	Peruvoyal Tank	2.90	0.90	1.50	2190
87 I	Peruvoyal Putheri	2.50	1.20	1.50	1585
	Athupakkam Large	3.30	1.20	1.50	671
	Athupakkam Kannaputheri	2.60	1.00	1.50	884
89	Ayyanallur Large	3.80	0.90	1.50	3475
90	Ayyanallur Small	2.40	0.90	1.50	1463
un	Chinnacholiambakkam Ochan Thangal	2.50	1.00	1.50	1224
92 I	Kuruviagaram Tank	3.30	1.20	1.50	2195
93	Melakalani Hissa	3.50	1.10	1.50	1830

94	Palaya Gummidipoondi Thamarai	3.10	0.90	1.50	1140
95	Rettambedu Tank	3.20	1.20	1.50	3340
96	Sennavaram Tank	3.30	0.90	1.50	770
97	Thervali Kuttankulam Thangal	2.80	1.00	1.50	975
91	Thervali Thamarai	2.60	1.10	1.50	460
98	Vazhudalambedu Large & Small	3.40	1.20	1.50	1500
99	Paranambedu Tank	3.25	0.90	1.50	1800
100	Sombattu Tank	3.10	0.90	1.50	2650
101	Enathimelpakkam Tank	3.40	1.10	1.50	1990
102	Aladu periya thangal	2.70	1.20	1.50	1030
103	Erisivan	2.80	1.00	1.50	755
104	Kummangalam	2.70	0.90	1.50	2830
105	Lakshmipuram	2.60	0.90	1.50	720
106	Manopuram	2.80	1.00	1.50	910
107	Kumarasirlapakkam	3.10	1.20	1.50	2035
108	Perumbedu	3.80	1.10	1.50	4300
109	Asanabudur	3.70	0.90	1.50	3885
110	Eliambedu	3.50	1.00	1.50	3020
111	Guduvanjeri hissa	3.20	1.20	1.50	2940
112	Kattavur hissa tank	3.10	0.90	1.50	3860
113	Onbakkam	2.90	1.00	1.50	1570
114	Sitrasur	3.00	1.10	1.50	1530
115	Thiruppalaivanam	2.90	0.90	1.50	2615
116	Vembedu	3.20	1.20	1.50	2735
117	Vidathandalam	4.20	1.00	1.50	2100

118	Appalavaram	2.70	0.90	1.50	1555
119	Andavoyal	2.90	1.00	1.50	2635
120	Arasur	2.50	0.90	1.50	4590
121	Medur large & chitheri	3.80	0.90	1.50	6875
122	Medur krishnan thangal	3.20	1.00	1.50	770
123	Annamalaicheri large	3.30	1.20	1.50	3785
124	Annamalaicheri small	2.90	1.10	1.50	945
125	Avurivakkam	2.90	0.90	1.50	2865
126	Kanchivoyal	3.00	1.00	1.50	1160
127	Kolur small	3.20	1.20	1.50	2805
128	Kolur large	3.10	0.90	1.50	3320
129	Poovami large	2.80	1.00	1.50	2805
130	Poovami small	2.90	1.10	1.50	1005
131	Pakkam large	3.00	1.00	1.50	2165
132	Sirlapakkam large	2.90	1.20	1.50	3020
133	Sirlapakkam small	3.20	1.00	1.50	430
134	Avur large	4.20	1.00	1.50	4835
135	Avur chitheri	2.70	0.90	1.50	610
136	Ilupakkam	2.90	1.10	1.50	2350
137	Kanganimedu	2.50	1.20	1.50	1250
138	Kudinelvoyal	3.80	1.00	1.50	2775
139	Kumaranjeri	3.20	0.90	1.50	2670
140	Panapakkam	3.30	0.90	1.50	3105
141	Periyaveppathur Large	3.00	1.00	1.50	2410
142	Periyaveppathur Thangal	3.20	1.20	1.50	2010

143         Periyakarambur Hissa         3.20         1.10         1.50         4225           144         Priyakarambur small         3.10         0.90         1.50         415           145         Seliyambedu Aleri         3.00         1.00         1.50         1555           146         Segayam large         3.10         1.20         1.50         2575           147         Seganyam small         3.20         0.90         1.50         1975           148         Umippedu         2.90         1.00         1.50         1495           149         Anuppampattu thangal         2.50         1.10         1.50         1150           150         Athreyamangalam         3.80         1.20         1.50         1625           151         Devadanam         3.20         0.90         1.50         2355           152         Kadapakkam small         3.00         0.90         1.50         1875           153         Merattur         3.10         0.90         1.50         2800           154         Pralayambakkam         3.00         1.00         1.50         2800           155         Sirupalaverkadu seepaneri         3.10         1.20								
145         Seliyambedu Aleri         3.00         1.00         1.50         1555           146         Segayam large         3.10         1.20         1.50         2575           147         Seganyam small         3.20         0.90         1.50         1975           148         Umippedu         2.90         1.00         1.50         1495           149         Anuppampattu thangal         2.50         1.10         1.50         1150           150         Athreyamangalam         3.80         1.20         1.50         1625           151         Devadanam         3.20         0.90         1.50         2355           152         Kadapakkam small         3.00         0.90         1.50         1875           153         Merattur         3.10         0.90         1.50         1615           154         Pralayambakkam         3.00         1.00         1.50         2800           155         Sirupalaverkadu seepaneri         3.10         1.20         1.50         2105           156         Sirupalaverkadu araneri         3.20         1.10         1.50         2780           157         Thangalperumbulam         3.00         0.90	143	Periyakarambur Hissa	3.20	1.10	1.50	4225		
146         Segayam large         3.10         1.20         1.50         2575           147         Seganyam small         3.20         0.90         1.50         1975           148         Umippedu         2.90         1.00         1.50         1495           149         Anuppampattu thangal         2.50         1.10         1.50         1150           150         Athreyamangalam         3.80         1.20         1.50         1625           151         Devadanam         3.20         0.90         1.50         2355           152         Kadapakkam small         3.00         0.90         1.50         1875           153         Merattur         3.10         0.90         1.50         1615           154         Pralayambakkam         3.00         1.00         1.50         2800           155         Sirupalaverkadu seepaneri         3.10         1.20         1.50         2105           156         Sirupalaverkadu araneri         3.20         1.10         1.50         850           157         Thangalperumbulam         3.00         0.90         1.50         2780           158         Velur palla eri         3.10         1.00	144	Priyakarambur small	3.10	0.90	1.50	415		
147         Seganyam small         3.20         0.90         1.50         1975           148         Umippedu         2.90         1.00         1.50         1495           149         Anuppampattu thangal         2.50         1.10         1.50         1150           150         Athreyamangalam         3.80         1.20         1.50         1625           151         Devadanam         3.20         0.90         1.50         2355           152         Kadapakkam small         3.00         0.90         1.50         1875           153         Merattur         3.10         0.90         1.50         1615           154         Pralayambakkam         3.00         1.00         1.50         2800           155         Sirupalaverkadu seepaneri         3.10         1.20         1.50         2105           156         Sirupalaverkadu araneri         3.20         1.10         1.50         850           157         Thangalperumbulam         3.00         0.90         1.50         2780           158         Velur palla eri         3.10         1.00         1.50         3040           159         Velur ammaneri         2.90         1.20	145	Seliyambedu Aleri	3.00	1.00	1.50	1555		
148         Umippedu         2.90         1.00         1.50         1495           149         Anuppampattu thangal         2.50         1.10         1.50         1150           150         Athreyamangalam         3.80         1.20         1.50         1625           151         Devadanam         3.20         0.90         1.50         2355           152         Kadapakkam small         3.00         0.90         1.50         1875           153         Merattur         3.10         0.90         1.50         1615           154         Pralayambakkam         3.00         1.00         1.50         2800           155         Sirupalaverkadu seepaneri         3.10         1.20         1.50         2105           156         Sirupalaverkadu araneri         3.20         1.10         1.50         850           157         Thangalperumbulam         3.00         0.90         1.50         2780           158         Velur palla eri         3.10         1.00         1.50         3040           159         Velur ammaneri         2.90         1.20         1.50         6455           161         Elavambedu         2.90         1.20	146	Segayam large	3.10	1.20	1.50	2575		
149       Anuppampattu thangal       2.50       1.10       1.50       1150         150       Athreyamangalam       3.80       1.20       1.50       1625         151       Devadanam       3.20       0.90       1.50       2355         152       Kadapakkam small       3.00       0.90       1.50       1875         153       Merattur       3.10       0.90       1.50       1615         154       Pralayambakkam       3.00       1.00       1.50       2800         155       Sirupalaverkadu seepaneri       3.10       1.20       1.50       2105         156       Sirupalaverkadu araneri       3.20       1.10       1.50       850         157       Thangalperumbulam       3.00       0.90       1.50       2780         158       Velur palla eri       3.10       1.00       1.50       3040         159       Velur ammaneri       2.90       1.20       1.50       1640         160       Vanjivakkam large& small       3.20       0.90       1.50       1370         162       Vannipakkam large       3.30       1.00       1.50       1880	147	Seganyam small	3.20	0.90	1.50	1975		
150         Athreyamangalam         3.80         1.20         1.50         1625           151         Devadanam         3.20         0.90         1.50         2355           152         Kadapakkam small         3.00         0.90         1.50         1875           153         Merattur         3.10         0.90         1.50         1615           154         Pralayambakkam         3.00         1.00         1.50         2800           155         Sirupalaverkadu seepaneri         3.10         1.20         1.50         2105           156         Sirupalaverkadu araneri         3.20         1.10         1.50         850           157         Thangalperumbulam         3.00         0.90         1.50         2780           158         Velur palla eri         3.10         1.00         1.50         3040           159         Velur ammaneri         2.90         1.20         1.50         6455           161         Elavambedu         2.90         1.20         1.50         1370           162         Vannipakkam large         3.30         1.00         1.50         1880	148	Umippedu	2.90	1.00	1.50	1495		
151       Devadanam       3.20       0.90       1.50       2355         152       Kadapakkam small       3.00       0.90       1.50       1875         153       Merattur       3.10       0.90       1.50       1615         154       Pralayambakkam       3.00       1.00       1.50       2800         155       Sirupalaverkadu seepaneri       3.10       1.20       1.50       2105         156       Sirupalaverkadu araneri       3.20       1.10       1.50       850         157       Thangalperumbulam       3.00       0.90       1.50       2780         158       Velur palla eri       3.10       1.00       1.50       3040         159       Velur ammaneri       2.90       1.20       1.50       1640         160       Vanjivakkam large& small       3.20       0.90       1.50       6455         161       Elavambedu       2.90       1.20       1.50       1370         162       Vannipakkam large       3.30       1.00       1.50       1880	149	Anuppampattu thangal	2.50	1.10	1.50	1150		
152       Kadapakkam small       3.00       0.90       1.50       1875         153       Merattur       3.10       0.90       1.50       1615         154       Pralayambakkam       3.00       1.00       1.50       2800         155       Sirupalaverkadu seepaneri       3.10       1.20       1.50       2105         156       Sirupalaverkadu araneri       3.20       1.10       1.50       850         157       Thangalperumbulam       3.00       0.90       1.50       2780         158       Velur palla eri       3.10       1.00       1.50       3040         159       Velur ammaneri       2.90       1.20       1.50       1640         160       Vanjivakkam large& small       3.20       0.90       1.50       6455         161       Elavambedu       2.90       1.20       1.50       1370         162       Vannipakkam large       3.30       1.00       1.50       1880	150	Athreyamangalam	3.80	1.20	1.50	1625		
153         Merattur         3.10         0.90         1.50         1615           154         Pralayambakkam         3.00         1.00         1.50         2800           155         Sirupalaverkadu seepaneri         3.10         1.20         1.50         2105           156         Sirupalaverkadu araneri         3.20         1.10         1.50         850           157         Thangalperumbulam         3.00         0.90         1.50         2780           158         Velur palla eri         3.10         1.00         1.50         3040           159         Velur ammaneri         2.90         1.20         1.50         1640           160         Vanjivakkam large& small         3.20         0.90         1.50         6455           161         Elavambedu         2.90         1.20         1.50         1370           162         Vannipakkam large         3.30         1.00         1.50         1880	151	Devadanam	3.20	0.90	1.50	2355		
154         Pralayambakkam         3.00         1.00         1.50         2800           155         Sirupalaverkadu seepaneri         3.10         1.20         1.50         2105           156         Sirupalaverkadu araneri         3.20         1.10         1.50         850           157         Thangalperumbulam         3.00         0.90         1.50         2780           158         Velur palla eri         3.10         1.00         1.50         3040           159         Velur ammaneri         2.90         1.20         1.50         1640           160         Vanjivakkam large& small         3.20         0.90         1.50         6455           161         Elavambedu         2.90         1.20         1.50         1370           162         Vannipakkam large         3.30         1.00         1.50         1880	152	Kadapakkam small	3.00	0.90	1.50	1875		
155         Sirupalaverkadu seepaneri         3.10         1.20         1.50         2105           156         Sirupalaverkadu araneri         3.20         1.10         1.50         850           157         Thangalperumbulam         3.00         0.90         1.50         2780           158         Velur palla eri         3.10         1.00         1.50         3040           159         Velur ammaneri         2.90         1.20         1.50         1640           160         Vanjivakkam large& small         3.20         0.90         1.50         6455           161         Elavambedu         2.90         1.20         1.50         1370           162         Vannipakkam large         3.30         1.00         1.50         1880	153	Merattur	3.10	0.90	1.50	1615		
155         seepaneri         3.10         1.20         1.50         2105           156         Sirupalaverkadu araneri         3.20         1.10         1.50         850           157         Thangalperumbulam         3.00         0.90         1.50         2780           158         Velur palla eri         3.10         1.00         1.50         3040           159         Velur ammaneri         2.90         1.20         1.50         1640           160         Vanjivakkam large& small         3.20         0.90         1.50         6455           161         Elavambedu         2.90         1.20         1.50         1370           162         Vannipakkam large         3.30         1.00         1.50         1880	154	Pralayambakkam	3.00	1.00	1.50	2800		
156         araneri         3.20         1.10         1.50         650           157         Thangalperumbulam         3.00         0.90         1.50         2780           158         Velur palla eri         3.10         1.00         1.50         3040           159         Velur ammaneri         2.90         1.20         1.50         1640           160         Vanjivakkam large& small         3.20         0.90         1.50         6455           161         Elavambedu         2.90         1.20         1.50         1370           162         Vannipakkam large         3.30         1.00         1.50         1880	155	· •	3.10	1.20	1.50	2105		
158       Velur palla eri       3.10       1.00       1.50       3040         159       Velur ammaneri       2.90       1.20       1.50       1640         160       Vanjivakkam large& small       3.20       0.90       1.50       6455         161       Elavambedu       2.90       1.20       1.50       1370         162       Vannipakkam large       3.30       1.00       1.50       1880	156		3.20	1.10	1.50	850		
159     Velur ammaneri     2.90     1.20     1.50     1640       160     Vanjivakkam large& small     3.20     0.90     1.50     6455       161     Elavambedu     2.90     1.20     1.50     1370       162     Vannipakkam large     3.30     1.00     1.50     1880	157	Thangalperumbulam	3.00	0.90	1.50	2780		
160     Vanjivakkam large& small     3.20     0.90     1.50     6455       161     Elavambedu     2.90     1.20     1.50     1370       162     Vannipakkam large     3.30     1.00     1.50     1880	158	Velur palla eri	3.10	1.00	1.50	3040		
160     small       161     Elavambedu       2.90     1.20       162     Vannipakkam large       3.20     0.90       1.20     1.50       150     1880	159	Velur ammaneri	2.90	1.20	1.50	1640		
162         Vannipakkam large         3.30         1.00         1.50         1880	160		3.20	0.90	1.50	6455		
	161	Elavambedu	2.90	1.20	1.50	1370		
163         Vannipakkam small         2.80         1.10         1.50         825	162	Vannipakkam large	3.30	1.00	1.50	1880		
	163	Vannipakkam small	2.80	1.10	1.50	825		

#### **Araniar Sub basin**

#### PACKAGE 1

#### CALCULATION OF MACHINERIES REQUIREMENT

R	11	n	d

Hydraulic excavator & 24

**Tippers / Lorries** 6 Hours / Day

(3 Nos. X 2 Loads / hour X 6 Hour X

 $\dot{4} \text{ m}^3 / \text{trip}$ 3456 m<sup>3</sup> / Day 69120 m<sup>3</sup> / month  $= 20 \times 864 \text{ m}^3$ 

For 1 month (20 Working days) Total quantity of earth work 345279 m<sup>3</sup> Working period for the earth work 5 Months

Supply channel

@ 100 m<sup>3</sup>/day Hydraulic excavator 11 Nos.

For 1 month (20 Working days) = 11 Nos X 100 m3/ day X 20 days =  $22000 \text{ m}^3$ 

=157761 m<sup>3</sup> Total quantity of earth work

Working period for the earth work = 157761 / 22000 = 7 months

#### Machinaries required for earth work:

1. Hydraulic excavator (in Nos.) 14 28 2. Tippers / Lorries (in Nos.) 3. Power roller (in Nos.) 7 4. Vibrated compactor (in Nos.) 7 5. Water lorries (in Nos.)

2 m<sup>3</sup> / Hour Mixer machine For 6 Hours/ Day 12 m3/ day

Total quantity of concrete 4041 Mixer machine required 5 Nos

**Material converyence Tippers / Lorries** 

Cement 10MT / Trip 1 Trip / day 10MT / day Sand 5.66m<sup>3</sup> / Trip 2 Trip / day 11.32m<sup>3</sup> / day 5.60m<sup>3</sup> / Trip 16.80m<sup>3</sup> / day Metal / stone 3 Trip / day

Total quantity of cement MT

Lorry required for conveyence 1019 / 10 102 Lorries

Total quantity of sand m3

Lorry required for conveyence 1952 / 11.20 174 Lorries

Total quantity of Metal m3

217 Lorries Lorry required for conveyence 3646 / 16.80

Tipper / Lorries for conveyence of materials

4 Nos. for 20days for 7 months

#### ARANIYAR SUB BASIN - PACKAGE NO. I

#### FORM II

RE	QUIR	EME	NT OF	EQU	IPME	NTS AND MA	ATERIALS						
	EQI	JIPTM	IENT F	REQUI	RED II	N NUMBRS	MATERIALS REQUIRED						
PACKAGE NO.	HYDRAULIC EXCAVATER	POWER ROLLER	VIBARATED COMPACTER	TIPPER / LORRY	WATER LORRY	CONCRETE MIXER MACHINE	CEMENT IN M T	SAND IN M <sup>3</sup>	METAL 40 MM IN M <sup>3</sup>	METAL 20 MM IN M $^3$	FUEL		
01 / IAMWARM / WRO / ARNI / WORKS / II / ( 2009 - 10 )	14	7	7	28	7	5 Nos	1016	1947	1064	2573			

# ARANIYAR SUB BASIN - PACKAGE No -I CONSTRUCTION METHODOLOGY

SI.	Descriptions	Working Months									Rainy Season										
No.	'		1	2	3	4	5	6	7	8	9	10	11	12	13	14	15	16	17	18	Total
	Earth work excavation																				
1	Scrub jugle	41732	41732																	83464	
2	Bund		33220	41524	33220	33220	24915													166097	
3	Channel		17766	26648	26648	35531	35531	19542	15989											177656	
4	Foundation		386	772	964	579	579	578												3858	
	Concrete																				
5	M 7.5 Grade		72	144	181	108	108	108												722	
6	M 10 Grade			97	194	243	146	146	145											970	
7	M 15 Grade			113	227	283	170	170	170											1133	
8	Centering			413	826	1032	619	619	619											4128	
9	Screw Gearing Arranagements									4	5	5	9							18	
10	plastering						486	486	486	486	486	486	486	486	486	486				4860	

#### PACKAGE 2

#### CALCULATION OF MACHINERIES REQUIREMENT

CALCULATIO	ON OF MACHINERIES	REQ	UIREMENT	
Bund Hydraulic excavator & 21 Tippers / Lorries		=	6 Hours / Day	
( 3 Nos. X 2 Loads / hour X 6 Hour X 4 m³ / trip )  For 1 month ( 20 Working days )  Total quantity of earth work  Working period for the earth work  Supply channel  Hydraulic excavator 11 Nos.  For 1 month ( 20 Working days )  Total quantity of earth work  Working period for the earth work	= 20 x 864 m <sup>3</sup> @ 100 m <sup>3</sup> /day = 24 Nos X 100 m3/ = 48000 m <sup>3</sup> = 335770 m <sup>3</sup> = 335770 / 48000	= = = day X	3024 m <sup>3</sup> / Day 60480 m <sup>3</sup> / month 300213 m <sup>3</sup> 5 Months 20 days = 7 months	
Machinaries required for earth work:				
<ol> <li>Hydraulic excavator (in Nos.)</li> <li>Tippers / Lorries (in Nos.)</li> <li>Power roller (in Nos.)</li> <li>Vibrated compactor (in Nos.)</li> <li>Water lorries (in Nos.)</li> <li>Table Vibrator (in Nos,)</li> </ol> Mixer machine Total quantity of concrete Mixer machine required Material converyence	27 26 5 5 5 1 2 m <sup>3</sup> / Hour = 5654 7 Nos		For 6 Hours/ Day = Tippers / Lorries	12 m3/ day
Cement Sand Metal / stone	10MT / Trip 5.66m <sup>3</sup> / Trip 5.60m <sup>3</sup> / Trip	= =	1 Trip / day = 2 Trip / day = 3 Trip / day =	10MT / day 11.32m <sup>3</sup> / day 16.80m <sup>3</sup> / day
Total quantity of cement Lorry required for conveyence	MT 1386 / 10		139 Lorries	
Total quantity of sand Lorry required for conveyence	m3 2666 / 11.20		238 Lorries	

m3

5098 / 16.80

Total quantity of Metal

Lorry required for conveyence

303 Lorries

#### **ARANIYAR SUB BASIN - PACKAGE NO. 2**

### FORM II

	POWER ROLLER RATED COMPACTER & ABLE VIBERATOR TIPPER / LORRY WATER LORRY FUEL  FUEL  FUEL										
	EQ	UIPT	MENT REQ	UIRE	D IN	NUMBRS		MATERIA	LS REQUIRED	)	
PACKAGE NO.	HYDRAULIC EXCAVATER		e:	_	WATER LORRY	CONCRETE MIXER MACHINE	≥ Z	≥ Z	M N I		FUEL
02 / IAMWARM / WRO / ARNI / WORKS / II / ( 2009 - 10 )	27	5	5 & 1	26	5	7 Nos	1,383	2,662	1,053	4,035	

# ARANIYAR SUB BASIN - PACKAGE No -2 CONSTRUCTION METHODOLOGY

SI.	Descriptions						Woı	king Mo	nths									Rainy Seaso		
No.		1	2	3	4	5	6	7	8	9	10	11	12	13	14	15	16	17	18	Total
	Earth work excavation																			
1	Scrub jugle	50580	50580																	101160
2	Bund		33261	41576	33261	33261	24945													166302
3	Channel		20216	30324	30324	40431.6	40432	22237	18194											202158
4	Foundation		418	836	1045	627	627	626												4178
	Concrete																			
5	M 7.5 Grade		98	197	246	148	148	147												983
6	M 10 Grade			102	204	255	153	153	153											1020
7	M 15 Grade			159	318	397	238	238	238											1587
8	Centering			441	882	1103	662	662	662											4411
9	Screw Gearing Arranagements									5	8	8	13							26
10	plastering						649	649	649	649	649	649	649	649	649	649				6487

#### PACKAGE 3

#### CALCULATION OF MACHINERIES REQUIREMENT

CALCULATION	ON OF MACHINERIE	S REQ	UIREMENT	
Bund Hydraulic excavator & 24 Tippers / Lorries		=	6 Hours / Day	
(4 Nos. X 2 Loads / hour X 6 Hour X 4 m³ / trip)  For 1 month (20 Working days)  Total quantity of earth work  Working period for the earth work  Supply channel  Hydraulic excavator 11 Nos.  For 1 month (20 Working days)	= 20 x 4608 m <sup>3</sup> @ 100 m <sup>3</sup> /day = 24 Nos X 100 m3/ = 48000 m <sup>3</sup>	= = =	4608 m <sup>3</sup> / Day 92160 m <sup>3</sup> / month 441193 m <sup>3</sup> 5 Months	
Total quantity of earth work Working period for the earth work	=336203 m <sup>3</sup> = 336203 / 48000		= 7 months	
Machinaries required for earth work:				
<ol> <li>Hydraulic excavator (in Nos.)</li> <li>Tippers / Lorries (in Nos.)</li> <li>Power roller (in Nos.)</li> <li>Vibrated compactor (in Nos.)</li> <li>Water lorries (in Nos.)</li> </ol>	28 29 4 4 4			
Mixer machine Total quantity of concrete Mixer machine required Material converyence	2 m <sup>3</sup> / Hour = 5471 7 Nos		For 6 Hours/ Day = Tippers / Lorries	12 m3/ day
Cement Sand Metal / stone	10MT / Trip 5.66m <sup>3</sup> / Trip 5.60m <sup>3</sup> / Trip	= =	1 Trip / day = 2 Trip / day = 3 Trip / day =	10MT / day 11.32m <sup>3</sup> / day 16.80m <sup>3</sup> / day
Total quantity of cement Lorry required for conveyence	MT 1410 / 10		141 Lorries	
Total quantity of sand Lorry required for conveyence	m3 2593 / 11.20		232 Lorries	

m3

4924 / 16.80

Total quantity of Metal

Lorry required for conveyence

293 Lorries

# ARANIYAR SUB BASIN - PACKAGE NO. 3 FORM II

	WATER LORRY FUEL  SAND IN M 3 FUEL  FUEL										
	E	EQUII				RED IN		MATERIA	LS REQUIRED		
PACKAGE NO.	IC EXCAVATE		COMPACT	_	WATER LORRY	MIXER MAC	N N	≥ Z	- 40 MM IN M	20 MM IN M	FUEL
03 / IAMWARM / WRO / ARNI / WORKS / II / ( 2009 - 10 )	28	4	4	29	4	7 Nos	1,410	2,593	1,312	3,612	

# ARANIYAR SUB BASIN - PACKAGE No -3 CONSTRUCTION METHODOLOGY

SI.	Descriptions						Work	ing Mon	ths									Rainy Seaso		
No.		1	2	3	4	5	6	7	8	9	10	11	12	13	14	15	16	17	18	Total
	Earth work excavation																			
1	Scrub jugle	33440	33440																	66880
2	Bund		25862	32327	25862	25862	19396													129309
3	Channel		15765	23647	23647	31529.5	31529	17341	14188											157647
4	Foundation		291	582	727	436	436	436												2909
	Concrete																			
5	M 7.5 Grade		55	109	137	82	82	82												546
6	M 10 Grade			74	147	184	110	110	110											734
7	M 15 Grade			71	142	177	106	106	106											708
8	Centering			296	591	739	443	443	443											2956
9	Screw Gearing Arranagements									3	5	5	9							17
10	plastering						422	422	422	422	422	422	422	422	422	422				4220

#### PACKAGE 4

### CALCULATION OF MACHINERIES REQUIREMENT

O/LOOL/(III	ON OF WINCHINGER	O INEQ	OII (LIVILIVI	
Bund Hydraulic excavator & 24				
Tippers / Lorries		=	6 Hours / Day	
( 3 Nos. X 2 Loads / hour X 6 Hour X 4 m³ / trip )	•	=	3456 m <sup>3</sup> / Day	
For 1 month ( 20 Working days ) Total quantity of earth work Working period for the earth work	= 20 x 864 m <sup>3</sup>	= =	69120 m <sup>3</sup> / month 345279 m <sup>3</sup> 5 Months	
Supply channel				
Hydraulic excavator 11 Nos.	@ 100 m³/day			
For 1 month ( 20 Working days )	= 11 Nos X 100 m3/ = 22000 m <sup>3</sup>	day X	20 days	
Total quantity of earth work Working period for the earth work	=157761 m <sup>3</sup> = 157761 / 22000		= 7 months	
Machinaries required for earth work:				
<ol> <li>Hydraulic excavator (in Nos.)</li> <li>Tippers / Lorries (in Nos.)</li> <li>Power roller (in Nos.)</li> <li>Vibrated compactor (in Nos.)</li> <li>Water lorries (in Nos.)</li> </ol>	14 28 4 4			
Mixer machine Total quantity of concrete Mixer machine required Material converyence	2 m <sup>3</sup> / Hour = 4513 6 Nos		For 6 Hours/ Day = Tippers / Lorries	12 m3/ day
Cement	10MT / Trip	=	1 Trip / day	10MT / day
Sand	5.66m <sup>3</sup> / Trip	=	2 Trip / day = 3 Trip / day	11.32m³ / day
Metal / stone	5.60m <sup>3</sup> / Trip	=	=	16.80m <sup>3</sup> / day
Total quantity of cement Lorry required for conveyence	MT 1165 / 10		116 Lorries	
Total quantity of sand Lorry required for conveyence	m3 2143 / 11.20		191 Lorries	
Total quantity of Metal Lorry required for conveyence	m3 4062 / 16.80		242 Lorries	

## ARANIYAR SUB BASIN - PACKAGE NO. 4 FORM II

AL 20 MM IN M 3  SAL 20 MM IN M 3  FUEL  OULIC EXCAVATER  OULIC EXCAVATER  WER ROLLER  NI DESTINATION AND SAND IN M 3  SAND IN M 3  SAND IN M 3  SAND IN M 3  FUEL  ON ABBANA  O											
	E	EQUI				RED IN		MATERIA	LS REQUIRED		
PACKAGE NO.	EXCAVATE	POWER ROLLER	ACTE	TIPPER / LORRY	WATER LORRY	Σ	Σ	Σ	L 40 MM IN M	Σ	FUEL
04 / IAMWARM / WRO / ARNI / WORKS / II / ( 2009 - 10 )	14	4	4	28	4	6 Nos	1,165	2,143	1,108	2,953	

# ARANIYAR SUB BASIN - PACKAGE No -4 CONSTRUCTION METHODOLOGY

SI.	Descriptions						Worki	ng Mont	hs									Rainy easo		
No.		1	2	3	4	5	6	7	8	9	10	11	12	13	14	15	16	17	18	Total
	Earth work excavation																			
1	Scrub jugle	40436	40436																	80872
2	Bund		35030	43787	35030	35030	26272													175148
3	Channel		16859	25289	25289	33718.8	33719	18545	15174											168594
4	Foundation		305	610	762	457	457	457												3048
	Concrete																			
5	M 7.5 Grade		60	120	150	90	90	90												600
6	M 10 Grade			76	151	189	114	114	113											757
7	M 15 Grade			96	191	239	143	143	143											954
8	Centering			320	640	800	480	480	480											3199
9	Screw Gearing Arranagements									3	5	5	8							15
10	plastering						400	400	400	400	400	400	400	400	400	400				3995

### PACKAGE 5

### CALCULATION OF MACHINERIES REQUIREMENT

Bund				
Hydraulic excavator & 24 Tippers / Lorries		=	6 Hours / Day	
( 3 Nos. X 2 Loads / hour X 6 Hour X 4 m <sup>3</sup> / trip )		=	3456 m <sup>3</sup> / Day	
For 1 month ( 20 Working days )	= 20 x 3456 m <sup>3</sup>		69120 m <sup>3</sup> / month	
Total quantity of earth work Working period for the earth work		=	337565 m <sup>3</sup> 5 Months	
Supply channel	@ 100 m³/day			
Hydraulic excavator 11 Nos. For 1 month ( 20 Working days )	= 15 Nos X 100 m3/ = 30000 m <sup>3</sup>	day X	20 days	
Total quantity of earth work Working period for the earth work	=209547 m <sup>3</sup> = 209547 / 30000		= 7 months	
Machinaries required for earth work:				
Hydraulic excavator (in Nos.)	18			
2. Tippers / Lorries (in Nos.)	27			
3. Power roller (in Nos.)	4			
<ul><li>4. Vibrated compactor (in Nos.)</li><li>5. Water lorries (in Nos.)</li></ul>	4 4			
5. Water formes (in Nos.)	4			
	2 m <sup>3</sup> / Hour		For 6 Hours/ Day	
Mixer machine	=		=	12 m3/ day
Total quantity of concrete	3501			
Mixer machine required  Material converyence	4 Nos		Tinners / Larries	
Material Convergence			Tippers / Lorries	
			1 Trip / day	
Cement	10MT / Trip	=	= 2 Trip / day	10MT / day
Sand	5.66m <sup>3</sup> / Trip	=	2 Trip / day = 3 Trip / day	11.32m³ / day
Metal / stone	5.60m <sup>3</sup> / Trip	=	=	16.80m <sup>3</sup> / day
Total quantity of cement	MT			
Lorry required for conveyence	897 / 10		90 Lorries	
Total quantity of sand	m3			
Lorry required for conveyence	1673 / 11.20		149 Lorries	
Total quantity of Motal	m 2			
Total quantity of Metal  Lorry required for conveyence	m3 3151 / 16.80		188 Lorries	
Long required for conveyence	3131 / 10.00		100 LUITIES	

## ARANIYAR SUB BASIN - PACKAGE NO. 5

#### FORM II

		RE	QUII	REMI	ENT (	OF EQUIPM	ENTS AND MA	ATERIALS			
		EQUII		NT R		RED IN		MATERIA	LS REQUIRED		
PACKAGE NO.	HYDRAULIC EXCAVATER	POWER ROLLER	VIBARATED COMPACTER	TIPPER / LORRY	WATER LORRY	CONCRETE MIXER MACHINE	CEMENT IN M T	SAND IN M 3	METAL 40 MM IN M <sup>3</sup>	METAL 20 MM IN M $^3$	FUEL
05 / IAMWARM / WRO / ARNI / WORKS / II / ( 2009 - 10 )	18	4	4	27	4	4 Nos	897	1,673	892	2,260	

# ARANIYAR SUB BASIN -PACKAGE No - 5 CONSTRUCTION METHODOLOGY

SI.	Descriptions					Wo	orking M	onths							Rainy easo		
No.		1	2	3	4	5	6	7	8	9	10	11	12	13	14	15	Total
	Earth work excavation																
1	Scrub jugle	90852	90852														181704
2	Bund		67513	84391	67513	67513	50634										337565
3	Channel		20955	31432	31432	41909	41909	23050	18859								209547
4	Foundation		409	818	1023	614	614	614									4090
	Concrete																
5	M 7.5 Grade		99	198	248	149	149	148									991
6	M 10 Grade			102	205	256	154	154	153								1024
7	M 15 Grade			149	298	372	223	223	223								1487
8	Centering			450	899	1124	674	674	674								4495
9	Screw Gearing Arranagements									6	9	9	15				29
10	plastering						693	693	693	693	1385	1385	1385				6925

#### PACKAGE 6

### CALCULATION OF MACHINERIES REQUIREMENT

CALCULATIO	JN OF MACHINERIE	S REQ	UIREMENT	
Bund				
Hydraulic excavator & 20				
Tippers / Lorries		=	6 Hours / Day	
( 3 Nos. X 2 Loads / hour X 6 Hour X				
4 m <sup>3</sup> / trip )	2	=	2880 m <sup>3</sup> / Day	
For 1 month ( 20 Working days )	= 20 x 2880 m <sup>3</sup>		57600 m <sup>3</sup> / month	
Total quantity of earth work Working period for the earth work		=	401285 m <sup>3</sup> 5 Months	
Supply channel		_	3 MOTHERS	
Hydraulic excavator 16 Nos.	@ 100 m³/day			
For 1 month ( 20 Working days )	= 16 Nos X 100 m3/	day X	20 days	
	= 32000 m <sup>3</sup>	,	,	
Total quantity of earth work	=218973 m <sup>3</sup>			
Working period for the earth work	= 218973 / 32000		= 7 months	
Machineniae vervined for conth				
Machinaries required for earth work:				
1. Hydraulic excavator (in Nos.)	19			
2. Tippers / Lorries (in Nos.)	25			
3. Power roller (in Nos.)	4			
<ul><li>4. Vibrated compactor (in Nos.)</li><li>5. Water lorries (in Nos.)</li></ul>	4 4			
6.Table Vibrator (in Nos.)	1			
(,	2 m <sup>3</sup> / Hour		For 6 Hours/ Day	
Mixer machine	=		=	12 m3/ day
Total quantity of concrete	5121			
Mixer machine required  Material converyence	6 Nos		Tippers / Lorries	
material convergence			rippers / Lorries	
			1 Trip / day	
Cement	10MT / Trip	=	= 2 Trip / day	10MT / day
Sand	5.66m <sup>3</sup> / Trip	=	= 111p / day	11.32m <sup>3</sup> / day
	·		3 Trip / day	•
Metal / stone	5.60m <sup>3</sup> / Trip	=	=	16.80m³ / day
Total quantity of cement	MT			
Lorry required for conveyence	1335 / 10		133 Lorries	
	.000, .0		.0000	
Total quantity of sand	m3			
Lorry required for conveyence	2369 / 11.20		211 Lorries	
Total quantity of Motal	m2			
Total quantity of Metal	m3		274 Larrica	

4609 / 16.80

Lorry required for conveyence

274 Lorries

# ARANIYAR SUB BASIN - PACKAGE NO. 6 FORM II

		F	REQUIRE	MEN	ГОБ	EQUIPME	NTS AND MA	TERIALS			
	EQ	UIPTI	MENT REC	UIRE	D IN	NUMBRS		MATERIA	LS REQUIRED	)	
PACKAGE NO.	HYDRAULIC EXCAVATER	POWER ROLLER	VIBARATED COMPACTER & TABLE VIBERATOR	TIPPER / LORRY	WATER LORRY	CONCRETE MIXER MACHINE	CEMENT IN M T	SAND IN M 3	METAL 40 MM IN M <sup>3</sup>	METAL 20 MM IN M <sup>3</sup>	FUEL
06 / IAMWARM / WRO / ARNI / WORKS / II / ( 2009 - 10 )	19	4	4 & 1	25	4	6 Nos	1,335	2,369	902	3,707	

# ARANIYAR SUB BASIN – PACKAGE- No.6 CONSTRUCTION METHODOLOGY

SI.	Descriptions					Woi	king Mo	nths							Rainy Seaso		
No.	•	1	2	3	4	5	6	7	8	9	10	11	12	13	14	15	Total
	Earth work excavation																
1	Scrub jugle	107640	107640														215280
2	Bund		80257	100321	80257	80257	60193										401285
3	Channel		21897.3	32846	32846	43795	43795	24087	19708								218973
4	Foundation		357	713	892	535	535	535									3567
	Concrete																
5	M 7.5 Grade		100	200	251	150	150	150									1002
6	M 10 Grade			170	340	425	255	255	254								1698
7	M 15 Grade			242	484	605	363	363	363								2421
8	Centering			402	804	1006	603	603	603								4022
9	Screw Gearing Arranagements									5	7	7	12				24
10	plastering						459	459	459	459	918	918	918				4589

#### PACKAGE 7

#### CALCULATION OF MACHINERIES REQUIREMENT

CALCULATIO	ON OF MACHINERIES	S REQ	JIREMENT	
Bund				
Hydraulic excavator & 21 Tippers / Lorries		=	6 Hours / Day	
( 4 Nos. X 2 Loads / hour X 6 Hour X 4 m³ / trip )		=	4032 m <sup>3</sup> / Day	
For 1 month ( 20 Working days ) Total quantity of earth work	= 20 x 4032 m <sup>3</sup>	=	80640 m <sup>3</sup> / month 393481 m <sup>3</sup>	
Working period for the earth work  Supply channel		=	5 Months	
Hydraulic excavator 14 Nos. For 1 month ( 20 Working days )	@ 100 m <sup>3</sup> /day = 14 Nos X 100 m3/	dav X	20 davs	
	= 28000 m <sup>3</sup>	auy A	20 dayo	
Total quantity of earth work Working period for the earth work	=187873 m <sup>3</sup> = 187873 / 28000		= 7 months	
Machinaries required for earth work:				
<ol> <li>Hydraulic excavator (in Nos.)</li> <li>Tippers / Lorries (in Nos.)</li> <li>Power roller (in Nos.)</li> <li>Vibrated compactor (in Nos.)</li> <li>Water lorries (in Nos.)</li> </ol>	18 25 5 5 5			
Mixer machine Total quantity of concrete Mixer machine required	2 m <sup>3</sup> / Hour = 4475 5 Nos		For 6 Hours/ Day =	12 m3/ day
Material converyence			Tippers / Lorries	
Cement	10MT / Trip	=	1 Trip / day = 2 Trip / day	10MT / day
Sand	5.66m <sup>3</sup> / Trip	=	2 Trip / day = 3 Trip / day	11.32m³ / day
Metal / stone	5.60m <sup>3</sup> / Trip	=	=	16.80m <sup>3</sup> / day
Total quantity of cement Lorry required for conveyence	MT 1188 / 10		119 Lorries	
Total quantity of sand Lorry required for conveyence	m3 2081 / 11.20		186 Lorries	
Total quantity of Metal	m3		220 Larrica	

3999 / 16.80

Lorry required for conveyence

238 Lorries

## ARANIYAR SUB BASIN - PACKAGE NO. 7

### FORM II

		RE	QUII	REME	ENT (	OF EQUIPM	ENTS AND MA	ATERIALS			
		EQUI		NT R		RED IN		MATERIA	LS REQUIRED		
PACKAGE NO.	HYDRAULIC EXCAVATER	POWER ROLLER	VIBARATED COMPACTER	TIPPER / LORRY	WATER LORRY	CONCRETE MIXER MACHINE	CEMENT IN M T	SAND IN M <sup>3</sup>	METAL 40 MM IN M <sup>3</sup>	METAL 20 MM IN M $^3$	FUEL
07 / IAMWARM / WRO / ARNI / WORKS / II / ( 2009 - 10 )	18	5	5	25	5	5 Nos	1,195	2,095	1,063	2,964	

# ARANIYAR SUB BASIN -PACKAGE No-7 CONSTRUCTION METHODOLOGY

SI.	Descriptions		Working Months													Rainy easo				
No.		1	2	3	4	5	6	7	8	9	10	11	12	13	14	15	16	17	18	Total
	Earth work excavation																			
1	Scrub jugle	102060	102060																	204120
2	Bund		78696	98370	78696	78696	59022													393481
3	Channel		18192	27288	27288	36383.3	36383	20011	16373											181917
4	Foundation		366	731	914	548	548	548												3656
	Concrete																			
5	M 7.5 Grade		118	236	295	177	177	177												1182
6	M 10 Grade			84	168	210	126	126	126											839
7	M 15 Grade			246	491	614	368	368	368											2454
8	Centering			433	867	1084	650	650	650											4334
9	Screw Gearing Arranagements									4	7	7	11							22
10	plastering						583	583	583	583	583	583	583	583	583	583				5826

### PACKAGE 8

### CALCULATION OF MACHINERIES REQUIREMENT

Pour d				
Bund Hydraulic excavator & 20 Tippers / Loggies		=	6 Hours / Day	
Tippers / Lorries (4 Nos. X 2 Loads / hour X 6 Hour X		=	6 Hours / Day	
4 m <sup>3</sup> / trip )		=	3456 m³ / Day	
For 1 month ( 20 Working days )	$= 20 \times 3840 \text{ m}^3$		76800 m <sup>3</sup> / month	
Total quantity of earth work Working period for the earth work		=	377909 m <sup>3</sup> 5 Months	
Supply channel	@ 120 m³/day			
Hydraulic excavator 28 Nos. For 1 month ( 20 Working days )	= 28 Nos X 120 m3/ = 67200 m <sup>3</sup>	day X	20 days	
Total quantity of earth work Working period for the earth work	=471260 m <sup>3</sup> = 471260 / 67200		= 7 months	
Machinaries required for earth work:				
Hydraulic excavator (in Nos.)	32			
2. Tippers / Lorries (in Nos.)	24			
3. Power roller (in Nos.)	4			
4. Vibrated compactor (in Nos.)	4			
5. Water lorries (in Nos.)	4			
6.Table Vibrator (in Nos,)	1		<b>5</b> 011 / <b>5</b>	
Mixer machine	2 m <sup>3</sup> / Hour =		For 6 Hours/ Day =	12 m2/ day
Total quantity of concrete	3843		<del>-</del>	12 m3/ day
Mixer machine required	5 Nos			
Material converyence	01100		Tippers / Lorries	
			4 = : / 1	
Cement	10MT / Trip	=	1 Trip / day = 2 Trip / day	10MT / day
Sand	5.66m <sup>3</sup> / Trip	=	2 Trip / day = 3 Trip / day	11.32m³ / day
Metal / stone	5.60m <sup>3</sup> / Trip	=	=	16.80m <sup>3</sup> / day
Total quantity of cement	MT			
Lorry required for conveyence	941 / 10		94 Lorries	
Total quantity of sand	m3			
Lorry required for conveyence	1857 / 11.20		166 Lorries	
Total quantity of Motal	m2			
Total quantity of Metal  Lorry required for conveyence	m3 3459 / 16.80		206 Lorries	
Long required for conveyence	0-00 / 10.00		200 LOTTICS	

# ARANIYAR SUB BASIN - PACKAGE NO. 8 FORM II

		F	REQUIRE	MEN	ГОБ	EQUIPME	NTS AND MA	TERIALS			
	EQ	UIPT	MENT REC	UIRE	D IN	NUMBRS		MATERIA	LS REQUIRED	)	
PACKAGE NO.	HYDRAULIC EXCAVATER	POWER ROLLER	VIBARATED COMPACTER & TABLE VIBERATOR	TIPPER / LORRY	WATER LORRY	CONCRETE MIXER MACHINE	CEMENT IN M T	SAND IN M 3	METAL 40 MM IN M <sup>3</sup>	METAL 20 MM IN M <sup>3</sup>	FUEL
08 / IAMWARM / WRO / ARNI / WORKS / II / ( 2009 - 10 )	32	4	4 & 1	24	4	5 Nos	941	1,857	960	2,498	

# ARANIYAR SUB BASIN -PACKAGE No -8 CONSTRUCTION METHODOLOGY

SI. No.	Descriptions						Wo	rking Moı	nths									Rainy Seaso		
		1	2	3	4	5	6	7	8	9	10	11	12	13	14	15	16	17	18	Total
	Earth work excavation																			
1	Scrub jugle	106420	10642 0																	212840
2	Bund		75582	94477	75582	75582	56686													377909
3	Channel		47126	70689	70689	94252	94252	51839	42413											471260
4	Foundation		510	1021	1276	765	765	765												5103
	Concrete																			
5	M 7.5 Grade		107	213	267	160	160	160												1067
6	M 10 Grade			163	327	408	245	245	245											1633
7	M 15 Grade			114	229	286	172	172	171											1143
8	Centering			526	1052	1315	789	789	789											5258
9	Screw Gearing Arranagement s									8	12	12	20							40
10	plastering						911	911	911	911	911	911	911	911	911	911				9110

#### PACKAGE 9

### CALCULATION OF MACHINERIES REQUIREMENT

CALCULATI	ON OF WACHINERIE	S NEW	OINCIVICINI	
Bund				
Hydraulic excavator & 23 Tippers / Lorries		=	6 Hours / Day	
( 3 Nos. X 2 Loads / hour X 6 Hour X 4 m <sup>3</sup> / trip )		=	3312 m <sup>3</sup> / Day	
For 1 month ( 20 Working days )	= 20 x 3312 m <sup>3</sup>	=	66240 m <sup>3</sup> / month 324913 m <sup>3</sup>	
Total quantity of earth work Working period for the earth work		=	5 Months	
Supply channel	<b>-</b> 3			
Hydraulic excavator 22 Nos.	@ 120 m <sup>3</sup> /day			
For 1 month ( 20 Working days )	= 22 Nos X 120 m3/ = 52800 m <sup>3</sup>	day X	20 days	
Total quantity of earth work Working period for the earth work	=367873 m <sup>3</sup> = 367873 / 52800		= 7 months	
Machinaries required for earth work:				
<ol> <li>Hydraulic excavator (in Nos.)</li> <li>Tippers / Lorries (in Nos.)</li> <li>Power roller (in Nos.)</li> <li>Vibrated compactor (in Nos.)</li> <li>Water lorries (in Nos.)</li> </ol>	25 26 3 3			
Mixer machine Total quantity of concrete Mixer machine required Material converyence	2 m <sup>3</sup> / Hour = 3165 4 Nos		For 6 Hours/ Day = Tippers / Lorries	12 m3/ day
Cement	10MT / Trip	=	1 Trip / day =	10MT / day
Sand	5.66m <sup>3</sup> / Trip	=	2 Trip / day = 2 Trip / day	11.32m³ / day
Metal / stone	5.60m <sup>3</sup> / Trip	=	3 Trip / day =	16.80m³ / day
Total quantity of cement Lorry required for conveyence	MT 792 / 10		79 Lorries	
Total quantity of sand Lorry required for conveyence	m3 1535 / 11.20		137 Lorries	
Total quantity of Metal Lorry required for conveyence	m3 2849 / 16.80		170 Lorries	

### **ARANIYAR SUB BASIN - PACKAGE NO. 9**

### FORM II

		RE	QUII	REME	ENT (	OF EQUIPM	ENTS AND MA	ATERIALS			
	E	EQUIF		NT R		RED IN		MATERIA	LS REQUIRED		
PACKAGE NO.	HYDRAULIC EXCAVATER	POWER ROLLER	VIBARATED COMPACTER	TIPPER / LORRY	WATER LORRY	CONCRETE MIXER MACHINE	CEMENT IN M T	SAND IN M <sup>3</sup>	METAL 40 MM IN M <sup>3</sup>	METAL 20 MM IN M $^3$	FUEL
09 / IAMWARM / WRO / ARNI / WORKS / II / ( 2009 - 10 )	25	3	3	26	3	4 Nos	792	1,535	868	1,981	

### **ARANIYAR SUB BASIN - PACKAGE No -9**

## **CONSTRUCTION METHODOLOGY**

SI.	Descriptions						Work	ing Mon	iths									Rainy Seaso		
No.	•	1	2	3	4	5	6	7	8	9	10	11	12	13	14	15	16	17	18	Total
	Earth work excavation																			
1	Scrub jugle	107900	107900																	215800
2	Bund		64983	81228	64983	64983	48737													324913
3	Channel		36787	55181	55181	73575	73575	40466	33109											367873
4	Foundation		421	842	1053	632	632	632												4210
	Concrete																			
5	M 7.5 Grade		96	193	241	145	145	145												964
6	M 10 Grade			108	215	269	162	162	161											1077
7	M 15 Grade			113	225	281	169	169	168											1124
8	Centering			443	885	1106	664	664	664											4425
9	Screw Gearing Arranagements									7	11	11	18							35
10	plastering						791	791	791	791	791	791	791	791	791	791				7905

### PACKAGE 10

### CALCULATION OF MACHINERIES REQUIREMENT

OALOGEATI	ON OF WASHINERIE	.O INEQ	OIILINEIVI	
Bund Hydraulic excavator & 23			au 75	
Tippers / Lorries		=	6 Hours / Day	
( 3 Nos. X 2 Loads / hour X 6 Hour X 4 m³ / trip )		=	3312 m <sup>3</sup> / Day	
For 1 month ( 20 Working days )	= 20 x 3312 m <sup>3</sup>		66240 m <sup>3</sup> / month	
Total quantity of earth work Working period for the earth work		=	326087 m <sup>3</sup> 5 Months	
Supply channel	3			
Hydraulic excavator 12 Nos.	@ 120 m³/day			
For 1 month ( 20 Working days )	= 12 Nos X 120 m3 = 28800 m <sup>3</sup>	/ day X	20 days	
Total quantity of earth work	=198015 m <sup>3</sup>			
Working period for the earth work	= 198015 / 28800		= 7 months	
Machinaries required for earth work:				
1. Hydraulic excavator (in Nos.)	15			
2. Tippers / Lorries (in Nos.)	26			
3. Power roller (in Nos.)	4			
4. Vibrated compactor (in Nos.)	4			
5. Water lorries (in Nos.)	4			
	2 m <sup>3</sup> / Hour		For 6 Hours/ Dov	
Mixer machine	2 III / Houl =		For 6 Hours/ Day =	12 m3/ day
Total quantity of concrete	3176			12 1110/ day
Mixer machine required	4 Nos			
Material converyence			Tippers / Lorries	
Coment	40MT / Trin	_	1 Trip / day –	10MT / day
Cement	10MT / Trip	=	= 2 Trip / day	10MT / day
Sand	5.66m <sup>3</sup> / Trip	=	= =	11.32m <sup>3</sup> / day
			3 Trip / day	2
Metal / stone	5.60m <sup>3</sup> / Trip	=	=	16.80m <sup>3</sup> / day
Total quantity of coment	MT			
Total quantity of cement  Lorry required for conveyence	775 / 10		78 Lorries	
Long required for conveyence	773710		70 Lorries	
Total quantity of sand	m3			
Lorry required for conveyence	1557 / 11.20		139 Lorries	
· •				
Total quantity of Metal	m3			

2859 / 16.80

Lorry required for conveyence

170 Lorries

# ARANIYAR SUB BASIN - PACKAGE NO. 10 FORM II

		RE	QUII	REME	ENT (	OF EQUIPM	ENTS AND MA	ATERIALS						
	E	EQUII		NT R		MATERIALS REQUIRED								
PACKAGE NO.	HYDRAULIC EXCAVATER	POWER ROLLER	VIBARATED COMPACTER	TIPPER / LORRY	WATER LORRY	CONCRETE MIXER MACHINE	CEMENT IN M T	SAND IN M <sup>3</sup>	METAL 40 MM IN M <sup>3</sup>	METAL 20 MM IN M $^3$	FUEL			
10 / IAMWARM / WRO / ARNI / WORKS / II / ( 2009 - 10 )	15	4	4	26	4	4 Nos	775	1,557	899	1,960				

### **ARANIYAR SUB BASIN -PACKAGE No -10**

## **CONSTRUCTION METHODOLOGY**

SI.	Descriptions						Work	ing Mon	ths									Rainy		
No.		1	2	3	4	5	6	7	8	9	10	11	12	13	14	15	16	17	18	Total
	Earth work excavation																			
1	Scrub jugle	120620	120620																	241240
2	Bund		65217	81522	65217	65217	48913													326087
3	Channel		19801	29702	29702	39603	39603	21782	17821											198015
4	Foundation		482	964	1204	723	723	722												4818
	Concrete																			
5	M 7.5 Grade		100	200	250	150	150	150												999
6	M 10 Grade			127	254	317	191	191	190											1270
7	M 15 Grade			91	182	227	136	136	136											908
8	Centering			509	1019	1273	764	764	764											5093
9	Screw Gearing Arranagements									8	12	12	21							41
10	plastering						910	910	910	910	910	910	910	910	910	910				9095

#### PACKAGE 11

### CALCULATION OF MACHINERIES REQUIREMENT

CALCULATI	ON OF MACHINERIE	S REQ	UIREMENI	
Bund Hydraulic excavator & 4				
Tippers / Lorries		=	6 Hours / Day	
( 3 Nos. X 2 Loads / hour X 6 Hour X 4 m <sup>3</sup> / trip )		=	3456 m <sup>3</sup> / Day	
For 1 month ( 20 Working days )	= 20 x 864 m <sup>3</sup>		69120 m <sup>3</sup> / month	
Total quantity of earth work Working period for the earth work		= =	345279 m <sup>3</sup> 5 Months	
Supply channel	2			
Hydraulic excavator 11 Nos.	@ 100 m <sup>3</sup> /day			
For 1 month ( 20 Working days )	= 11 Nos X 100 m3/ = 22000 m <sup>3</sup>	day X	20 days	
Total quantity of earth work Working period for the earth work	=157761 m <sup>3</sup> = 157761 / 22000		= 7 months	
Machinaries required for earth work:				
<ol> <li>Hydraulic excavator (in Nos.)</li> <li>Tippers / Lorries (in Nos.)</li> <li>Power roller (in Nos.)</li> <li>Vibrated compactor (in Nos.)</li> <li>Water lorries (in Nos.)</li> </ol>	28 25 6 6			
Mixer machine Total quantity of concrete Mixer machine required Material converyence	2 m <sup>3</sup> / Hour = 3653 5 Nos		For 6 Hours/ Day = Tippers / Lorries	12 m3/ day
Cement	10MT / Trip	=	1 Trip / day	10MT / day
Sand	5.66m <sup>3</sup> / Trip	=	2 Trip / day = 3 Trip / day	11.32m³ / day
Metal / stone	5.60m <sup>3</sup> / Trip	=	=	16.80m <sup>3</sup> / day
Total quantity of cement Lorry required for conveyence	MT 914 / 10		91 Lorries	
Total quantity of sand Lorry required for conveyence	m3 1770 / 11.20		158 Lorries	
Total quantity of Metal Lorry required for conveyence	m3 3287 / 16.80		196 Lorries	

# ARANIYAR SUB BASIN - PACKAGE NO.11 FORM II

		REC	QUIF	REME	ENT (	OF EQUIPM	ENTS AND M	ATERIALS							
	E	QUIP		NT R UMB		RED IN	MATERIALS REQUIRED								
PACKAGE NO.	HYDRAULIC EXCAVATER	-4	VIBARATED COMPACTER	TIPPER / LORRY	WATER LORRY	CONCRETE MIXER MACHINE	CEMENT IN M T	SAND IN M 3	METAL 40 MM IN M $^3$	METAL 20 MM IN M $^3$	FUEL				
11 / IAMWARM / WRO / ARNI / WORKS / II / ( 2009 - 10 )	28	6	6	25	6	5 Nos	914	1,770	997	2,290					

# ARANIYAR SUB BASIN -PACKAGE No -11 CONSTRUCTION METHODOLOGY

SI.	Descriptions		Working Months													Rainy easo				
No.	-	1	2	3	4	5	6	7	8	9	10	11	12	13	14	15	16	17	18	Total
	Earth work excavation																			
1	Scrub jugle	116440	116440																	232880
2	Bund		65268	81585	65268	65268	48951													326338
3	Channel		42578	63867	63867	85156	85156	46836	38320											425779
4	Foundation		483	966	1207	724	724	724												4828
	Concrete																			
5	M 7.5 Grade		111	222	277	166	166	166												1108
6	M 10 Grade			124	248	310	186	186	186											1241
7	M 15 Grade			130	261	326	196	196	195											1304
8	Centering			515	1031	1289	773	773	773											5154
9	Screw Gearing Arranagements									8	12	12	20							40
10	plastering						904	904	904	904	904	904	904	904	904	904				9040

### PACKAGE 12

### CALCULATION OF MACHINERIES REQUIREMENT

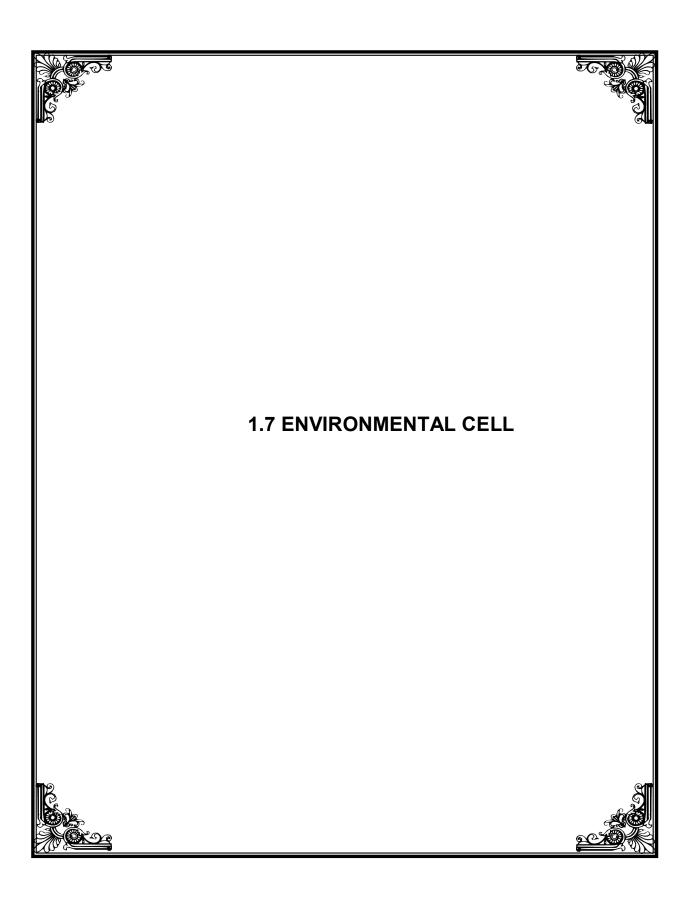
5, 12 5 2 KT	011 01 1111 101 1111 121 1121	o Q	011 (LIVILIVI	
Bund				
Hydraulic excavator & 24 Tippers / Lorries		=	6 Hours / Day	
( 4 Nos. X 2 Loads / hour X 6 Hour X 4 m³ / trip )		=	4608 m <sup>3</sup> / Day	
For 1 month ( 20 Working days ) Total quantity of earth work Working period for the earth work	= 20 x 864 m <sup>3</sup>	=	92160 m <sup>3</sup> / month 472092 m <sup>3</sup> 5 Months	
Supply channel	2			
Hydraulic excavator 22 Nos.	@ 120 m <sup>3</sup> /day			
For 1 month ( 20 Working days )	= 22 Nos X 120 m3/ = 52800 m <sup>3</sup>	day X	20 days	
Total quantity of earth work Working period for the earth work	=361470 m <sup>3</sup> = 361470 / 52800		= 7 months	
Machinaries required for earth work:				
<ol> <li>Hydraulic excavator (in Nos.)</li> <li>Tippers / Lorries (in Nos.)</li> <li>Power roller (in Nos.)</li> <li>Vibrated compactor (in Nos.)</li> <li>Water lorries (in Nos.)</li> </ol>	26 29 5 5			
Mixer machine Total quantity of concrete Mixer machine required Material converyence	2 m <sup>3</sup> / Hour = 5378 7 Nos		For 6 Hours/ Day = Tippers / Lorries	12 m3/ day
Cement	10MT / Trip	=	1 Trip / day	10MT / day
Sand	5.66m <sup>3</sup> / Trip	=	2 Trip / day = 3 Trip / day	11.32m <sup>3</sup> / day
Metal / stone	5.60m <sup>3</sup> / Trip	=	=	16.80m <sup>3</sup> / day
Total quantity of cement Lorry required for conveyence	MT 1367 / 10		137 Lorries	
Total quantity of sand Lorry required for conveyence	m3 2547 / 11.20		227 Lorries	
Total quantity of Metal Lorry required for conveyence	m3 4793 / 16.80		285 Lorries	

ARANIYAR SUB BASIN - PACKAGE NO. 12 FORM II

		RE	QUI	REMI	ENT (	OF EQUIPM	ENTS AND M	ATERIALS							
		EQUI		ENT R		MATERIALS REQUIRED									
PACKAGE NO.	HYDRAULIC EXCAVATER	POWER ROLLER	VIBARATED COMPACTER	TIPPER / LORRY	WATER LORRY	CONCRETE MIXER MACHINE	CEMENT IN M T	SAND IN M 3	METAL 40 MM IN M <sup>3</sup>	METAL 20 MM IN M <sup>3</sup>	FUEL				
12 / IAMWARM / WRO / ARNI / WORKS / II / ( 2009 - 10 )	26	5	5	29	5	7 Nos	1,380	2,570	1,379	3,461					

# ARANIYAR SUB BASIN -PACKAGE No -12 CONSTRUCTION METHODOLOGY

SI.	Danasis kiasa		Working Months														Rair	ny Sea	son	
No.	Descriptions	1	2	3	4	5	6	7	8	9	10	11	12	13	14	15	16	17	18	Total
	Earth work excavation																			
1	Scrub jugle	141960	141960																	283920
2	Bund		94418	118023	94418	94418	70813													472092
3	Channel		35181	52772	52772	70363	70363	38700	31663											351814
4	Foundation		623	1246	1558	935	935	935												6230
	Concrete																			
5	M 7.5 Grade		153	307	383	230	230	230												1533
6	M 10 Grade			154	308	385	231	231	231											1540
7	M 15 Grade			231	461	576	346	346	346											2305
8	Centering			666	1333	1666	1000	1000	999											6663
9	Screw Gearing Arranagements									9	14	14	23							45
10	plastering						1072	1072	1072	1072	1072	1072	1072	1072	1072	1072				10715



Report to accompany the estimate for the work of "Environmental Component in Detailed Project Report for Araniyar Sub Basin of Chennai Basin under TN – IAMWARM PROJECT"

#### **Estimate Amount: Rs 18.50 Lakhs**

Under TNWRCP, with World Bank assistance, special emphasis was given for the first time to assess the Environmental Status and degradation caused for all River basins in Tamilnadu. Soil Assessment study has been conducted by Environment Protection Training and Research Institute (EPTRI), Hyderabad. This institute has identified the Environmental issues, mitigatory measures and given their recommendations on the following issues.

- i) Environmental Issues
- Soil Erosion, Sand Mining
- Encroachment of river and tank

**Beds** 

- Poor Solid waste management
- ii) Social Issues
- Dry Land Agriculture
- Reduction in Livestock
- Women empowerment-SHGs
- No storing facilities
- Health problems due to industrial water pollution
- iii) Mitigatory Measures
- Non-judicial and excessive sand mining have to be controlled and regulated.
- Livestock services delivery and Management
- Common storage facilities may

be established

iv) Agency

 The above measures can be improved by the combined working of Environmental Cell wing and Animal Husbandry Department. The Environmental Cell of WRO assessed the Environmental impact on the quality of Surface and Ground water and Soil by collecting water & soil samples and testing them, preparation of Micro level Environmental Status Reports for all the River basins with the World Bank assistance for these works up to March 2004.

Also few Awareness programs & workshops were conducted to create Awareness on the Environmental issues & remedies among the public, farmers, Govt. officials and NGOs. Seminars were conducted to find out new techniques and methods developed recently to solve the Environmental problems.

Now under IAMWARM Project, focus is at each Sub Basin level to identify and prioritize the requirements for improvements to storage structures, rehabilitation, new schemes for water harvest, and diversification of crops. Any new schemes or rehabilitation of existing one, consideration of the Environmental issues pertaining to that area and remedial action to overcome the problems is must.

Under Chennai Basin, following Sub Basins are involved:

- 1) Kosathalaiyar Sub Basin
- 2) Araniyar Sub Basin
- 3) Cooum Sub Basin
- 4) Adyar Sub Basin
- 5) Gummidipoondi
- 6) Kovalam
- 7) Nagari
- 8) Nadhiyar

Accordingly, Environmental issues prevailing in the Araniyar Sub basin is taken up under IAMWARM Project.

#### 1.00 ARANIYAR RIVER

Araniyar River originates in Andhra Pradesh near Puthur at an altitude of 600 m above M.S.L. and run for a total length of 131 kms, which drains for an area of 1470 (out of 763 sq.km). The area of the Araniyar basin is 763 Sq.km. Uttukottai, Periyapalayam and Ponneri towns are located nearer to Araniyar. Length of the Araniyar river in Chennai river Basin is 66 km. Araniyar do not have any tributaries in the basin. The mouth of the Araniyar is at Pazhaverkadu which is north of Chennai City and enters in to Bay of Bengal. There is one Anicut and one dam in Andhra

Pradesh state boundary and two anicuts in Tamilnadu namely Annappanaicken Kuppam Anicut (A.N.Kuppam) and Lakshmipuram Anicut across Araniyar. This river segment in Tamil Nadu irrigates 174 irrigation tanks to an extent of 22319.115 Hectares. The Araniyar sub basin is located between latitude of 13° 25 to 13° 15 and longitude of 79° 45 to 80° 20 Registered Ayacut Area of 22319.12 Ha.

Araniyar Sub Basin area is 763Sq km. The Taluks covered in this sub basin are Ponneri, Gummidipoondi and Uthukottai of Tiruvallur district.

#### **HYDRAULIC PARTICULARS**

Length of Araniyar River in City Limit - 66 Km.

Total length of the River - 131Km

Catchment Area - 763 Sq. Km
Range of Average Annual rainfall - 1099 mm.
Gross Recharge of the Basin - 140.49m.

#### 1.1 Tanks Polluted by Aquatic Weeds:

It is observed that the Aquatic weeds growth Ipomoea, locally known as Kadal Palai, Prosopis Juliflora, Water Hyacinth and Nanal are found to be in almost 80 % of the tanks. The plant growth varies from 40 % to 80 % in various tanks. In general weeds growth restricts the water storage and loss in capacity of the tanks. Annappanaicken Anicut system in Araniyar river is seen with Water Hyacinth, Ipomea and Prosopis.

#### 1.2 Domestic Sewage and Municipal Solid Waste:

Sewage is being leached into the ground or directly into the nearby drains and streams. Practically there is no sewage discharge of domestic effluent in the case of villages and they create non point pollution. It is essential to conduct awareness programmes in the sub basin to avoid domestic pollution in the sub basin. It is also essential to give training to make use of the waste as worth manure by Vermicomposting techniques.

#### 1.3 Industries:

There are about 74 Nos of Red category industries in this sub basin. Majority of red category industries found in Araniyar sub basin are Chemical Industry, Foundry and Engineering. Most of the industries are situated in Ponneri and Gummudipoondi taluks, far away from the river course. Only few numbers of small textile units located in Arani Village near Periapalayam and letting the dying effluent into Araniar river. Since the effluent from these industrial units having very small quantity there is no major impact created by this action. Out of the total industries located in Araniar 9 industries are classified under Red Category.

Out of the 74 red category industries in Araniar basin, nearly 80% of the industries are consuming less than 10KLD of water for the industrial production. Out of the 30 industries generating the effluent, 25 industries using the treated water for their own purposes.

#### 1.4 Sand mining:

One of the major problem in river basin related to Sand Mining as it poses major threat to River Bed. Sand quarrying for construction and other purposes is growing at an alarming rate which causes failure of Anicuts and Diversion structures, stagnation of water in the deep mined river bed causing consequent health hazards. This needs to be prevented by all means.

#### 1.5 Encroachment:

This river basin is being encroached for various kinds of activities; this includes urban activities, farming activities and industrial activities, which may ultimately narrow down the flow of river. This would generally increase the chances of occurring flood during monsoon period by arresting the free flow of water in the river.

Therefore, legal measures should be strengthened in order to prevent more tanks being encroached upon and get lost. Encroachment also caused due to dumping of solid waste especially along the urban areas, the areas in Sholavaram, Arani, and Periyapalayam having this problem which arrest Ground water recharge to a greater extent. This needs continuous monitoring to check the encroachment to safeguard the tank in the Chennai river basin.

#### 1.6 Sea water intrusion

Due to indiscriminate drawl of ground water, seawater intrusion has started in many places, resulting in soil loosing their fertility and found uneconomical for cropping. A seawater instruction is noticed around Minjur belt, north of chennai. The aquifers in Minjur area are tapped for Chennai Water Supply. According to the study carried out the Ground water department the sea water-fresh water interface, which was 4.9 Km from the coast in 1987 has moved to 6.5 Km during 1992. The interface was further advancing and as on year 1995, was traced to a distance of 12 Km from the coast on west direction and 13 Km in 1998. Due to this soil has been affected in about 10000 ha. in Gummidipoondi and Ponneri Taluks.

#### 1.7 Disease Prevalence:

The disease profile indicates that acute Diarrhea is a major disease prevailing in the basin. In addition, Dysentery and Jaundice are prevalent in the basin. This is due to contamination of sewage water and lack of knowledge with the people to boil and drink the water for safety reasons.

#### 1.8 Social Issues:

The social problems identified in the sub basin are reduction in Livestock, Poor drinking water supply, poor sanitation and poor marketing facilities. During monsoon period, the field in Minjur, Sholavaram, Ponneri blocks fields become submerged due to high tide waves and the recession of water takes place very slowly due to poor drainage facility.

#### 2. Water Quality and Quantity:

#### a) Surface water quality of the basin

The surface water quality is generally good. Water can be utilized for irrugation purpose, however it need treatment before using drinking purpose.

#### b) Ground water quality of the basin

Only in selected points in Araniar areas especially in Ponneri and Tiruvallore area the EC values exceeds the desirable limit and pH values exceeds near the urban area of Arani, this needs proper attention to

# control the values within 8.3. and in the rest of the areas the values are in upper limit touching 8.5, needs attention.

#### c) Water Potential of the Sub Basin

.No	Name of the Sub Basin	Utilizable ground water recharge in MCM	Net ground water in MCM	Balance potential in MCM	Percentage of development
1	Araniyar	140.49	69.10	71.39	49.18

#### 3.0 ENVIRONMENTAL ACTIVITIES SO FAR CONDUCTED:

The following activities have been conducted in this basin

- 1) River basin monitoring
- 2) Awareness Programmes

#### 3.1 River basin monitoring:

Water samples have been collected in the identified sampling points and also at polluted tanks. Based on the water quality and data collection, environmental status report has been prepared.

#### 3.2 Awareness Programmes:

Environmental Awareness Programmes have been conducted throughout the basin by inviting all the line departments, farmers, Public and NGOs. These programmes had made the people to interact with the departments' representatives and to address the local environmental issues. Also, the environmental protection schemes of the Government have reached the people through the programmes.

The importance and the benefit of Solid waste management, water conservation techniques; organic farming and Tree plantation has reached the participants, from the lectures of the experts and through pamphlets. Tree Saplings has also been distributed to the participants and it had created interest in tree plantation by utilizing the sullage water.

#### 4. ENVIRONMENTAL ACTIVTIES PROPOSED:

#### 4.1 River Basin Monitoring:-

To monitor the quality of water and soil and create database regarding the environmental status for the sub basin, the following activities are proposed at the sub basin level.

#### 4.2 Collection and testing of water and soil samples:

Water samples were collected and tested in the sub basin at identified sampling points regularly from the year 2002. Water samples will be collected and tested in the identified sampling points and also at polluted tanks in the sub basin. Soil samples will be collected according to the necessity arising in the sub basin.

Continuance of collection and testing of water samples is essential, as good and long range data will enable to understand the problems more precisely. Hence, now it is proposed to collect and test water samples at identified points in addition for a period of **Three years** to assess the environmental impact on the quality of surface water of this sub basin more accurately.

In addition to the above identified locations, water samples will also be collected and tested at regular intervals from tanks and nearby wells to estimate the level of pollution where sewage is directly let into tanks and channels to assess the impact of pollution on the quality of surface and ground water.

Soil samples are to be collected from the selected locations to assess the impact on the quality of soil due to various environmental problems like use of chemical fertilizer and pesticides and using the polluted water. From these locations, number of samples at regular interval has to be collected and tested to determine precisely the impact on the degradation of the quality of the soil. Therefore testing of soil samples are found essential.

Under this item, following provisions have been made:

- 1. Testing charges for water and soil samples
- 2. Provision of labour charges , purchase of materials, conveyance , hiring of Jeep driver, computer operator etc.,

#### 4.3 Environmental and social knowledge base analysis and

#### **Development**

Village level environmental and social data will be collected to dissipate knowledge amongst villagers for development activities.

Transfer of technical know-how for solid waste management system including source segregation, recycle of dry waste and linkage with user agencies.

Now a new scheme for solid waste management plan is under implementation in all municipalities and Panchayats. Under this scheme, collection tank for disposal and non-disposable garbage have been constructed in most of the local bodies. But recycling the waste and converting the solid waste into manure and production of energy from them are yet to be come up.

Hence demonstration and action programs are planned with user agencies and necessary field visits are programmed to transfer of technical know how for solid waste management system.

#### 5. Social and Environmental Awareness Campaign:

Conducting Environmental and social Awareness meeting, Programme, demonstration and exhibitions on various environmental and social related issues including capacity building:

Awareness programmes are essential to create awareness among the public about environmental aspects and the action to be taken by them to remove or reduce the impacts due to the environmental problems.

Hence to create and motivate the people, awareness programmes are to be conducted in the villages of the sub basin. It is also proposed to conduct awareness meetings in school / institutions and also for WRO officials/ line department officials, conduct workshops at sub basin level and at Region level, provide exposures and field visit to eco friendly practices, during the study period of three years covering the following subjects in addition to placing stickers, tin sheets and pamphlets containing messages about environmental awareness.

- Sanitation
- Solid waste treatment
- Sewage treatment and converting the same into Gas
- Natural farming ,herbal gardening

• Conversion of aquatic weeds into manure etc.,

#### **Mode of Execution:**

All the works proposed are to be carried out by outsourcing through an Educational Institute.

#### 6.0 Total Cost.

The total Proposal cost works out to Rs. 18.50 Lakhs.

(Rupees Eighteen lakhs and fifty thousand only).

(EN	NVIRONMENTAL	COMPONENT)					
Name of River Basin	Chennai River	Basin					
Name of Sub Basin	Aaniyar Sub Basin						
Name of WUA	16 Nos already formed, 114 Nos yet to be formed						
Name of Division	Araniyar Basin	Division, PWD, WRO	, Chennai-5				
Name of Sub-Division	Araniyar sub di	vision, PWD, WRO, P	onneri				
District	Thiruvallur						
Taluk	Ponneri	Gummidipoondi	Utthukottai				
Block	Minjur	Gummidipoondi	Poondi				
	Cholavaram	Ellapuram					
Name of Tanks severely affected by the Aquatic weeds:	·						
Domestic Sewage (Name of River/ Tank with specific location polluted by Domestic sewage)	Sewage generated are disposed in land & tanks						
Municipal Solid Waste (Name of River/ Tank with specific location where Municipal solid waste is dumped)	Solid generated cause ground v	d are disposed in land vater pollution.	& tanks which may				
Industries	List Enclosed						
Water Quality Status:							
i) Ground Water	Only in selected points in Araniyar areas especially Ponneri and Thiruvallur area, the EC values exceeds desirable limit and PH values exceeds near the urban a of Arani is within upper limit touching 8.3 and in the res the areas the values are in upper limit touching 8.5. T and Total hardness level in most of the places along river course. This needs close attention to monitor pollution source to contain the same within limit.						
ii)Surface Water		gation purpose, how	lly good. Water can be ever it need treatment				

## "Environmental Component in Detailed Project Report for ARANIYAR SUB BASIN of Chennai Basin under TN – IAMWARM PROJECT"

### **DETAILED ESTIMATE**

	<u>-</u>	_			
SI No	Description of work	No	Meas	urement	_ Contents
31110	Description of work	140	L	B D	Contents
I.	Environmental Social Monitoring of water and soil quality testing and agency or any educational institui	document tion)	ation. (By f		
1	Collection and testing of water samp	les and So	il samples		
a)	Water samples collected from river & tanks for a period of <b>Three years</b>	36			36 Nos
b)	Soil samples collected from irrigation fields for a period of <b>Three years</b>	9			9 Nos
c)	Hiring Jeep driver for the Dept Vehicle	1No	3x2 =	6 Months	6 months
d)	Collection and conveyance charges including all purchases like cans, chemicals, Documentation of test results including labour charges.	LS			LS
II	Environmental Social knowledge development (By fixing nodel a instituition)	agency o	r any educ	ational	
	Preparation of Impact Assessment re @ every 6 months and documentation		expert analys	sis for 3 yrs	
a)	Impacts due to project investment.	LS			LS
b)	Other impacts observed in the river basin.	LS			LS
III.	Transfer of technical know how system including source segre and linkage with user agencies any educational instituition)	gation, re	cycle of di	ry waste	

(a)	Motivating the local bodies for Soild waste management project and Sewage treatment plants to prevent pollution of water sources and using for irrigation by transfering technical know how through demonstration Documentary film and Technical visit.	L.S.			L.S.	
b)	Promoting Entrepreneurship Policy for Eradication for weeds by setting up Bio gas Plant / Vermi compost By WUA through Awareness creation, Demonstration and consultative meeting and pilot study.	L.S.			L.S.	
c)	Herbal garden in institutions	1 x 2 Nos.			2 Nos.	
IV.	Conducting Environmental and programme, demonstration an environmental and social relate building.(By fixing nodel agencinstituition)	d Exhibition	ons on v including	arious g capa		
a)	Printing Stickers, Pamphlets, Tin sheets, Providing Banners for Propagating Environmental Awareness among public	LS			LS	
b)	Conducting Awareness Programs for Public	LS			LS	
c)	Conducting Meetings for WRO officials / line department officials.	1 x 1			1	No
d)	Conducting Meetings in School/ Institution	3 x 2			6	Nos
e)	Conducting Workshop at sub basin level	1 x 1			1	No
f)	Environmental fair / exhibition, benchmarking, recognition of good eco friendly practices, green awards.	1 x 1			1	No

g)	Preparing and publishing Environmental Atlas for the Sub Basin for the use of Line departments / Institutions for better Management of Sub basin	LS	LS
h)	Environmental related books/ journal, publishing, Annual report for the sub basin	LS	LS
i)	Documentation of the entire activities, Videofilms,hire purchase of LCD,Preparation of sub-basin maps of all size & Upgradation of computer and accessories.	LS	LS
j)	Exposure to field visit and Eco- friendly practices and environmental monitoring.	LS	LS
k)	Engaging Computer Operator grade-II for the preparation of reports, Documents etc	4 Months	4 Months
V)	Unforreseen Items	LS	LS

## "Environmental Component in Detailed Project Report for ARANIYAR SUB BASIN of Chennai Basin under TN – IAMWARM PROJECT"

#### ABSTRACT ESTIMATE

	1		ABSTRACT_ESTIMATE	ı					
S.No		Qty	Description of Work	Rate	Per	Amount			
I.	Environmental Social Monitoring of river basin including peroidical water and soil quality testing and documentation. (By fixing nodel agency or any educational instituition)								
a)	36	Nos	Water samples collected from river & tanks for a period of Three years	6441	Each	231876			
b)	9			10964	Each	98676			
c)	6	months	Hiring Jeep driver for the Dept Vehicle@ RS 151.80 /day	/day	23681				
d)		LS	Collection and conveyance charges including all purchases like cans, bottles,chemicals,Documentation of test results including labour charges.	LS		5000			
II			ntal Social knowledge base analysis and dev lodel agency or any educational instituition)	elopmen	t				
			Preparation of Impact Assessment report with expert analysis for 3 yrs @ every 6 months and documentation for						
a)		LS	Impacts due to project investment.	LS	3	300000			
b)		LS	Other impacts observed in the river basin.	LS	3	100000			
III.	inc use	luding s	technical know how for solid waste manager ource segregation, recycle of dry waste and ies. (By fixing nodel agency or any education	linkage v					

a)		L.S.	Motivating the local bodies for Soild waste management project and Sewage treatment plants to prevent pollution of water sources and using for irrigation by transfering technical know how through demonstration Documentary film and Technical visit.	LS	60000
b)		L.S.	Promoting Entrepreneurship Policy for Eradication for weeds by setting up Bio gas Plant / Vermi compost By WUA through Awareness creation, Demonstration and consultative meeting and pilot study.	LS	90000
c)	2 Nos. Herbal garden in institutions		30000	60000	
IV.	pro	ogramme vironme	g Environmental and social Awareness meeting, demonstration and Exhibitions on various ntal and social related issues including capacy of the property of the	city	
a)		LS	Printing Stickers, Pamphlets, Tin sheets, Providing Banners for Propagating Environmental Awareness among public	LS	30000
b)		LS	Conducting Awareness Programs for Public	LS	300000
c)	1	No	Conducting Meetings for WRO officials / line department officials.	20000	20000
d)	3	Nos	Conducting Meetings in School/ Institution	20000	60000
e)	1	No	Conducting Workshop at sub basin level	100000	100000
f)	1	No	Environmental fair / exhibition, benchmarking, recognition of good eco friendly practices, green awards.	50000	50000
g)		LS	Preparing and publishing Environmental Atlas for the Sub Basin for the use of Line departments / Institutions for better Management of Sub basin	LS	100000
h)		LS	Environmental related books/ journal, publishing, Annual report for the sub basin,	LS	15000

i)	LS	Documentation of the entire activities, Videofilms, hire purchase of LCD, Preparation of sub-basin maps of all size & Upgradation of computer and accessories.	LS		30000
j)	LS	Exposure to field visit and Eco-friendly practices and environmental monitoring.	LS		150000
k)	4 Months	Engaging Computer Operator grade-II for the preparation of reports, Documents etc	204	/day	21216
V)	LS	Unforeseen Items	LS		4551
		Total			1850000

(Rupees Eighteen lakhs and fifty thousand only)

## Environmental Activities in Araniyar Sub-Basin of Chennai River Basin under **IAMWARM PROJECT**

## **Working Sheet**

## **Water Samples**

1	Testing Charges rate as per ground water division (Dept) (Partly)	650.00	/Sample
2	Testing Charges rate as per SGS Laboratory (private) (Total Coliform,Faecal Coliform, Pesticides Residual) (Partly)	5250.00	/Sample
3	Service Charges @ 10.30 %  TOTAL	540.75 6440.75 <b>6441</b>	(or)
1	Soil Samples Testing Charges rate as per SM & R Division (Dept) (Partly)	6000	/Sample
2	Testing Charges rate as per SGS Laboratory (private) ( Pesticides Residual) (Partly)	4500	/Sample
	Service Charges @ 10.3 % TOTAL	463.50 10963.5 <b>10964</b>	(or)

## **SAMPLING POINTS**

ARANIA Anicut	AR SUB BAS	IN	ORI	GIN: Suruttapalli
SI. No	Sampling code No.	Location	Distance from origin, km	Remark
1	10101	100 m down stream of Causeway across Araniar.	25	Causeway across Araniyar between Periyapalayam and Uthukottai.
2	10102	Down stream side of bridge across Araniyar on Chennai-Nellore National Highway near Puduvayal.	38	Puduvayal bridge is located at 35 <sup>th</sup> Km from Chennai on Chennai-Nellore National Highway.
3	10103	300 m Upstream of Lakshmipuram Anicut	50	Lakshmipuram Anicut is suituated near Perumpedu village of Ponneri Taluk, whih is 3 km from Ponneri.

### Status of Sewerage Condition in Araniyar sub basin

Towns	Population 2001	Estimated Sewage Generation	Existence of Sewerage Under Ground	Open (C/P)	Upto Primary	Upto Secondary	Upto Teritiary	No Treatment	Nat	cure of dispos quantity	sal and
		(MLD)	(C/P)	,					Water	1	
									River	Reservoir	Land
Town Panchayats (Urban)											
Ponneri	24,205	5.4	-	Р	-	-	-	Yes	-	-	5.4
Uthukottai	10,639	-	-	Р	_	-	-	Yes	-	-	-
Gumudipoondi	16,116	3.3	-	Р	-	-	-	Yes	-	-	3.3

### Status of Solid Waste Management in Araniyar Sub basin

Towns	Population 2001		Solid Waste Management		Workers for solid wastemanagement  Total		waste management		
	2501	'	(Tonnes)		No.	No./1000	Availability		
		Generation	Collection	Collection Efficiency %		Population	Yard	Yes/No	Production
Town Panchayats (Urban)									
Ponneri	24,205	NA							
Uthukottai	10,639	NA							
Gumudipoondi	16,116	NA							

