




TN – IAMWARM PROJECT

UPPATHURAR SUB BASIN

DETAILED PROJECT REPORT WATER RESOURCE DEPARTMENT







INTRODUCTION

GENERAL:

Agriculture is the dominant sector in the Indian economy. Tamilnadu, which is supposed to be the next state to Rajasthan in average annual rain fall depends largely on the surface water irrigation as well as ground water irrigation. The state has used the surface and ground water potentials to the maximum limit and hence the future development and expansion depends only on the efficient and economical use of water potential and resources available.

To achieve the water use efficiency it is necessary to improve and upgrade the existing conveyance system and also to introduce modern irrigation methods.

With the above objectives a comprehensive programme has been proposed with Multi disciplinary approach.

DESCRIPTION OF THE VAIPPAR BASIN:

The Vaippar river Basin is one of the Major river basins in TamilNadu having a drainage area of 5423 Sqkm. It is bounded by Vaigai basin and Western Ghats on the western side. Tamarabarani and Kallar river basin on southern side and Gundar river basin on northern side. The basin area is covered in 4 districts namely Virudhunagar 68%, Thoothukudi 20%, Madurai 7%, and Thirunelveli 5%. The length of the Vaippar river is 112 kms finally it debouches in to Gulf of manner.

This basin has been divided into 13 Sub-basins namely as follows:

- 1. Nichabhanadhi
- 2. Kalinkalar
- 3. Deviar
- 4. Nagariyar
- 5. Sevalperiyar
- 7. Vallampatti odai.
- 8. Sindapalli Uppodai
- 9. Arjunanadhi
- 10. Gowshiganadhi
- 11. Uppathurar
- 12. Senkottaiyar
- 13. Vaippar Main

DESCRIPTION OF THE UPPATHURAR SUB BASIN:

Uppathurar Sub Basin lies in the South of Vaippar. Valampatti Odai sub basin lies in the west and the tail end of Vaippar sub basin lies in the east of Uppathurar sub basin. Uppathurar originates at an altitude of about 100 m above M.S.L near llaiyarasanendal area of Sankarankoil taluk of Tirunelveli District. Another small stream which originates at an altitude of about 120 m above M.S.L near Devarkulam area of Sankarankovil taluk also joins Uppathurar near Sundaralingapuram village in Kovilpatti taluk of Thoothukudi District. After the confluence of the river is also called as Uppathurar. The river crosses the National High Ways NH-7 near Nalli Chattiram in between Kovilpatti and Sattur. In this portion the river passes through Sattur taluk of Virudhunagar District up to Uppathurar. Then it enters into Vilathikulam taluk of Thoothukudi District and joins with Vaippar near Kilnattukurichi village of Vilathikulam taluk. The total distance of this river is about 17 Km. Kovilpatti is the major town lying in this basin.

As the stream starts only from plain catchment, there is no hilly catchment area. The total drainage area is 407 Sq.Km. Kovilpatti, Sattur and Vilathikulam are the three rainfall stations which have got influential effect to this basin. Out of the three, the influential effect of Kovilpatti is greater than the other two. There is only two anicut one is called Nalli anicut across the Odai. and the other one is called ayyaneri anicut. The system anycut of nalli anicut is 85.05.00 ha and the ayyaneri anicut is 84.21.00 ha. The non-system ayacut under this basin is 644 ha. Thus the total irrigable area is 468.60 ha.

The Uppathurar sub basin is located between the latitude 9°-10′.00″ N and 9°-15′.00″ N and longitude 77°-45′.00″ E and 78°-00′.00″ E. The command area of this sub basin comes under the Sattur taluk of Virudhunagar District and Ettayapuram taluk and Kovilpatti taluk of Thoothukudi District.

AYACUT DETAILS:-

Virudhunagar District:

Sattur Taluk	:	85.05.00 Ha
Sub Total	:	85.05.00 Ha

Thoothukudi District:

Ettayapuram Taluk	:	180.31.00 Ha
Kovilpatti Taluk	:	203.24.00 Ha
Sub Total	:	383.55.00 Ha
Total	:	468.60.00 Ha

SCOPE OF THE PROJECT:-

The water Resources Organisation in coordination with the following line departments have proposed to improve the irrigation service delivery and productivity of irrigated agriculture with effective integrated water resources management in these sub basins. The line departments are

- 1. Agriculture Department
- 2. Department of Horticulture and Plantation Crops.
- 3. Agriculture Engineering Department
- 4. Tamil Nadu Agricultural University
- 5. Department of Agricultural Marketing and Agribusiness services
- 6. Animal Husbandry and Veterinary services.
- 7. Fisheries Department
- 8. Environmental cell of Water Resources Organisation.

WATER RESOURCES ORGANISATION:-

In order to improve the conveyance and operational efficiency, it is now proposed to improve and modernize the structural components in Uppathurar Sub basin.

- Training the River by removing the Shoals accumulated in the U/S and D/S of the Anicuts & evicting the encroachments by earth work excavation using Machineries.
- Repairs to the damaged anicuts.

- Desilting the supply channels & Surplus courses by earth work excavation using machineries.
- Providing revetments and retaining walls in selective area of the supply channels.
- Strengthening the tank bund by desilting the tank using machineries.
- Repairs to the damaged weirs
- Reconstruction of Collapsed sluices
- Repairs to the damaged sluices
- Providing revetments and retaining walls in selective area of the tanks scour vents etc.,
- Removing, Repairing and refixing in position of the existing S.G.
 shuttering arrangements and providing locking arrangements etc.,

UPPATHURAR SUB BASIN:-

It has following anicuts

SI.No.	Name of Anicut	Tanks benefited
1.	Ayyaneri anicut	Puduappaneri
2.	Nalli anicut	Nalli Big tank

The Uppathurar sub basin has the following P.W.D. tanks.

SI.No.	Name of tank	Ayacut in Hec.
1.	Puduappaneri tank	84.21.00
2.	Chitrampatti tank	119.03.00
3.	Nalli Big tank	85.05.00
4.	Meenakshipuram	53.64.00
5.	Karupur	126.67.00

CLUSTER WISE / CONVERGENT TABLE

Name of Sub Basin: Uppathurar

District: Viruthunagar and Thoothukudi

SI	Name of the cluster/	Tota	al Ayacu	t (Ha)	Tot	tal Area (Ha				Agric	ulture	TNAL		Horticul		Ag marke	ri eting	АН	D	Fishe	ries	1	nimal bandry
No.	Infrastructure/ Village	FI	PI	Gap	Wop	WP	Focu s crop	WR	10	Act	No./ Ha	Act	No ./ Ha	Act	No ./ Ha	Act	No./ Ha	Act	No./ Ha	Act	No./ Ha	Act	No./ Ha
1	2	3	4	5	6	7	8	9		10	11	12	13	14	15	16	17	18	1 9	20	21	22	23
	Cluster I																						
1	Nalli Big Tank	30.00	5.00	50.05	35.00	58.29	Paddy Maize Block Gram Bhendi	Bund st, Slu, Re WRC SCI WRE	3000 2 1 2000 1	Sri Demo Maize Pulse s	3 9 10 10	AEP BHENDI TOMATO	1 5 1	Bhendi Tomato Chillis	5 1 15	IEC	1	IHC DMM TF IEC	1 5 1	-	-	-	-
	Cluster II																						
2	Chitampatty tank	-	2.50	115.30	2.50	57.38	Paddy Maize Pulses Bhendi	Bund st, Slu, Re WRE Corewall	2950 3 1	Maize	3	PULSES	3	BringalC hillis	8 13	IEC	1	IHC DMM TF IEC	1 5 1	-	-	DRIP FP FCL	2.0 1 750m
	Puthuappaneri tank	-	2.53	81.70	2.53	40.53	Paddy	Bund st,	2050	Maize	3												
3							Maize Pulses	Slu, Re SCI WRE	3 500 1	Pulses	6			-	-	IEC	1	IHC DMM TF IEC	1 5 1 1	-	-	DRIP FP FCL	1.0 1 550m
	Total		5.03	197.00	5.03	97.91																	
	Cluster - III																		+ +		_		
4	Karuppur Tank	60.02	6.6	61.30	66.62	93.90	Paddy Maize Pulses	Bund st, Slu, Re WRE	1900 2 1	Sri Maize	6 2	Pulses Sun flower	1	Bringal Chillies	2 10	IEC	1	IHC DMM TF IEC	1 5 1	ACQA DOC IEC	1 1 1	Sprin g FP FCL FM	2.0 2 800m 2
5	Meenakshipuram Tank	-	2.5	51.10	2.5	26.32	Paddy Maize Pulses	Bund st, Slu, Re SCI WRE	2010 2 3000 1	Maize Pulses	2 3	Sri	6	-	-	IEC	1	IHC DMM TF IEC	1 5 1	-	-	Sprin g FCL FM	2.0 350m 2
	Total	60.02	9.10	112.40	69.12	120.22																	
	Grant Total	90.02	19.13	359.45	109.15	276.42																	

NOTE:

B.S- Bund Standard

S. Re - Sluice repair

W.R. - Weir repair

W.R.C - Weir Re - Construction

S.C.I - Supply Channel Improveme

Cluster Convergence Table-Illrd Phase Sub-basins (Abstract For Each Cluster)

	Name of	the Sub-Basin:	UPPATHURAR															Distri ct:				Viruo	hunagar and T	hoothukudi
Cluster with	Name of	Name of the	Total A	yacut area in	На.	т	otal area	in ha	WR	lD.	Agric	ulture	Hortic	ulture	A	ED	TN	AU	Agr	i. Mark.	АН	D	Fishe	eries
the name of the tank	the cluster Blocks	cluster Revenue Villages	F1	P1	Gap area	WOP	WP	(Focus crop)	Activities	Nos. & length	Activities	Nos./Ha	Activities	Nos./Ha	Activities	Nos./Ha	Activit ies	Nos./ Ha	Activi ties	Nos./Ha	Activities	Nos./Ha	Activities	Nos./Ha
Cluster I																								
Nalli Big Tank	Sattur	Nalli	30.00.00	5.00.00	50.05.00	35.00.00	58.29	Paddy Maize Blackgram Bhendi	B.S, S.Re, W.R.C, S.C.I, W.Re	3000, 2, 1, 2000, 3	SRI HYBRID, DEMO	3, 2 1	AEP BHENDI TOMATO	1 5 1							IHC, DMM, TF, IEC	1, 5, 1, 1		
Cluster II																								
Chitrampatty	Kovilpatty	Chitrampatty	-	5.00.00	197.00.00	5.00.00	97.91	Paddy Maize Pulses Bhendi	B.S, S.Re, Corewall W.Re	5000, 6, 3, 1,	SRI Hybrid Demo Vermi	4 6	AEP BHENDI TOMATO	2 10 2							IHC, DMM, TF, IEC	1, 5, 1, 1		
Cluster III																								
Karuppur	Pudur	Karuppur	58.00.00	7.50.00	61.17.00	65.50.00	120.22	Paddy Maize Pulses	B.S, S.Re, W.Re, S.C.I	3910 4, 2, 1	SRI HYBRID, DEMO	3, 4 4	AEP BHENDI TOMATO	2 10 2							IHC, DMM, TF, IEC	1, 5, 1, 1		


Note:

B.S - Bund Standard S.Re - Sluice Repair

W.R - Weir Repair

W.R.C - Weir Re-Construction

S.C.I - Supply Channel Improvements



UPPATHURAR SUB BASIN

1.2.HYDROLOGY

1.2.1 CATCHMENT AREA:

The catchments area of this Sub Basin is 487 SqKm. This Sub Basin receives rain fall from North – East monsoon . During summer, the rain fall received is more or less equal to that of South – West monsoon. There are 24 non – system tanks under the control of WRO, PWD with a total registered ayacut of 498.60.00 Ha. But at present only 109.15.00 Ha is being cultivated during the Ist Crop.

1.2.2 HYDROMETROLOGY:

The weather data observed at Kavalur water shed, maintained by the Chief Engineer, PWD, WRO, State Ground Water and Surface Water Resources Data Centre, Chennai is used for analysis, since long term data is available.

1.2.3 RAIN FALL:

There are three influencing rain fall station in this Sub Basin namely Aruppukottai, Sattur and Vilathikulam. The mean arial annual rainfall of this sub basin is 719 mm. The South -West monsoon rainfall is 145 mm and that of North- East monsoon rainfall is 380 mm. Remaining 194 mm of rainfall is in winter and summer seasons.

1.2.4 CLIMATE:

The annual temperature varies from 23.94°C to 34.89°C . The average mean temperature is 29.33°C .

RELATIVE HUMIDITY:

The average relative humidity is 62.47 %.

WIND SPEED:

The average wind speed is 62.47 Km / hour. Increase in wind speed occurs during the cyclone which occurs mostly in November.

SUN SHINE:

The average sun shine hours is 7.29 hours per day.

1.2.5: SOIL CLASSIFICATION;

Soils classification maps have been prepared in 1996 by the National Bureau of Soil Survey and Land Use Planning, Bangalore(NBSS) in co operation with the Department of Agriculture of Tamilnadu . Based on this, the predominant soil order found in this Sub Basin, are Inceptisol, Alfisol, and vetisols.

1.2.6 LAND HOLDINGS:

Category	Size of Holdings	Numbers	% to total
Marginal	Below 1.00 ha	320	57.66
Small	1.00 – 2.00 ha	147	26.49
Medium	2.00 – 5.00 ha	85	15.32
Big	5.00 ha & above	3	0.53
	TOTAL	555	100.00

1.2.7.DEMOGRAPHY:

There are five blocks lying partially in this Sub Basin. They are Aruppukottai, Sattur and Virudhunagar Blocks of Virudhunagar District and Pudur and Vilathikulam Blocks of Thoothukudi District. The population details were obtained from the Director of Statistics, Chennai are used for calculation of domestic water requirement.

Name of sub basin	Total	Total number of		Population							
	number of	villages									
	blocks		2004	2010	2025						
Senkottaiyar Sub	3	9	207835	231943	305494						
Basin											

1.2.8 WATER POTENTIAL:

Surface Water Potential : 18.00 M Cum
Ground Water Potential : 60.34 M Cum
Total : 78.34 M Cum

1.2.9 LIVE STOCK POPULATION:

Name of	Cattle	Buffalo	Sheep	Goats	Pigs	Dogs	Others	Poultry
Sub basin								
Uppathurar	91.19	7754	35293	22334	1759	1550	315	50097

Baisn						
Water	2004	2010	2025			
Requirement	0.14	0.10	0.15			

1.2.13 INDUSTRIES & MONTHLY WATER DEMAND in M cum:

Name of	Name of Medium Industries					stries	Water Requirement			
sub basin	2004	2010	2025	2004	2010	2025	2004	2010	2025	
Uppathurar Sub basin	9	13	21	1853	2527	4212	0.28	0.38	0.64	

TANKS MAINTAINED BY PANCHAYAT UNION IN UPPATHURAR SUB BASIN

SI No	Name of village	Name of tank	Ayacut in Ha	
	Sattur Union, Virudhunagar Dt.			
1.	Karisalpatty	Karisalpatty	4.94	
2.	Sindhuvampatty	Kosavankulam	6.09	
3.	Sindhuvampatty	Periyakulam	16.19	
4.	Kanchampatty	Periyakulam	10.53	
5.	Kanchampatty	Keelakulam	4.13	
		SUB TOTAL	41.88	

Tuticorin District, Pudur Union

6.	Karuppur	Karuppurkulam	26.45
<u>Kovi</u>	lpatti Union		
7.	Karisalkulam	Avalnatham	31.26
8.	Meenakshipuram	Meenakshipuram Kulam	4.52
9.	Kadalaiyur	Varathampatti Kulam	3.51
10.	Chettikulam	Chettikulam	9.02

Kuruvikulam Union

11.	Elayarasanendal	Poovankavalankulam		18.10
12.	Elayarasanendal	Sirukulam		13.24
13.	Elayarasanendal	Periyakulam		24.37
14.	Elayarasanendal	Mythinikulam		7.00
15.	Ayyaneri	Kombankulam		5.50
16.	Puliyankulam	Periyakulam		9.23
			TOTAL	194.08 Ha

CROPPING PATTERN

: Uppathur Name of the sub Basin 90.02 На

Fully Irrigated Partially Irrigated : Tuticorin & Virudhunagar **Nodal District** 19.13 На Gap Total Ayacut Area Registered Ayacut Area 468.60 Ha. 359.45 На

468.60 На

	T				1	Area		•	468.60	на	
	_			t Project				Project		Increas-	
S.No.	Crop	FI	PI	RF/G	TOTAL	FI	PI	RF/G	TOTAL	ing	
ı	Perennial crop										
		0	0	0	0	0	0	0	0	0	
	Sub Total	0	0	0	0	0	0	0	0	0	
II	Annual crop										
		0	0	0	0	0	0	0	0	0	
	Sub Total	0	0	0	0	0	0	0	0	0	
III	1 st crop										
1. a	Paddy	90.02	0	0	90.02	0.00	0	0	0.00	-90.02	
b	Paddy - SRI	0	0	0	0.00	90.00	0	0	90.00	90.00	
2	Cumbu	0	9.62	0	9.62	0.00	0	0	0.00	-9.62	
3	Maize	0	0	0	0.00	60.00	0	0	60.00	60.00	
4	Pulses	0	0	0	0.00	52.78	0	0	52.78	52.78	
5	Cholam	0	3.64	0	3.64	3.64	0	0	3.64	0.00	
6	Brinjal	0	2.05	0	2.05	15.00	0	0	15.00	12.95	
7	Chillie	0	3.82	0	3.82	50.00	0	0	50.00	46.18	
8	Bhendi	0	0	0	0.00	4.00	0	0	4.00	4.00	
9	Tomato	0	0	0	0.00	1.00	0	0	1.00	1.00	
10	Prosophis	0	0	192.18	192.18	0.00	0	192.18	192.18	0.00	
11	Fallows / Gap	0	0	167.27	167.27	0	0	0	0.00	-167.27	
	Sub Total	90.02	19.13	359.45	468.60	276.42	0.00	192.18	468.60	0.00	
	Grand Total (I+II+III)	90.02	19.13	359.45	468.60	276.42	0.00	192.18	468.60	0.00	
IV	2 nd Crop										
2	Maize	0	0	0	0.00	50.00	0	0	50.00	50.00	
3	Pulses	0	0	0	0.00	30.00	0	0	30.00	30.00	
4	Sunflower	0	0	0	0.00	10.00	0	0	10.00	10.00	
	Sub Total	0.00	0.00	0.00	0.00	90.00	0.00	0.00	90.00	90.00	
V	3 rd Crop										
	Total	0.00	0.00	0.00	0.00	0.00	0.00	0.00	0.00	0	
	Great Grand Total	90.02	19.13	359.45	468.60	366.42	0.00	192.18	558.60	90.00	
	Cropping Intensity				23.29%				78.19%		

Water Potential without Project

Surface Water	Potential	=	71.00	Mcm
Ground Water	Potential	===	60.34	Mcm
Total Potentia	al	=	131.34	Mcm
Water Deman	id without Project			
Domestic		=	5.29	Mem
Livestock		=	1.25	Mcm
Industrial		- =	9.04	Mcm
Irrigation	WRO	=	2.15	Mcm
	PU & GW	-	4.61	Mcm
Total Water	<u>Demand</u>	22	22.34	Mcm
Water Balanc	ce	=	109.00	Mcm


Crop water requirement without Project

LNo.	Name of Crop	Area in Ha	Crop water requirement in mm	Total Crop water requirement in Mcm	Irrigation water requirement at source EII=43%	Total Irrigation requirement in Mcm
1	1st crop (Sep-Jan)					
1. a	Paddy	90.02	950	0.855	1.99	1.99
b	Paddy - SRI	0.00	665	0.000	0.00	0.00
2	Cumbu	9.62	300	0.029	0.07	0.07
3	Maize	0.00	550	0,000	0.00	0.00
4	Puises	0.00	300	0.000	0.00	0.00
5	Cholam	3.64	300	0.011	0.03	0.03
6	Brinjal	2.05	500	0.010	0.02	0.02
7	Chillie	3.82	500	0.019	0,04	0.04
8	Bhendi	0.00	500	0,000	0.00	0.00
9	Tomato	0.00	462	0.000	0.00	0.00
10	Prosophis	0.00	0	9.000	0.00	0.00
11	Failows	0.00	Ü	0,000	0.00	9,00
	Sub Total	109.15		0.92	2.15	2.15
11	2nd Crop					
1	Maize	0.00	. 550	0,000	0.00	0.00
2	Pulses	0.00	300	0,000	0.00	0.00
3	Sunflower	0.00	595	0.000	0.00	0.00
	Total	0.00		0.00	9.99	0.00
	Great Grand Total	109.15		9.92	2.15	2.15

Crop water requirement with Project

I.No.	Name of Crop	Area in Ha	Crop water requirement in mm	Total Crop water requirement in Mcm	Irrigation water requirement at source Eff=53%	Total Irrigation requirement in Mcm
1	1st crop (Sep-Jan)					
l. a	Paddy	0.00	950	0.000	0.00	. 0.00
5	Paddy - SRI	90.00	665	0.599	1.13	1.13
2	Cumbu	0,00	300	0,000	9,00	0.00
3	Maize	60,00	550	0,330	0.62	0,62
4	Pulses	52,78	300	0.158	0.30	0.30
5	Cholam	3.64	300	0.011	0.02	0.02
6	Brinjat	15.00	500	0,075	0,14	0.14
7	Chillie	50,00	500	0.250	0.47	().47
8	Bhendi	4.00	500	0.020	0.04	0.04
9	Tomato	1.00	462	0.005	0.01	0.0
10	Prosophis	0.00	0	0.000	0.00	0.00
11	Fallows	0.00	0	0.000	0.00	0.00
	Sub Total	276.42		1.45	2.73	2.7.
П	2nd Crop					
1	Maize	50.00	• 550	0.275	0.52	0.53
2	Pulses	30.00	300	0.090	0.17	0.13
3	Sunflower	10.00	595	0.060	0.11	0.11
	Total	90.00		0.42	0.80	0.84
	Great Grand Total	366.42		1.87	3.53	3.53

Water Potent	tial with Project			
Surface Water	Potential	=	71.00	Mcm
Ground Water	Potential	=	60.34	Mcm
Total Potenti	al	=	131.34	Mcm
Water Demai	nd with Project			
Domestic		-	5.29	Mcm
Livestock		=	1.25	Mcm
Industrial		=	9.04	Mcm
Irrigation	WRO	=	3.53	Mcm
	PU & GW	-	4.61	Mcm
Total Water	Dem and	=	23.72	Mcm
Water Balan	ce	-	107.62	Mcm



HYDRAULIC PARTICULARS

a) ANICUT

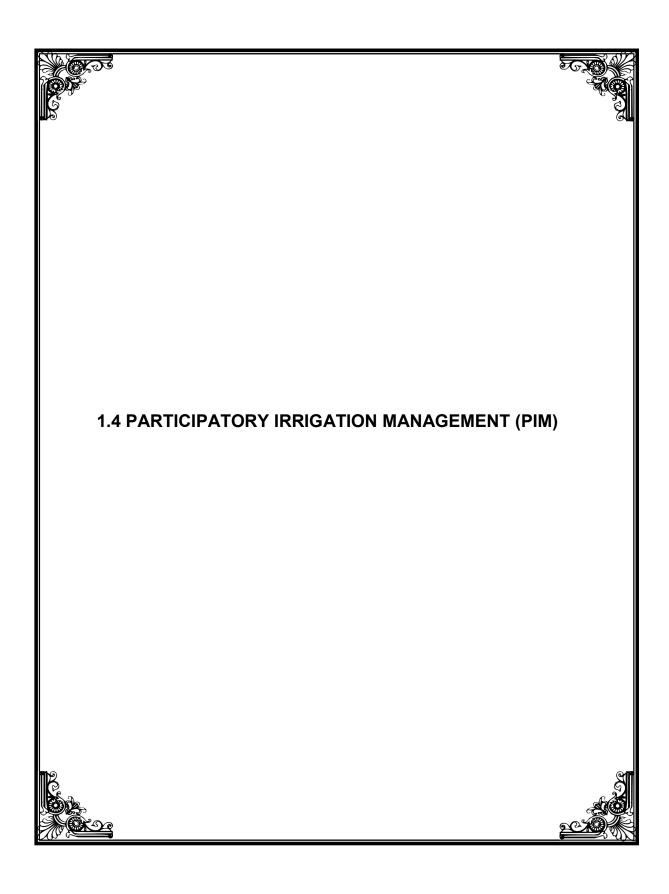
	ta			ıt(M)	nicut			km	od ecs/	ation		(M)	lecs	;	Suppl	y Cha	nnel		
SI.No	Name of Anicut	Village	Ayacut	Length of Anicut(M)	Crest level of Anicut (M)	Front (M)	Free Sq.km	Combined Sq.km	Maximum flood discharge Cumecs/ Cusecs	Head sluice Location	Vent(M)	Sill Level sluice (M)	Discharge cumecs	Length (m)	Bed width (M)	FSD (M)	Bed slope	Sluice	Remarks
1.	Nalli	Sivananai nthapuram	NIL	42.65 m	31.09 m	-	_	-	840984 c/s	Right Side	1.05 x 0.45	100.00	20.92 c/s	200 0 m	2.10 m	0.45 m	1 in 3300	-	T1-
2.	Ayyaneri	Ayyaneri	NIL	-	-	-	-	_	984 c/s	Left Side	-	-	22 c/s	500 m	5.00 m	-	1 in 3300	-	Tank Anycut only

b) TANKS (Separate statement for & Non System Tanks)

Sl. No	District	Taluk	Name of Work	Ayacut in Ha	Capacity in Mcft	Number of Fillings	Free catchment in SqKm	Combined Catchment in Sq.Km	Water spread area(Sq.Km)	FTL in M	MWL in M	No.of Sluices	L	Nos and ength f weir (m)	Discharge in Cusecs	Length of bund (M)	Length of Supply Channel (M)	Upper Tank	Lower Tank
1	Virudhunagar	Ettayapuram, Kovilpatti, Sattur	Nalli	85.05. 0	17.50	2	3.71 Sq.km	16. 59	53. 63	30. 58	31.18	2	1 2 3 4	17.00 25.00 17.00 10.00	2702 C/S	30000 m	2000m	-	-
2		Kovilpa	Chitrampatti	119.0 3.00	18.4.0	2	13.19	18. 18	-	33. 70	34.30	3	1 2	58.00 8.40		2950	-	-	-
3	Thoothukudi	puram,	Appaneri	84.21. 0	13.00	2	-	2.5 6	0.7 6	27. 80	28.40	3	1	8.8		2050	500	-	-
4	, Thoo	Ettaya	Karuppur	126.6 7.0	22.33	2	-	27. 22	0.7 6	30. 25	30.85	2	1	119.60		1900	-	-	-
5.			Meenkshipur am	53.64. 0	16.90	2	-		1.6 0	29. 00	30.60	2	1	26.00		2010	3000	-	-

List of Supply Channel

SI.No.	Name of Supply Channel	Off take point	Length in Km	Village	Block	Taluk	District	Direct Ayacut in Ha
1.	Nalli Big	Nalli	2.000	Sivanaintha	Sattur	Sattur	Virudhunagar	NIL
	Tank	Anaicut		puram				
2.	Puthu	Ayyaneri	0.500	Appaneri	Kovilpatti	Kovilpatti	Thoothukudi	NIL
	Appaneri	Anaicut						
	Tank							
3.	Meenakshi	Kottar	3.000	Meenakshi	Kovilpatti	Ettayapuram	Thoothukudi	NIL
	puram	Anaicut		puram				
	Tank							



1.4 Participatory Irrigation Management (PIM) Under IAM WARM Project

UPPATHURAR Sub basin

The Sub-Basin: This is one of the Thirteen sub-basins of the Vaippar River Basin. Totally 5 irrigation tanks are under the control of Water Resources Organisation (WRO) of Public Works Department (PWD) in this sub-basin. The list of Tanks covered with more details are furnished in the Annexure-1. These 5 tanks are located within the sub-basin's hydraulic boundary spread over 9 villages of Sattur Taluks in Virudhunagar District and Ettayapuram and Kovilpatty Taluks of Thoothukudi District. The total Command area under these 5 tanks works out to 468.60 Ha. (Annexure 1)

Command Area:

i) Under system tanks : Nil

ii) Under Non-system tanks (5 tanks) : 468.60 Ha

Total (5 Tanks) 468.60 Ha

An assessment of number of WUAs

i)	Associations already formed under WRCP	Nil
ii)	Associations proposed to be formed under IAMWARM Project	5 Nos.
	covering 24 tanks	
iii)	The total command area covered	468.60 Ha

4. An account of "Awareness Creation" among the farming community:

Activities undertaken and "Walkthrough Surveys" carried out. :

- i) There are 5 tanks in the sub basin spread over 9 village, as detailed out in Annexure 01. All these villages were visited by the WRO officials and awareness about various activities, contemplated under IAMWARM project has been created.
- ii) Details of villages covered, walkthrough surveys conducted, farmers attended, and list of works suggested by the farmers, list of works analyzed and finalized by WRO officials, are all furnished in the Annexure 02 and Annexure 03.

5. Schedule for completion of delineation and preparation for WUA documents, comprising of :

- i) Form I : Details to be notified by District Collectors (End of July 09)
- ii) Form II: WUA documents to be notified by District Collectors (End of Dec 09)
- iii) Completion of preparatory works for the conduct of Elections for WUAs (End of Feb 2010)
- 6. Schedule for conduct of Elections in the sub basin for forming Management Committees (End of April 2010)

7. Support Organizations (SOs):

- i) initiating and completing the process of publishing EOI to hire Support Organization at Sub-basin level (End of June 2009)
- ii) Short listing and providing Request for proposals (RFPs) to all the short listed agencies and obtaining Technical and Cost Proposals (Middle of Aug 2009)
- iii) Selection and deployment of support organization to the sub basin (End of October 2009)

8. Appointment and the Role of Competent Authorities:

- i) Section 26 of the Tamil Nadu Farmer's Management of Irrigation Systems (TNFMIS) Act provides for the appointment of "Competent Authorities" to assist the respective farmers organizations (WUA, Distributory Committee and Project Committee), in the Implementation and execution of all decisions taken by such farmers organization. Similarly, every farmer's organization shall extend such co-operation or assistance, as may be required by the Competent Authority, for carrying out all the tasks related to implementation of TNFMIS Act.
- ii) Appointment of Competent Authorities for the WUA's proposed to be formed under IAMWARM project is based on the "WRO Section officer wise" distribution as indicated below.

Name of the WRO Sub Divisional Officers working in the UPPATHURAR Sub Basin.

Virudhunagar District.

Assistant Executive Engineer, WRO., PWD.,

Vaippar Basin Sub Division, Virudhunagar.

Thoothukudi District.

Assistant Executive Engineer, WRO., PWD., Upper Vaippar Basin Sub Division, Sankarankoil.

Asst. Executive Engineer. WRO., PWD.,

Vaippar Basin Sub Division, Vilathikulam.

List of Competent Authorities:

a.	Section Officer, WRO	WUAs 1,
	Vaippar Basin Section,	
	Sattur.	
b.	Section Officer, WRO	WUAs
	Vaippar Basin Section	2,3
	Sankarankoil.	
C.	Section Officer, WRO	WUA
	Vaippar Basin Section	4,5
	Vilathikulam.	

9. Involvement of farmers in the preparation "Scheme Modernisation Plans"

- i) Based on the outcome of the "Awareness Creation Programme" and Walkthrough Survey carried out with the involvement of farmers, a list of tasks proposed to be taken up for "Modernisation" under IAMWARM project was discussed with 50 Nos of farmers from 9 villages. The final list of tasks will be prepared and exhibited in the Notice Board of the village Administrative office and Panchayat Office. These details were also discussed with the farmers and the tasks to be taken up under scheme modernisation finalized.
- ii) During the meeting, the farmers present were also informed that soon after finalization of contract for carrying out " Modernization of Irrigation systems" a " Notice Board" with the details about the nature of works, its cost, period of contract and Name of the contractor will all be fixed at the site of the works, as well as in the Panchayat Office of the Villages concerned for information of the farmers. They have also been informed that they are free to supervise the work by the contractor and any lapse in the quality of work may be reported to the field officers of WRO, as well as

the Executive Engineer of WRO, who has been designed as the Nodal Officer of the sub-basin concerned.

- iii) The field officers of WRO are all aware of the problems in handling over the operation and maintenance responsibilities to the farmers concerned, if the tasks as desired by the farmers In the command area are not included in the modernization of the system and also in case, some of the tasks already included and planned are not implemented due to some reasons or other.
- iv) The WRO officers were also informed that they are personally responsible for handling over the irrigation systems after completing the tasks related to modernization of Irrigation systems, under IAM WARM Project.

10. Current Status of Recovery of water charges:

- i) An enquiry conducted with the "village Administrative Officers" (VAOs) of randomly selected villages located with in the sub basin the normal water charges recovery as informed by the VAO, works out to 40-50% about the expected percentage of 80-90%.
- ii) With the proposal to form new WUAs under IAMWARM in "UPPATHURAR" sub basin' the Managing committee will be trained to take up the responsibility of improving the Water charges recovery percentage. These will be followed up, after completing the modernization tasks and handling over of the O & M responsibilities to WUAs.

11. "Capacity Building" of the WUA farmers" :

i) The "Support Organization Group" will prepare "Training Modules" required for building the capacity of the WUA farmers, based on a "Training Needs" Analysis. They will also organize various "Capacity building" programmes at suitable locations within the sub-basin command area, to benefit the farmers of the WUAs in the sub-basin.

- ii) The "Support Organisation" will also arrange for organize the "Study Tours" both within and outside the state to enhance their knowledge and experiences which will help them to improve the crop productivity and three by the farmer's income.
- iii) The support organisation will also conduct necessary "awareness programme" and impact training to educate the farmers of the WUAs in all aspects of the TNFMIS Act, TNFMS Rules and Election procedures for consituting the "Managing Committiees" of the WUAs.
- 12. The "Competent Authorities" appointed for the sub basin will also be trained to effectively to interact with WUA farmers and maintain good report and relationship with the farming community in the sub basin.

DETAILS OF WUAS PROPOSED IN UPPATHURAR SUB BASIN.

SI.No	WUA No.	Name of Tank	Name of Villages	Name of WUA	Ayacut in Ha
1	I	Nalli Tank	Nalli & Kalingapatti	Nalli Big Tank water user Association.	85.05.00
2	II	Chitrampatti Tank	Chitrampatti & Puliyankulam	Chitrampatti Tank water user Association	119.03.00
3	III	Pudhu Appaneri Tank	Pudhu appaneri & Appaneri	Pudhuappaneri Tank water User Association	84.21.00
4	IV	Karuppur Tank	Karuppur	Karuppur Tank Water User Association	126.67.00
5.	V	Meenakshipuram	Meenakshipuram & Venkatachalapuram	Meenakshipuram Tank Water User Association	53.64.00

GOVERNMENT ORDER:

The Water Resources Consolidation Project was implemented in Tamilnadu with World Bank assistance during the period from 1994 to 2004. In the light of the experience gained under the above project, it is proposed to take up a new project on titled as Tamilnadu Irrigated Agriculture and Water Bodies Restoration and Management (IN Tamil NEERVALA NILAVALA THITTAM) with objectives to improve irrigation service delivery and productivity of Irrigated Agriculture with effective Water Resources Management in a river basin / sub basin frame work in Tamil Nadu with World Bank assistance for a period of six years

from 2007 to 2013, vide G.O.Ms No.43 PWD. This project will be implemented in an integrated manner with the participation of line departments and other institutions. The World Bank has approved the Project cost of Rs.2547 crores.

The Project is proposed to be implemented in 63 basins during the over all Project period of 6 years from 2007 – 08 excluding the areas already covered under Water Resources Consolidation Project and the Cauvery Basin. Now it this proposed to take up the IIIrd Phase in the Vaippar Basin. The project is to be started in 13 Sub basins.

The Uppathurar Sub Basin is one among the 13 sub basins, in to Single package for a total sum of Rs.183 lakhs and this estimate has been titeled as "Rehabilitation and Modernisation of Non System tanks in Uppathurar Sub Basin in Sattur, Taluks of Virudhunagar District and Kovilpatti, Ettayapuram and Tuticorin District."

DEFICIENCIES FOUND IN THIS PROPOSAL IN GENERAL:

In most of the command areas of the channels, tanks, Irrigation channels etc., distribution are taken up to a certain limit beyond which the water is left to be conveyed by the farmers themselves to the fields for irrigation. No technical attention is paid on the application of water to the fields. Since maintained by the farmers with out the proper awareness of irrigation. Most of the fields are having zigzag Boundaries and the field bunds are in abnormal size which reduces the cultivable area considerably.

In this Sub Basin their are some uncontrolled structures in the non-system area. Tanks are all to be desilted. Since for a long period these tanks have not been desilted due to the shortage of maintenance fund. The other major problems being experienced in this proposal are as follows.

- (i) This system is a very old system existing for more than 100 Years; it therefore requires wide spread rehabilitation.
- (ii) Lack of adequate control of regulating structures like Anicuts, Head Sluices, Sand vents etc.,
- (iii) Heavy Accumulation of silt.
- (iv) Thick vegetation growth in the supply channels obstructing free flow of water.
- (v) The cross masonry works need repairs.
- (vi) Micro irrigation needs to be propagated in the application of water to the fields.
- (vii) Most of the lands are in fragmented condition, consequently there is a lot of water loss in field to field irrigation.
- (viii) Farmers are not aware of modern techniques of irrigation and hybrid varieties of crops.
- (ix) Lack of efficient farm management.

Water Resources Department (WRD)

Approach: To rehabilitate the irrigation system and service delivery:

- a. Thematic Maps on land use, soils, crops, water bodies, and other agricultural and demographic attributes are prepared by IWS.
- b. The crop water requirements for the crops during without and with Project situation are prepared by IWS. The crops proposed by Agriculture and Horticulture Departments will be tailored in consultation with Agricultural Marketing Department and the Water Users Association.
- c. The adequacy & status of the feeder channels to tanks, distribution system etc, have been assessed by the WRO (both regional and Plan Formulation wing) as follows:
 - Repairs to the damaged Anicuts
 - Providing Head Sluice to some of the supply channels to avoid breaches during Floods and for better water management.
 - Providing Scour vent in the tank weirs.
 - Desilting the supply channels by earthwork excavation using machineries.

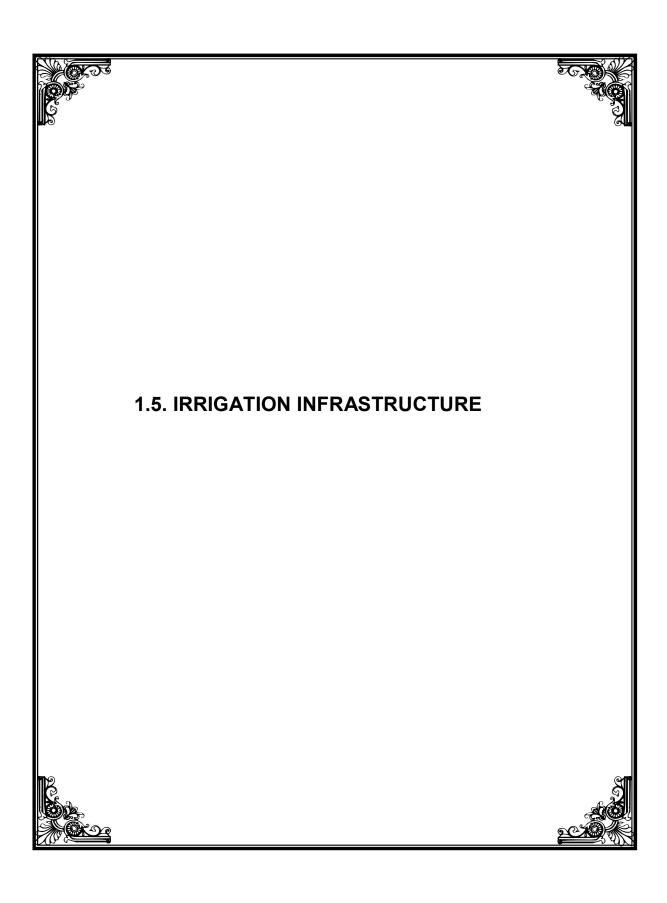
- Providing revetments and retaining walls in selective locations of tanks and supply channels.
- Providing Model sections to maintain the top of the bund, front and rear slope of the tank bund.
- Providing steps in the tank bund for easy approach to the fields by the farmers wherever necessary
- Strengthening the tank bund by desilting the tank using machineries
- Reconstruction of Collapsed weirs
- Repairs to the damaged weirs
- Repairs to the damaged Sluices
- Providing revetments and Retaining walls in selective areas of the tanks
- Providing S.G. Shutter / Plug arrangements to Sluices, Head sluices, Scour vents etc.,
- Removing, Repairing and refixing in position of the existing S.G. shuttering arrangements and providing locking arrangements etc.,

	Walk Thr	ough Survey		Technical Solution							Propo	osals in	plan				"			
SI.No.	Date	Location	Farmers request	WRO	Agri	Horti	AED	TNAU	AGMT	АНБ	Fisheries	WRO	Agri	Horti	AED	TNAU	AGMT	AHD	Fisheries	Remarks
1	2	3	4	5	6	7	8	9	10	11	12	13	14	15	16	17	18	19	20	21
1	10.12.2008	Nalli BigTank, Sattur Taljuk	Supply channel to be improved. Tank to be desilted and bund will be strengthened. Reconstruction of damaged sluice and weir. Seed and fertilizers required for cotton and trip irrigation. Thurshing floor formation and construction of godown.	Supply channel will be desilted and tank will be desilted and strengthened sluice reconstructed proposed.								Supply channel and tank will be desilted by earth machinaries reconstruction of sluice and weir of damaged.								

2		Chittrampatti Tank, Kovilpatti Taluk.	Tank to be desilted and bund tol be strengthened from borrowpet area. Reconstructing damaged sluices. New construction of weir proposed with scour vent. Downstream side and upstream side and upstream side apron are requiered for weir. Causeway required across Odai. SRI and Model farm. Driff Irrigation system requested II	Tank to be desilted with Eearth Moving machinearies and bund will be strengthened with suitable earth. Reconstruction of damaged sluice and weir. Core wall construction for the breached portion.				Tank to be desilted with earth machinery. Bund strengthened with suitable earth. Reconstruction of sluice, weir required sand vent.					
---	--	---------------------------------------	--	--	--	--	--	--	--	--	--	--	--

4	23.12.2008 Karuppur Ta Ettayapuran Taluk	desilted and budn to be strengthened. Existingsuice to be removed and reconstructed with concrete. Weir to be improved with sand vent. Left side bund will be raised. A/C godown constructed for store agri products. F.B to be constructed below sluice. Seed and fertilizers to be supplied. Agri items to be given to farmers. Retaining wall to be constructed in both sides of weir.	Tank to be desilted with earth machinery. Slucie to be repaired. Sand vent porposed in weir. Retaining wall reconstructed in concrete.			Tank to be desilted and bunds strengthened. Sluice to be repaired. Sand vent proposed to Weir				
---	--	---	--	--	--	---	--	--	--	--

5	Ettayapuram	desilted and bund to be strengthened. Existing sluice to be removed and reconstructed. Weir to be improved and reconstructed. Juliflora jungle in the ayacut to be removed by Agriculture Engineering Department. Thrushing floor and godown will be constructed.	h earth machinery and bund to be strengthened. Sluice will be repaired to flow water. Jungle will be removed while desilting.		strengthened with earth machinery. Sluice to be repaired. Weir to be repaired.		
---	-------------	---	---	--	--	--	--



LIST OF ANICUTS

Sl. No	Anicuts	Village	Block	Taluk	District	Tank Ayacut Area in Ha	Capacity
1.	Nalli Anicut	Sivanainanthapuram	Sattur	Sattur	Virudhunagar	85.05.0	-
2.	Ayyaneri Anicut	Appaneri	Kovilpatti	Kovilpatti	Thoothukudi	84.21.0	-

LIST OF TANKS (Separate statement for Non System tanks)

Sl. No	Tank	Village	Block	Taluk	District	Direct Ayacut Area in Ha	Capacity
	Nalli Big Tank						, ·
1.		Nalli	Virudhunagar	Sattur	Virudhunagar	85.05.00	17.50 mft
	Chittrampatti						
2.		Chittrampatti	Kuruvikulam	Kovilpatti	Thoothukudi	119.03.00	18.40 mft
	Puthu Appaneri						
3.	Tank	Appaneri	Kuruvikulam	Kovilpatti	Thoothukudi	84.21.00	13.00 mft
	Karuppur						
4.		Karuppur	Puthur	Ettayapuram	Thoothukudi	126.67.00	22.33 mft
	Meenakshi						
5.	puram Tank	Meenakshipuram	Kovilpatti	Ettayapuram	Thoothukudi	53.64.00	16.90 mft

List of tanks/Anicuts executed under various schemes (Viz, Part II Scheme, NABARD, WRCP I etc.,) since 2000.

SI.No.	Name of Anicut / Tank	Ayacut	Scheme in which executed	Amount	Details of components executed	Remarks
			NIL			

List of Supply Channel

SI.No.	Name of Supply Channel	Off take point	Length in Km	Village	Block	Taluk	District	Direct Ayacut in Ha
1.	Nalli Big Tank	Nalli Agri	2.000	Sivanaintha puram	Sattur	Sattur	Virudhunagar	85.05.00
2.	Puthu Appaneri Tank	Ayyaneri Agriculture	0.500	Appaneri	Kovilpatti	Kovilpatti	Thoothukudi	84.21.00
3.	Meenakshi puram Tank	Kottar odai	3.000	Meenakshi puram	Kovilpatti	Ettayapuram	Thoothukudi	53.64.00

List of tanks/Anicuts executed under various schemes (Viz, Part II Scheme, NABARD, WRCP I etc.,) since 2000.


SI.No.	Name of Anicut / Tank	Ayacut	Scheme in which executed	Amount	Details of components executed	Remarks
			NIL			

ABSTRACT ON THE DETAILS OF IRRIGATION INFRASTRUCTURE AVAILABLE AND WORKS TAKEUP UNDER IAMWARM PROJECT

NAME OF SUB BASIN: UPPATHURAR

SL.			ANICUT			SYSTEM TA	NK	N	ON- SYSTEM	TANK		R SUPPLY	REMARKS
NO	DETAILS	NOS	SUPPLY CHANNEL IN KM	DIRECT AYACUT	NOS	SUPPLY CHANNEL IN KM	AYACUT	NOS	SUPPLY CHANNEL IN KM	AYACUT	LENGTH	DIRECT AYACUT	
1	Available Infrastructure in sub basin	2	5.50 KM	-	-	-	-	5	-	468.60.0 0	-	-	-
2	Infrastructure excluded in iam warm project since works carried out under various schemes from 2000	1	-	-	-	-	-	-	1	-	-	-	-
3	Infrastructure s that does not require any rehabilitation works	-	-	-	-	-	-	-	-	-	-	-	-
4	Works taken up in iamwarm project	2	5.50	-	-	-	-	5	-	468.60. 00	-	-	-

- 1. Certified that the Panchayat Union Tanks are not considered in this project.
- 2. Certified that the tanks executed under various schemes (Viz, WRCP I, NABARD, PART II schemes etc.,) since 2000 were not proposed in this project.



A. REHABILATION OF IRRIGATION INFRA STRUCTURE OF THE SUB BASIN STRUCTURAL STATUS & DEFICIENCES IN THE SYSTEM:

Necessary walk through surveys in these tanks and its anicut were performed with line departments on 10.12.2008, 11.12.2008 and 23.12.2008 Based on the observations made, the following are the present structural condition of the Uppathurar Sub Basin System.

- ❖ This system is a good old system existing for more that 100 years as such requires Rehabilitation.
- ❖ No scheme works were done during the past 10 years result non effective Irrigation systems.
- ❖ The damaged or dilapidated condition of the existing anicuts, diversion head works etc., and supply channels causes to poor standard of the entire conveyor system.
- ❖ This Uppathurar sub basin totally consists of Non system tanks and no reservoir in the sub basin area. Hence the sub basin requires restoration.

In order to improve the conveyance and Operational Efficiency proposed to improve and modernise the Irrigation Infrastructure in Uppathurar Sub Basin.

** Repairs to the damaged anicuts. In the ayaneri Anicut, the flood bank on either side was completely washed away. Hence it is proposed to provide a corewall to a length 50 m on either side and the flood bank is proposed to a length of 400m on either side and pointing is proposed on the weir portion

In the Nalli Anicut pointing and R.R.Masonry wall repairing and replacing of shutter arrangements to head sluice and anicut is proposed

** Providing revetments and Retaining walls in selective locations of tanks and supply channels.

- ** Providing model sections to maintain the top of the bund, front and rear slopes of the tank bund.
- ** Providing steps in the tank bund for easy approach to the fields by the farmers wherever necessary.
- ** Improving the capacity of the tanks, supply channels by desalting and bed bar.
- ** Strengthening the bunds of the tanks and channels wherever necessary for effective storing of water and conveying it to the entire command area and also for conveying agricultural inputs to the field. Power roller has been proposed. Vibrator compactor has been proposed to smaller width area,
- ** Repairs to the damaged weirs.
- ** Repairs to the damaged sluices.
- ** Reconstruction of Weir @ Nalli Tank.
- ** Providing S.G. Shutter / Plug arrangements to Sluices, Head Sluices.
- ** Providing Scour Vents of weir@ Chittrampatty and Karuppur Tanks.
- ** Removing, Repairing and Refixing in position of the existing S.G. Shuttering arrangements and providing locking arrangements etc.,

Outcome of the Project:

- 1. Increase in Conveyance efficiency from 53% to 60%.
- 2. The present Gap area of 359.45 Ha is to be converted as a fully irrigated area to a extent of 182.32 Ha (359.45Ha 177.13 Ha). The rest of 177.13 Ha is prosophis area and no provision has been made to remove the prosophis in this project.

Rehabilitation works for 2 anicuts.

Rehabilitation works for 5 tanks.

Rehabilitation of supply channels 5.50 km.

DETAILS OF WORKS PROPOSED

		o.		В	lund				9	Sluices			_	Nos	s weir	(m)	Scou	r vent			upply nannel		Anicu	ıt
SI No	Name of tank	Ayacut in Ha	Length	to be Standardisation	2	S E	Steps	No of sluices	Reconstruction	Repairs	SG Plug	SG Shutter	well syphon	Nos	Reconstruction	Repairs	so Z	Repairs	Recharger	Rw	earth work	son	Repair	Shutter
1	Nalli big tank	85.05	3000	3000		6	4	. 2	0	2	2			4	1	1	0	0	0		2000	1	1	1
2	Chitrampatti tank	119.03	2950	2950	1	6	4	73	0	3	3			2	0	1	Ī	1	0	0	0	0	0	0
3	Pudu Appaneri Tank	84.21	2050	2050	•	6	4	< 3	•	3	3			1	0	1		•	•	-	500	1	1	1
4	Karuppur Tank	126.67	1900	1900	1	6	4	/2	0	2	2			√1	0	1	2	2	0	0	0	0	0	0
5	Meenakshipuram tank	53.64	2010	2010	•	6	4	2	0	2	2			/1	0	1			0	0	3000	0	0	0

701d 46860 11910 11910 2 30 20 12 0 12 12 9 1 5 3 3 0 0 5500 2 2

Details of proposals in each Infrastructure of the sub basin

CI.	Name of tank/	Bur	ıd	SI	uice	W	eir/	Aı	nicut	Supply (Channel	Amount
SI. No	Anicut/ Reservoir	Length	Amt	No	Amt	No	Amt	No	Amt	Length	Amt	in Lakhs
1	2	3	4	5	6	7	8	9	10	11	12	13
1.	Nalli Big Tank	3000	13.00	2	2.40	1	3.80	1	2.25	2000	3.70	25.15
2.	Chitrampatti	2950	12.80	3	2.76	2	3.05	-	-	-	-	18.61
3.	Pudu Appaneri	2050	9.80	3	2.76	1	0.30	1	18.75	500	0.95	32.56
4.	Karuppur	1900	9.90	2	1.84	1	5.60	-	-	-	-	17.34
5.	Meenakshipuram	2010	9.10	2	1.84	1	0.50	-	-	3000	5.59	17.03

Details of supply channel

S.No	Name of Tanks	Anic	ut	Open of	ftake
		Length	Amt	Length	Amt
1.	Nalli Big Tank	2000	3.70	-	-
2.	Pudu Appaneri Tank	500	0.95	_	-
3.	Meenakshipuram Tank	-	-	3000	5.59
		2500	4.65	3000	5.59

TANK DETAILS WITH FREE BOARD PROVIDED

SL. NO	NAME OF THE	MAXIMUM	FREE B	OARD	LENGTH OF
	TANK	HIGHET OF BUND	PROVIDED PREVIOUSLY	PROVIDED NOW	BUND
1.	Nalli Big Tank	4.65m	0.90m	1.50	3000m
2.	Chitrampatti	3.70	1.00	1.50	2950 m
3.	Pudu Appaneri	4.20	1.00	1.50	2050m
4.	Karuppur	3.25	1.00	1.50	1900m
5.	Meenakshipuram	4.08	1.00	1.50	2010m

Note:-

- 1) For Height of bund un to 3.0m Free board is 1.25m
- 2) For Height of more than 3.0m Free board is 1.50m

DETAILS OF COST TABLE ANALYSIS TO BE CARRIED OUT IN PWD TANKS IN UPPATHURAR SUB BASIN – PACKAGE NO.1

				TAN	NK BU	JND							SLUI	CE					Wei	r	Wei	ir	Scor			urvent posed	Sup	ply Ch	annel			Ani	cut				
SI.No	Bui	nd	Improvements to Breached	and weaker portion		odel etion	St	teps		Reco		Rep	airs	SGI	lug	SG Shut	ter		Re consi		Repa	nirs	Shut	tter			Reta Wal	aining II	Eartl Worl			Rep	air	Shut	tter	Total Amou nt	Over all total amou nt
	Len	Ато	Len	Amount	Nos	Amount	Nos	Amount	Total Amnt	nos	Amount	nos	Amount	sou	Amount	nos	Amount	Total	nos	Amount	sou	Amount	nos	Amount	sou	Amount	Length	Amount	Length	Amount	Total Amnt	sou	Amount	nos	Amount		
1	3000	9.24		-	9	1.07	2	0.17	10.48			2	2.62	2	09.0			3.22	1	16.75									2000	2.37	19.12	1	0.51	1	0.75	1.26	34.08
2	2950	11.10	1	1.08	9	1.00	8	0.25	13.43		1	3	0.77	3	0.90		ı	1.67	-	1	1	06.0	1	1.50	1	2.13				ı	4.53	ı	ı	-	1		19.63
3	2050	6.62		-	4	89.0	3	0.25	7.55	-		3	0.78	3	0.90	-		1.68	-	_	1					1			500	0.59	0.59	1	17.75	2	1.75	19.50	29.32
4	1900	6.23	1	0.92	4	99.0	2	0.16	7.97		,	2	0.53	2	09.0			1.13					2	3.00	7	2.37		1			5.37	,			-	1	14.47
5	2010	6.60		-	4	9.65	2	0.16	7.41	-	ı	2	0.54	2	0.60			1.14		-	1	0.88	-			ı		1	3000	3.42	4.30		ı	-	-	1	12.85
Total	11910	39.79	2	2.00	24	4.06	12	66.0	46.84	1		12	5.24	12	3.6			8.84	1	16.75	2	1.78	3	4.50	က	4.50			5500	6.38	33.91	2	18.26	3	2.50	20.76	110.35

COST TABLE (GENERAL)

S	l No)	Component	Qty		Amount in Lakhs	
I			Tank Bund Improvement				
		а	Earthwork for bund	11,910	М	39.79	
		b	Improvements to Breached and Weaker Portion (10+50)	60	RM	2.00	
		С	Model Section	24	NO	4.06	
		d	Steps	12	NO	0.99	
Ш			Improvement to Sluices				
	1		Reconstruction				
		а	Tower Head	-	-	-	
		b	Wing Wall	-	-	-	
	2		Repair				
		а	Tower Head	2	NO	2.62	
		b	Wing Wall	10	NO	2.62	
Ш			Improvements to Weir				
	1		Reconstruction	1	NO	16.75	
	2		Repair	2	NO	1.78	
	3		Scour Vent	3	NO	4.50	
IV			Shutter Arrangement				
	1		Sluice				
		а	SG Plug and Gage Plate	12	NO	3.60	
		b	SG Shutter				
	2		Weir				
		а	SG Shutter in scour vents	3	NO	4.50	
	3		Anicut				
			Anicut shutter	1	NO	1.00	
			Head sluice shutter	2	NO	1.50	
٧			Supply Channel Improvement				
	1	а	Earthwork for bund	5500	М	6.38	
	2	b	Retaining Wall				
VI			River Training				
	1		Anicut				
		а	Repair	2	NO	18.26	
VII			Measuring devices in channel offtaking from sluices	12	NOS	2.03	
			Total cost of Civil Works			112.38	
VIII			Environmental Cell Activities			2.50	
IX			Ground Water			NIL	
			Total Amount			114.58	

PACKAGE DETAILS

PACKAGE – 1

SL.	NAME OF TANK / ANICUT	AMOUNT
NO		IN LAKHS
1.	Rehabilitation and mutualisation of Non-system	
	tanks and Anicuts of Uppathurar Sub Basin in Sattur	
	Taluk of Virudhunagar District any Ettayapuram and	
	Kovilpatti Taluk of Tuticorin District.	
	Total	112.38

C. (PHYSICAL AND FINANCIAL PROGRAM)

SI.	Description	IY	ear	ΠY	ear	Total		
No		Quantity	Amount in Lakhs	Quantity	Amount in Lakhs	Quantity	Amoun t in Lakhs	
1.	Tank Component	-	112.38	-	-	-	112.38	
	Total		112.38				112.38	

PACKAGE I
Construction Methodology

SI	Description of Item		Working Months Rainy se				iny seas	son				Total		
No	Description of item	1	2	3	4	5	6	7	8	9	10	11	12	
	Earth work excavation													
1	Channel & river training	4500	4500`	4500	4500	4500	4500	-	-	-	1553	-	-	28553 m3
2	Foundation	800	800	800	614									3014 m3
3	Bund	15000	15000	15000	15000	15000	15000	-	-	-	9000	9000	6011	114011 m3
	Concrete													
5	M 7.5 grade	40	40	40	33									153 m3
6	M 10 grade	-	300	300	300	168								1368 m3
7	M 15 grade	-	-	-	-	30	10							40 m3
8	M 20 grade	-	-	-	-	10	6							16 m3
9	Random rubble masonry	-	-	50	50	50	40							190 m3
10	Plastering	-	-	-	-	20	19							39 m2
11	Pointing	-	-	-	150	150	133							433 m2

Required Materials

SL. No	Description	Qty.	Unit	Cement in M.T	Sand in M3	40mm Metal in M3	20mm Metal in M3	Rubble stone in M3	Grav el in M3	Ste el in Qtl.
1.	Random Rubble Masonry MCM 1:4	190	m3	23.25	64.60	-	-	209	-	-
2.	Sand for filling	96	m3	-	96	-	-	-	-	-
3.	CC 1 : 4 : 8 using 40mm metal (M7.5)	153	m3	24.78	68.85	137.70	-	-	-	-
4.	CC 1 : 3 : 6 using Graded Metal of 40mm and 20mm size (M10)	1368	m3	295.48	615.60	738.72	492.48	-	-	-
5.	Cement concrete 1: 2 : 4 using 20mm jelly (M15)	40	m3	12.96	18.00	-	36.00	-	-	-
6.	RCC 1 : 1½ : 3 using 20mm metal (M20)	16	m3	6.91	7.20	-	14.40	-	-	-
7.	Steel fabrication	29	Qtl	-	-	-	-	-	-	29
8.	Plastering in cm 1 : 3 , 20 mm thick	39	m2	0.41	0.38	-	-	-	-	-
9.	Pointing in cm 1 : 3 for masonry	433	m2	0.56	1.16	-	-	-	-	-
10.	Gravel	362	m3	-	-	-	-	-	362.00	-
11.	Rough stone dry packing	791	m3	-	-	-	-	870.10	-	-
	Total			364.35 (or) 395 м.т	871.79 (or) 872 m3	876.42 (or) 877 m3	542.86 (or) 543 m3	1079.1 (or) 1080 m ³	362 m3	29 Qtl

PACKAGE 1 **Calculation of Machineries Requirement**

12 Tippers / Lorries

6 Hours / Day

(12 No x 2 loads/Hour x 6Hr x 5 m3 / trip)	$720 \text{ m}^{3} / \text{Day}$
--	----------------------------------

15840 m³/ Month For 1 month (22 Working days) 22 x 720 m3

Total quality of earth work $1,45,578 \text{ m}^3$

Working period for earth work 9 months + 3 months rainy season

Machineries required for earth work:

1.	Hydraulic excavator	-	3 Nos
2.	Tippers / Lorries	-	15 Nos
3.	Power roller	-	3 Nos
4.	Vibrated compactor	-	3 Nos
5.	Water Lorries	-	3 Nos

 $2 \text{ m}^3 / \text{hour}$ $12 \text{ m}^3 / \text{day}$ Mixed machine For 6 hours / day

 1577 m^3 Total quality of concrete

Mixed machine required

3 Nos day 10 Days / Month – 5 Months

Material conveyance Tippers / Lorries

1/10001101 001	, ej miet	Tippers / Edities			
Cement	10 mt / Trip	1 trip / day	10mt / day		
sand	5.66 m ³ / Trip	2 trips / day	$11.32 \text{ m}^3 / \text{day}$		
Metal / Stone	5.60 m ³ / Trip	3 Trips / day	$16.80 \text{ m}^3 / \text{day}$		
Total Quality of cem Lorry required for co		365 mt 365 / 10 mt	37 Lorries		
Total quality of sand Lorry required for co		$872 \text{ m}^3 \\ 872 / 11.32 \text{ m}^3$	77 Lorries		
Total quality of meta Lorry required for co		$1420 \text{ m}^3 \\ 1420 \text{ / } 16.80 \text{ m}^3$	85 Lorries		
Total quality of stone Lorry required for co		$1080 \text{ m}^3 1080 / 16.80 \text{ m}^3$	64 Lorries		

Total Lorries - 263 Lorries -----


Tipper / Lorries for conveyance of materials

3 Nos for 23 days for 4 months

PACKAGE NO 1

REQUIREMENT OF EQUIPMENTS AND MATERIALS

		EQUIP	MENTS F	REQUIF	RED IN	NUMBER	S			MATERI	AL REQI	JIRED		
PACKAGE NUMBER	HYDRAULIC EXCAVATOR	POWER ROLLER	VIBRATED COMPACTOR	TIPPER / LORRY	WATER LORRY	CONCRETE MIXER MACHINE	CONCRETE VIBRATOR	CEMENT IN M.T.	SAND IN m³	STEEL IN Qtl.	METAL 40MM IN m ³	METAL 20MM IN m³	RR IN m³	FUEL
	3	3	3	15	3	3	3	365	872	29	138	1282	1080	-



INDEX

SI. No	Details	Sheet no
1	Environmental Component in Uppathurar sub basin	
2	Tanks affected by Aquatic weeds (Annexure-I)	
3	List of industries (Annexure-II)	
4	Estimate report	
5	Detailed estimate	
6	Abstract estimate	
7	Baseline data collection proforma	
8	Uppathurar sub basin map	

IAMWARM Project

(Environmental Component in Uppathurar Sub basin)

Name of the River Basin	Vaippar River Basin
Name of Sub basin	Uppathurar Sub basin
Name of WUA	To be formed
Name of Division	 The Executive Engineer, PWD-WRO., Vaippar Basin division, Rajapalayam. The Executive Engineer, PWD-WRO., Vaippar Basin division, Virudhunagar.
Name of Sub division	 1.The Assistant Executive Engineer, PWD-WRO, Vaippar Basin Sub division, Sankarankovil. 2. The Assistant Executive Engineer, PWD-WRO., Vaippar Basin Sub division, Virudhunagar. 3. The Assistant Executive Engineer, PWD-WRO., Vaippar Basin Sub division, Vilathikulam.
District	1.Virudhunagar District 2.Thoothukudi District
Taluk	Virudhunagar District 1. Sattur Taluk Thoothukudi District 2. Kovilpatti Taluk 3. Ettayapuram Taluk
Block	Virudhunagar District 1. Sattur Block Thoothukudi District 2. Kovilpatti Block 3. Pudur Block
Name of tank severely affected by Aquatic weeds	Enclosed Annexure - I
II) Domestic Sewage	Part of Kovilpatti municipality sewage is let in to the Moopanpatti tank (near Railway station)
III) Municipal solid Waste	Kovilpatti municipality -The daily collection of is 26 MT of solid waste is dumped in the open yard.
IV) Industries	Enclosed Annexure - II

V) Water quality status	i)Surface water
	The surface water samples were collected and tested periodically by the Environmental Cell Division, Madurai. The surface water quality is generally good in this sub basin, low in TDS (< 0.5gms/cm), chloride is medium to hard (temporary) and alkaline in nature. All the steams and tanks are complied with drinking and irrigation quality standards.
	The ground water samples were collected at Ilayarasanenthal, Uppathur, Pulvoipatti, Kovilpatti, Therkumuthulapurm, and tested periodically by the Geo chemical laboratory, Madurai. The water analysis data indicate that the shallow ground water quality in the Uppathurar sub basin is moderate and generally suitable and safe for drinking and irrigation purposes as the parameters like electrical conductivity, chloride, sulphate, hardness and fluorides values are all found to be with in the permissible limits. The excess nitrate content is present in 1 or 2 places. As excessive nitrate values are not persistently present in the ground water, the nitrate pollution has not taken place in this sub basin.

ANNEXURE – I Tanks affected by Aquatic weeds

SI. No	Name of tank	Name of village	Ayacut in Ha	Type of weed
1	Pudu Appaneri tank	Pudu Appaneri	84.21	Prosopis Julie flora
2	Chithirampatti tank	Chithirampatti	119.03	Prosopis Julie flora
3	Nalli big tank	Nalli	85.05	Prosopis Julie flora
4	Meenakshipuram tank	Meenakshipuram	53.64	Ipomoea cornea
5	Karuppur tank	Karuppur	126.67	Ipomoea cornea
		Total	468.60	

List of Industries

SI. No	Name and Address of the industries	Туре	Category
1	Sattur Taluk Valli Textile Mills (Power Plant), N. Venkateshwarapuram, Sattur	Power Plant	Red/ Medium
2	S.R. Glue & Geltine, 84-B, Pulvaipatti, Sattur.	Glue Factory	Red/ Small
3	Jai Narayana Fire Works, Kanajampatti, Sattur.	Fire Works.	Red/ Small
4	Kailash Sparkers,	Fire Works.	Red/
5	Kanjampatti, Sattur. V.K. Spinning Mills Pvt. Ltd.,	Spinning	Small Red/
	Ovanaickenpatti, Sattur.		Small
6	Loyal Textiles Mills Ltd., Garment Division, Nalli Village, Sattur.	Dry Garments	Green/ Medium
7	Sri Vijayalakshmi Spinners,	Spinning	Orange/
'	3/12, Nalli Village, Sattur.	Spinning	Small
	Kovilpatti taluk	Spinning	Red /
8	Loyal textile mills ltd(CPP),Kovilpatti.		Large
9	Krishna Calcium Industries,	Chemical	Red/
	Ayyaneri Village, Kovilpatti.		Medium
10	IVCRL infra structures and projects	HT mix	Red/
	Itd(HTMIX), Inammaniyaachi		Small
11	Dwaraka Match Industries,	Matches.	Red/
	R.S.No. 147/1, Kovilpatti.		Small
12	Parakavi Kal Quarry,	Quarry.	Red/
	Nakkalamuthanpatti, Kovilpatti.		Small
13	Ramiah Spinners,	Stone	Red/
	New Appaneri, Kovilpatti.	quarry	Small
14	Jothio Industry,	Quarry.	Red/
4 F	240/1, Old Appaneri Village,Kovilpatti.	Metabas	Small
15	Baskaran match works, Inammaniyaachi.	Matches	Red/ Small
46		Motobas	
16	Anna rathna match industries, Kovilpatti.	Matches	Red/ Small
17	Antony match industries,	Matches	Red/
17	Kovilpatti.	iviatories	Small
18	Aruna match works,	Matches	Red/
'	Kovilpatti.	matories	Small
19	East india match industries,	Matches	Red/
	Kovilpatti.		Small
20	Easwari match works,	Matches	Red/
	Kovilpatti.		Small
21	Indra match works,	Matches	Red/
	Kovilpatti.		Small
_			

22	Jai kissan fire works industries, Kovilpatti.	Fire works	Red/ Small
-00	-	Matalaaa	
23	Jeyam match works,	Matches	Red/
	Kovilpatti.		Small
24	Jeyaprakash match works,	Matches	Red/
	Kovilpatti.		Small
25	•	Matches	Red/
25	Jegath match industries,	watches	
	Kovilpatti.		Small
26	Kamatchi match works,	Matches	Red/
	Kovilpatti.		Small
27	Mahalakshmi match factory,	Matches	Red/
		Wateries	
	Kovilpatti.		Small
28	Mahesh match industries,	Matches	Red/
	Kovilpatti.		Small
29	Maheswari match factory,	Matches	Red/
	Kovilpatti.	MULTICS	Small
	<u> </u>		
30	Original fire works industries,	Fire works	Red/
	Kovilpatti.		Small
31	Original wax matches industries,	Matches	Red/
•	Kovilpatti.	matorioo	Small
	•		
32	Prabhat match factory,	Matches	Red/
	Kovilpatti.		Small
33	Rajan match works,	Matches	Red/
	Kovilpatti.	indicorrect in the second of t	Small
24	-	Matabaa	
34	Sri Renganatha match (unit-	Matches	Red/
	I)industries,		Small
	Kovilpatti.		
35	The Kailash matches industries,	Matches	Red/
	Kovilpatti.		Small
36	The Kissan matches industries,	Matches	Red/
30	,	Wateries	
	Kovilpatti.		Small
37	The viswanath matches industries,	Matches	Red/
	Kovilpatti.		Small
38	Venus match factory,	Matches	Red/
	Kovilpatti.		Small
	•	Observiced	
39	Bhuvaneswari industries,	Chemical	Red/
	Meenakshipuram.		Small
40	Golden chemicals,	Chemical	Red/
	Tittankulam.		Small
41	Lakshmi lubricants(Used oil division),	Lubricants	Red/
41	, , , , , , , , , , , , , , , , , , , ,	LUDITUALITS	
	Tittankulam.		Small
42	Lakshmi lubricants(Waste oil division),	Lubricants	Red/
	Tittankulam.		Small
43	Padma clinic,	Hospital	Red/
73		i iospitai	
	Inammaniyaachi.		Small
44	Aarthi hospital,	Hospital	Red/
	Kovilpatti.		Small
	<u> </u>		

45	K.G clinic, Kovilpatti.	Hospital	Red/ Small
40	-	lloonite!	Red/
46	Kamala hospital,	Hospital	
	Inammaniyaachi.		Small
47	Aarthi hospital,	Hospital	Red/
	Kovilpatti.		Small
48	Padma prabha hospital,	Hospital	Red/
70	Kovilpatti.	Hospital	Small
49	Sivasakthi clinic,	Hospital	Red/
	Kovilpatti.		Small
50	Sri Murali hospital,	Hospital	Red/
	Kovilpatti.	1100 1100	Small
F4	-	lleenite!	
51	Srinivasa clinic,	Hospital	Red/
	Kovilpatti.		Small
52	Gowry clinic,	Hospital	Red/
	Kovilpatti.	·	Small
53	Loyal textile mills ltd,	Textile	Orange/
33			_
	Kovilpatti.	Spinning	Large
		mill	
54	The Lakshmi mills company ltd,	Textile	Orange/
	Kovilpatti.	Spinning	Large
	-	mill	
55	Ramiah Spinners,	Spinning	Orange/
	New Appaneri, Kovilpatti.	•	Large
		0	
56	Kasthuri Rengaramanujam Cotton	Spinning	Orange/
	Mills (P) Ltd, Chitrampatti, Kovilpatti.		Medium
57	Mahavishnu Spinning Mill,	Spinning	Orange/
	Ayyaneri Village, Kovilpatti.		Medium
58	Revathi Spinning Mill,	Spinning	Orange/
30	. • •	Spiriting	Medium
	Chitrampatti, Kovilpatti.		
59	Sri Vannivinayaka Textiles,	Spinning	Orange/
	R.S.No. 21, 14, Ayyaneri Village,		Medium
	Kovilpatti		
60	Lakshmi Thiruvengadam Textiles,	Spinning	Orange/
	Puliyangulam Road, Ayyaneri Post,	- 1	Small
	Kovilpatti.		Jiliali
61	N.A.Rahmathulla automobile works,	Engineering	Orangol
01	·	Engineering	Orange/
	Illupaiyurani.		Small
62	Sri srinivasa auto service station,	Engineering	Orange/
	Alampatti.		Small
63	Allied motor vehicle maintenance and	Engineering	Orange/
	service, kovilpatti.	Lugineering	Small
	-	·	
64	Ponnar cotton mill industries,	Ginning	Orange/
	Illupaiyurani.		Small
65	Thamrai kalyana mahal,	Marriage	Orange/
	Inammaniachi.	hall	Small
66			
66	Aarthi mahal,	Marriage	Orange/
	Kovilpatti.	hall	Small
_			

67	Angalaparameswari kalyana mandapam, Kovilpatti.	Marriage hall	Orange/ Small
68	Chithambaranadar Kamatchiammal kalyana mandapam, Kovilpatti.	Marriage hall	Orange/ Small
69	ESSV Mariappan achari Mariammal kalyana mandapam, Kovilpatti.	Marriage hall	Orange/ Small
70	Jeyakrishna kalyana mandapam,	Marriage	Orange/
	Kovilpatti.	hall	Small
71	Jeyashri mahal,	Marriage	Orange/
	Kovilpatti.	hall	Small
72	Kammavar trust marriage hall,	Marriage	Orange/
	Kovilpatti.	hall	Small
73	Nandini mahal,	Marriage	Orange/
	Kovilpatti.	hall	Small
74	Rajarathinam meerammal thirumana mandapam,Kovilpatti.	Marriage hall	Orange/ Small
75	Saratha thirumana mandapam,	Marriage	Orange/
	Kovilpatti.	hall	Small
76	Sarswathii mahal,	Marriage	Orange/
	Kovilpatti.	hall	Small
77	Sri Kalyaniammal thirumana mandapam,	Marriage	Orange/
	Kovilpatti.	hall	Small
78	Sri Kamarajar marriage hall,	Marriage	Orange/
	Kovilpatti.	hall	Small
79	Sri Lakshmi mahal kalyana mandapam, Kovilpatti.	Marriage hall	Orange/ Small
80	Vaira mahal kalyana mandapam,	Marriage	Orange/
	Kovilpatti.	hall	Small
81	Saratha thirumana mandapam,	Marriage	Orange/
	Kovilpatti.	hall	Small
82	Saratha thirumana mandapam,	Marriage	Orange/
	Kovilpatti.	hall	Small
83	Alkenes kraft, Kovilpatti.	Kraft	Orange/ Small
84	Kovilpatti co-op marketing society ltd, Kovilpatti.	Ginning	Orange/ Small
85	Lotus poly packs, Kovilpatti.	Plastic	Orange/ Small
86	Lotus RP industies, Kovilpatti.	Plastic	Orange/ Small
87	MSPR plastics, Kovilpatti.	Plastic	Orange/ Small
88	Prasad plastics, Kovilpatti.	Plastic	Orange/ Small

89	Rathna polymer industries, Kovilpatti	Plastic	Orange/ Small
90	Sri Easwari polymers, Kovilpatti.	Plastic	Orange/ Small
91	Sri Murugan plastic works, Kovilpatti.	Plastic	Orange/ Small
92	Vimal plastic industries, Kovilpatti.	Plastic	Orange/ Small
93	S.Muthukumaran plastics, Kovilpatti.	Plastic	Orange/ Small
94	Sri Murugan plastic industries, Kovilpatti.	Plastic	Orange/ Small
95	Sri Rajeswari weaves, Kovilpatti.	Weaving	Orange/ Small
96	The original printing press, Kovilpatti.	Printing	Orange/ Small
97	The original printing press, Kovilpatti.	Printing	Orange/ Small
98	The State transport corporation Itd(Mdu div-II), Kovilpatti.	Engineering	Orange/ Small
99	Velayutham chettiyar firm, Kovilpatti.	Paper	Orange/ Small
100	Matha paper boards, Kovilpatti.	Paper	Orange/ Small
101	Thamarai chemical company, Kovilpatti.	Chemical	Orange/ Small
102	Cherman crusher, Kovilpatti.	Stone crusher	Orange/ Small
103	S.Essakkimani @Prema plastics, Tittankulam.	Plastic	Orange/ Small
104	Srikrishna polymers, Tittankulam.	Plastic	Orange/ Small
105	Tirunelveli district co-op milk producers union ltd,Tittankulam.	Milk	Orange/ Small
106	Ettaiyapuram taluk Thamarai chemical,Karuppur	Lime kiln	Orange/ Small

Name of work :- Environmental Monitoring on Water and Soil Quality and Creating Awareness & Updating of "Environmental and Social Assessment Report" for Uppathurar Sub -Basin

Estimate Rs 2.50 Lakhs

ENVIRONMANTAL MANAGEMENT FRAME WORK

INRODUCTION

Under TNWRCP, with World Bank assistance, special emphasis was given for the first time in WRO, to assess the Environmental status and degradation caused for all River basins in Tamilnadu. An Environmental assessment study has been conducted by Environment Protection Training and Research Institute, Hyderabad and identifies the Environmental issues, social issues and remedial measures for Vaippar river basin as follows.

Environmental issues -Poor solid waste management

-Dye industry effluent

Social issues -Dry land agriculture

-Reduction in livestock

-Women empowerment-SHGs

-Prevalence of child labour

Remedial measures -Livestock services delivered and managed.

-Solid Waste management

The Environmental Cell of WRO assessed Environmental impact on the quality of Surface water, Ground water and Soil by collecting water & soil samples and testing them. Micro level Environmental Status Report for Vaippar River basin was prepared with the assistance of World Bank.

Also awareness programs and Workshops were conducted to create awareness on the Environmental issues and remedies among the Public, Farmers, Government Officials and NGO's. Seminars were conducted to find out new techniques and methods developed recently to solve Environmental problems.

Now under IAMWARM project, focus is at each sub basin level to identify and prioritize the requirements for improvements to storage structures, rehabilitation, new schemes for water harvest and diversification of crops. Any new schemes or rehabilitation of existing one, consideration of the Environmental issues pertaining to that area and remedial action to overcome the problems is must.

DESCRIPTION OF SUB BASIN

Uppathurar sub basin lies on the south of Vaippar sub basin and east of Vallampatti Odai sub basin. Uppathurar originates at about 100 m above MSL near llaiyarasanendal area of Kovilpatti taluk of Thoothukudi district. Another small stream which originates at about 120 m above MSL near Devarkulam village area also joins Uppathurar near Sundaralingapuram village in Kovilpatti taluk of Thoothukudi District. The river crosses the National Highway NH – 7 near Nallichatram village in between Kovilpatti and Sattur and joins with Vaippar river near Kilnattukurichi village of Ettayapuram taluk. The total length of this tributary is about 17 km.

The total drainage area of this sub basin is 407 sq.km and there is no hilly catchment. Kovilpatti town lies in this sub basin. Kovilpatti is the rainfall stationthat has got influential effect to this sub basin than Sattur and Vilathikulam.

There are two anucuts across uppathurar river viz, Puthu appaneri anicut and Nalli anicut. There are five PWD tanks having a total ayacut of 468.60 ha.

ENVIRONMENTAL PROBLEMS:

The following environmental issues were identified in the Uppathurar sub basin.

WATER WEEDS

Ipomoea cornea and **Prosopis Julie flora** has invaded the water bodies ie.tanks, channels and rivers. These plants need to be eliminated totally for conserving precious water resources. The details of tanks affected by water weeds are given in the annexure-I. The aquatic weed growth affect the carrying capacity of channel and storage capacity of tanks, damage the lining of the channel, decrease the water quality and increases the evapo transpiration.

INDUSTRIAL POLLUTION

The total number of industries located in the Uppathurar sub basin is more than 110,which includes the industries like Matches, Fireworks, Spinning, Chemical, Paper, Hospital, Stone mining, Quarry, Engineering, Lime kiln, Stone crusher, etc,. There is no highly polluting Red category Industries. The details of industries in the uppathurar sub basin are listed out in the annexure – II

All the industries have their own treatment plant and the treated effluent is used to irrigate their own farm land. Trade Effluent from these industries is being monitored periodically by TNPCB. Any improvement to minimize the effect of pollution will be dealt by the TNPCB.

SOLID WASTE DIPOSAL

The problem of Garbage collection and its disposal has assumed importance, in the context of rapid growth of population, Urbanization, industrial growth and development. There is no organized scientific method of disposal in all the Panchayats of this sub basin.

In Kovilpatti municipality, about 26 MT of solid waste is collected and dumped in the nearby compost yard for treatment.

Under the Rural welfare funds a new scheme for Solid waster Management plan is under implementation. Under that scheme, collection tank for disposable and un-disposable garbage have been constructed. But in most of the Panchayats, recycling the waste and converting the solid waste into manure and production of energy is yet to come up.

SEWAGE DISPOSAL LET INTO WATER BODIES

During the field survey, it is found that in many locations, public sanitary complex have been constructed near streams. This leads to every possibility to contaminate the water sources. It is observed that the sewage from Kovilpatti municipality is directly let into the Moopanpatti tank located near railway station.

So creating awareness among the Presidents of the local bodies is must and to motivate them to adopt solid waste management and sewage management. Wherever required. Workshop including filed visits, exclusively for them is to be conducted under the IAM WARM project.

ACTIVITIES PROPOSED

To monitor the quality of water and soil and create database regarding the Environmental Status for this sub basin, this proposal has now been included with the following activities at sub basin level. The provisions and necessity are explained below.

I. MONITORING WATER AND SOIL QUALITY, PROJECT WORKS MONITORING

It is proposed to collect and test the water sample at 3 new locations as detailed below, for a period of three years so as to ascertain the Environmental impact on the quality of surface water of this sub basin. Water samples at the following locations will be collected and tested once in 4 months.

- 1. Chithirampatti D/S of Kovilpatti-Vembakottai road.
- 2. Nalli chatram D/S of bridge in Kovilpatti Sattur road.
- 3. Uppathur D/S of Uppathur vilage.

In addition to the above identified locations, water samples will also be collected once in a year from tanks and nearby wells in two selected locations, where sewage is directly let into water bodies. These samples will be tested to asses the impact on the quality of surface and ground water.

Soil samples are also to be collected from one selected location to asses the impact on the quality of soil due various Environmental problems like use of chemical fertilizer and using the polluted water. Even from the same locations more number of samples at regular one-year interval has been collected and tested to determine precisely the impact on the degradation of the quality of the soil. Therefore testing of soil samples is essential.

Under this item following provisions have been made.

- 1. Testing charges for the water and soil samples.
- 2. Provision for Conveyance, Purchase of Cans, bottles, chemicals, Documentation of water quality data, Driver salary and Computer operator

II.ENVIRONMENTAL AND SOCIAL KNOWLEDGE

Micro level Environmental Status Reports for Vaippar river basin have been prepared. In these reports Environmental problems and remedial measures have been documented at the basin level. Moreover Environmental and social assessment on river basins of Tamilnadu have been done by Environmental protection Training & Research Institute, Hydrabad. Based on these report and the data now proposed to be collected, Environmental and social

assessment for each sub basins are to be updated and documented in order to program further activities.

Under this item following provisions have been made.

- 1. Salary for supporting staff i.e. Technical assistant, Mazdoors,
- 2. Expert analysis and development reporting.

III.ENVIRONMENTAL AND SOCIAL AWARENESS CREATION

Awareness programs are necessary to create awareness among the public about environmental problems and the action to be taken by them to remove or reduce the impacts due to the environmental problems.

Hence, to create and motivate the people, awareness programs are to conducted in the villages where sewage is directly let in to the water bodies. It is also proposed to conduct awareness meeting in schools /institutions to cover the following subjects in addition to placing stickers, tin sheets, and pamphlets containing message related to the following.

- Sanitation.
- Solid waste treatment.
- Sewage treatment and converting the same in to gas.
- Natural farming.
- Conversion of aquatic weeds in to manure etc.

As per the instructions of the environmental specialist Mr. Anupham Joshi, the following alterations are made in the proposal,

In addition to the above, pesticides test for water quality is added and test will be carried out for one location for once in a year.

Moreover, it is proposed to conduct field visits for environmental monitoring of project activities with respect to environmental safe guards.

It is proposed to study the impact due to project investments and hence, provisions for data collection and development reports have now been added.

Provision for preparing environmental atlas is now inserted in the context of marking all environmental and social issues with consultations of stake holders, line departments and NGOS.

MODE OF EXECUTION

All the works proposed are to be carried out by outsourcing through an educational institution / NGO's.

TOTAL COST

The total proposal cost works out to Rs. 2.50 Lakhs (Rupees Two Lakhs and Fifty thousand only)

Name of Work : - Environmental Monitoring on Water and Soil Quality and Creating Awareness & Updating of "Environmental and Social Assessment Report" for UPPATHURAR SUBBASIN

Detailed Estimate

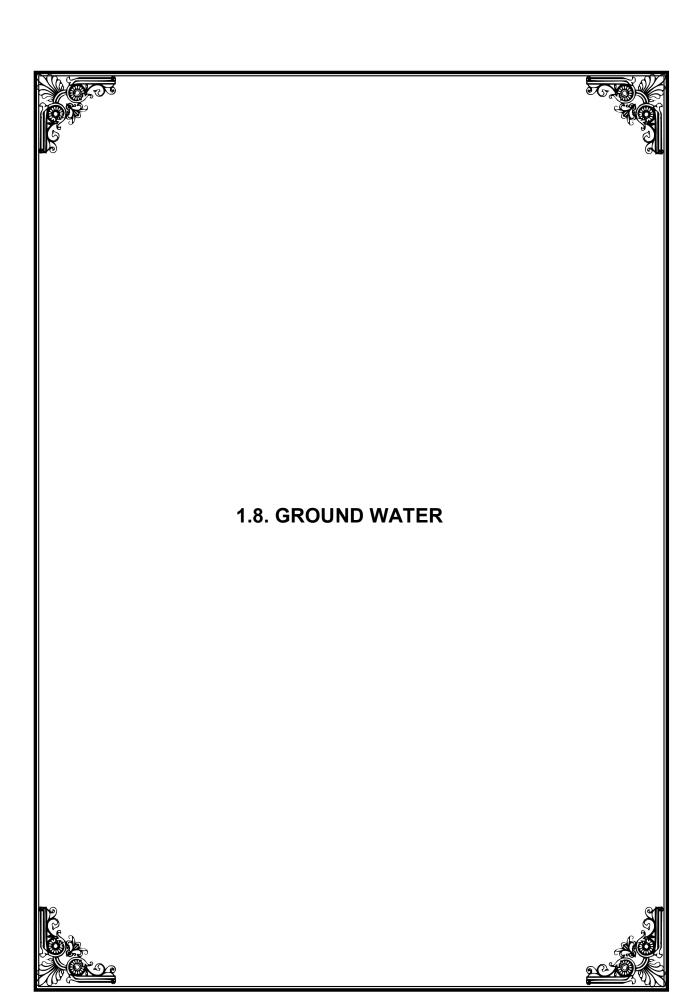
SI	Description of work	No	Measurements		Contents					
no			L	В	D	-				
I	Monitoring Water and Soil Quality, Project Works Monitoring									
1	Water samples from rivers in three locations once in four months for a period of three years. 3x3x3 = 27 Nos.	27 Nos				27 Nos				
2	Water samples from rivers in three locations once in four months for a period of three years. 3x1x3 = 3 Nos	3 N0s				3 Nos				
3	Hiring Jeep driver on service contract basis for the Department vehicle =1Manmonths/yearx3years=3 Nos	3 Man months				3 Man months				
4	Conveyance, Purchase of Cans, bottles, chemicals and Documentation of water quality data engaging labour	LS				LS				
5	Provisions for field visits for environmental monitoring for project activities with respect to environmental safe guards	3 years				3years				
П	Environmental and Social knowledge base									
1	Village level data collection on Environmental and Social state regarding other impacts	6 Man months				6 Man months				
2	Expert analysis and Development reporting on other impacts	LS				LS				
	Impact studies due to project investments	4 man				4 man				
4	Expert analysis and Development reporting due to project investments	months L.S				months L.S				
Ш	Environmental and Social Awareness creation			ı						
1	Awareness propagation through Stickers, Tin sheets, Phamlets and Banners	3 years				3 years				
2	Perparing and publishing Environmental atlas for the sub basin for the use of line departments\institutions for better management of sub basin.	L.S				L/S				
3	Documentation of the entire activities, Up gradation of computer and accessories and purchase of Video films and stationeries and engaging computer operator	LS				LS				
IV	Variation in Rates and unforeseen items					LS				

Name of Work : - Environmental Monitoring on Water and Soil Quality and Creating Awareness & Updating of "Environmental and Social Assessment Report" for UPPATHURAR SUBBASIN

Abstract Estimate

		Abstract Estimate						
SI no	Qty.	Description of work	Rate (Rs)	Per	Amount			
1	Monitoring	Water and Soil Quality, Project Works Monitori	_ , ,					
1		27 Testing charges for Water samples 1400 Each						
•	Nos	rooting onargoo for trator campios	1400	Lucii	37800			
2	3	Testing charges for Waterl sample	12000	LS	36000			
_	Nos	(pesticides)						
3	3 Man	Hiring Jeep driver on service contract	3500	1Man	10,500			
	months	basis		month	,			
4	LS	Conveyance, Purchase of Cans, bottles, chemicals and Documentation of water quality data Engaging labour	LS	LS	13800			
5	3 years	Provisions for field visits for environmental monitoring for project activities with respect to environmental safe guards	2000	year	6000			
Ш		ntal and Social knowledge base						
1	6 Man months	Village level data collection on Environmental and Social state regarding other impacts	5000	1Man month s	35,000			
2	LS	Expert analysis and Development reporting on other impacts	LS	LS	15,000			
3	4 man months	Impact studies due to project investments	5000	1Man month s	20000			
4	L.S	Expert analysis and Development reporting due to project investments	L.S	L.S	10000			
Ш	Environme	ntal and Social Awareness creation						
1	3 years	Awareness propagation through Stickers, Tin sheets, Phamlets and Banners	1000	Per year	3,000			
2	L.S	Perparing and publishing Environmental atlas for the sub basin for the use of line departments\institutions for better management of sub basin.	L.S	L.S	50000			
3	LS	Documentation of the entire activities, Up gradation of computer and accessories and purchase of Video films and stationeries and engaging computer operator	LS		12,000			
IV	LS	Variation in Rates and unforeseen items			900			
		1						

(Rupees Two Lakhs and fifty thousand only)



GROUNDWATER DIVISION, TIRUNELVELI.

1. **GROUNDWATER STATUS**

The uppathurar sub-basin falls in Kovilpatti and Pudur Blocks of thothukudi District and sattur block of virudhunagar district. As per the latest groundwater potential assessment in thoothukudi District these two blocks have been categorized as "Over-Exploited", which means that the annual groundwater extraction for all purposes is more than 100% of the annual groundwater recharge.

2. WATER LEVEL CONDITIONS

The average pre-monsoon water level for the last 35 year in this sub basin area is 7.75 m below ground level and the average post-monsoon water level is at 4.14 m below ground level. (Observed from the nearest control well No.93114 Located at Therkku Muthalapuram village.)

3. ARTIFICIAL RECHARGE TO GROUNDWATER

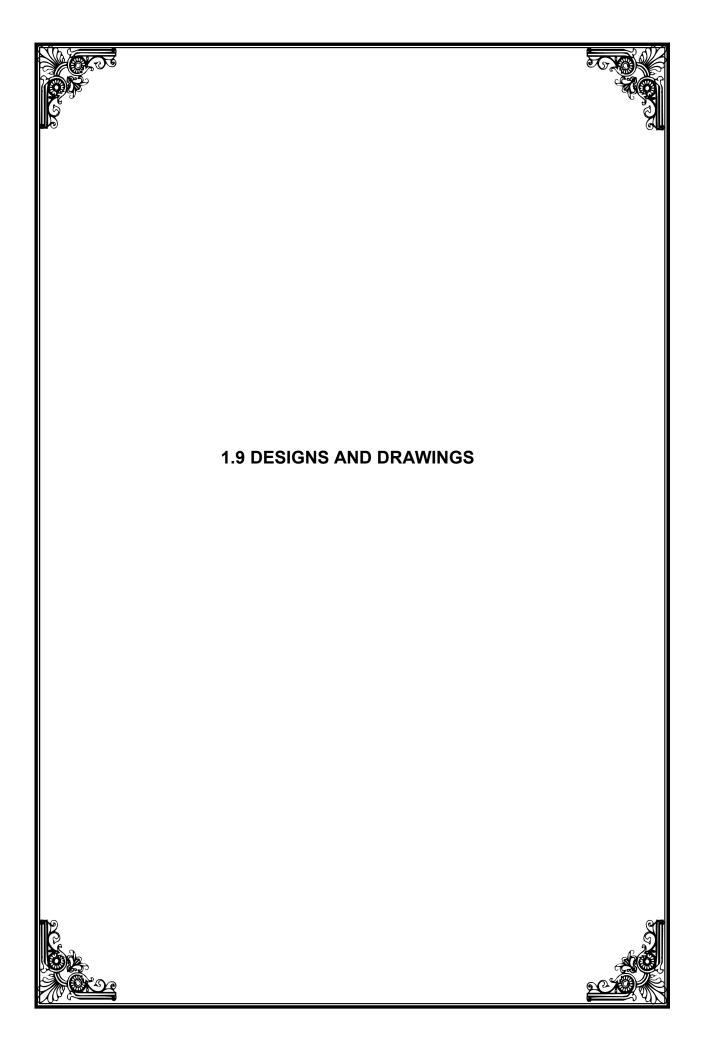
The artificial recharge to ground water aims at augmentation of ground water reservoir by modifying the natural movement of surface water utilizing suitable civil construction techniques. Artificial recharge techniques normally address to following issues:-

- (i) To enhance the sustainable yield in areas where over-development has depleted the aquifer.
- (ii) Conservation and storage of excess surface water for future requirements, since these requirements often changes within a season or a period.
- (iii) To improve the quality of existing ground water through dilution.
- (iv) To remove bacteriological and other impurities from sewage and waste water so that water is suitable for re-use.

The basic purpose of artificial recharge of ground water is to restore supplies from aquifers depleted sue to excessive ground water development.

4. RECOMMENDED ARTIFICIAL RECHARGE STRUCTURES.

- 1. Construction of series of check across the Uppathurar is suitable in this area.
- 2. Old un-used irrigation wells may be converted in to artificial recharge structures after constructing suitable filter beds for rain water.



REHABILITION OF MEENAKSHIPURAM TANK SUPPLY CHANNEL TOFEED MEENAKSHIPURAM TANK IN ETTAYAPURAM TALUK OF TOOTHUKUDI DISTRICT

DESIGN CALCULATION OF SUPPLY CHANNEL

Total ayacut of Meenakshipuram tank is 53.64Ha. or 132.50Ac

Assuming a duty of 6 acres per mcft of water.

The required volume of supply = Ayacut/duty

= 132.50/6 = 22.08 mcft

The quantity to be supplemented = 1/3 of the total requirement

 $= 1/3 \times 22.08$

= 7.36 M.cft

Add 20% for losses = 1.47 M.cft

= 8.83 M.cft

Number of days of supply = 4 days

Therefore discharge in the channel = 8.83×10^6 cft / $4 \times 24 \times 60 \times 60$ sec

= 25.55 cusecs (or) 26.00 cusecs

 $\begin{array}{lll} \mbox{Required discharge} & = 26 \mbox{ cusecs} \\ \mbox{Bed level open off take @ 0m} & = 30.600 \mbox{ m} \\ \mbox{Bed level @ tank} & = 27.600 \mbox{ m} \\ \mbox{Difference} & = 3.000 \mbox{ m} \\ \mbox{Therefore bed tall} & = 3.000/3000 \end{array}$

= 1 in 1000

Assume a Section = 5 m x 0.75

Side Slope = 1:1

A = 0.75/2(5+6.50) = 4.31 m^2 P = $5 + 2 (0.75^2 + 0.75^2)$ = 7.12m^2 R = A/P = 4.31/7.12 = 0.61mV = $1/0.025 \times (0.58)^{2/3} \times (1/1000)^{1/2}$

 $= 40 \times 0.72 \times 0.03$

= 0.864 cusecs (or) 0.864 / 0.0283 = 30.53 cusecs (or) 31 cusecs

Hence Safe

Adopt Section = $5m \times 0.75m$

RECONSTRUCTION OF SURPLUS @ LS 1850m - 1860m OF NALLI BIG TANK IN SATTUR TALUK OF VIRUDHU NAGAR DISTRICT

Design Calculation of Weir

Combined Catchment = 16.59 sq.km

Intercepted Catchment = 12.88 sq.km

Maximum water level M.W.L = 31.180 m

Full tank Level F.T.L = 30.580 m

Ground Level G.L = 27.400 m

Tank Bund Level T.B.L = 32.080 m
Slope on either side of bund = 2 : 1
Ryve's coefficient for combined Catchment = 9.00
Ryve's coefficient for intercepted Catchment = 1.80

Using equation we have

 Q_p = Peak flood discharge = $C_1A^{2/3} - c_1 a^{2/3}$

Where C = 9.0 A = 16.59 Sq.km $c_1 = 1.8$ a = 12.88 Sq.km

 Q_p = 9.0(16.59)^{2/3} - 1.80(12.88)^{2/3} = 9 x 6.56 - 1.80 x 5.54 = 49.07 cumecs say 50 cumecs

le., Max. head of water over surplusweir = H = 31.180 - 30.580= 0.60 m

Therefore crest of weir is kept @ F.T.L

:. Depth of drop ie height weir crest = D = 30.580 - 27.400= 3.18m (or) 3.20m

The width of horizontal masonry floor = 2 (D+H)= 2 (3.20 + 0.60) = 7.60m

The length of the weir can be find out using the equation

 $Q_{\rm p} = C.LH^{3/2}$

Where $Q_p = 49.07$ cumecs say 50 cumecs

C = 1.84

The Discharge through the existing three weir of the tank

 $Q_p = 1.84 \times (17+17+25) \times (0.60)^{3/2} = 50.45 \text{ cumecs}$

Where as the total calculated discharge is 50 cumecs. Hence, the existing Three weir is also sufficient to discharge. But the existing one more dilapilated weir is to be reconstructed with existing length of weir to be maintained as 10m

 $Q_p = 1.84 \times 10 \times (0.60)^{3/2} = 8.55 \text{ cumecs}$

The existing three weir discharge = 50.45 cumecs
The forth reconstruction weir discharge = 8.55 cumecs

Total discharge of the tank = 59.00 cumecs

But the available max. flood discharge = 50 cumecs

Hence safe

