



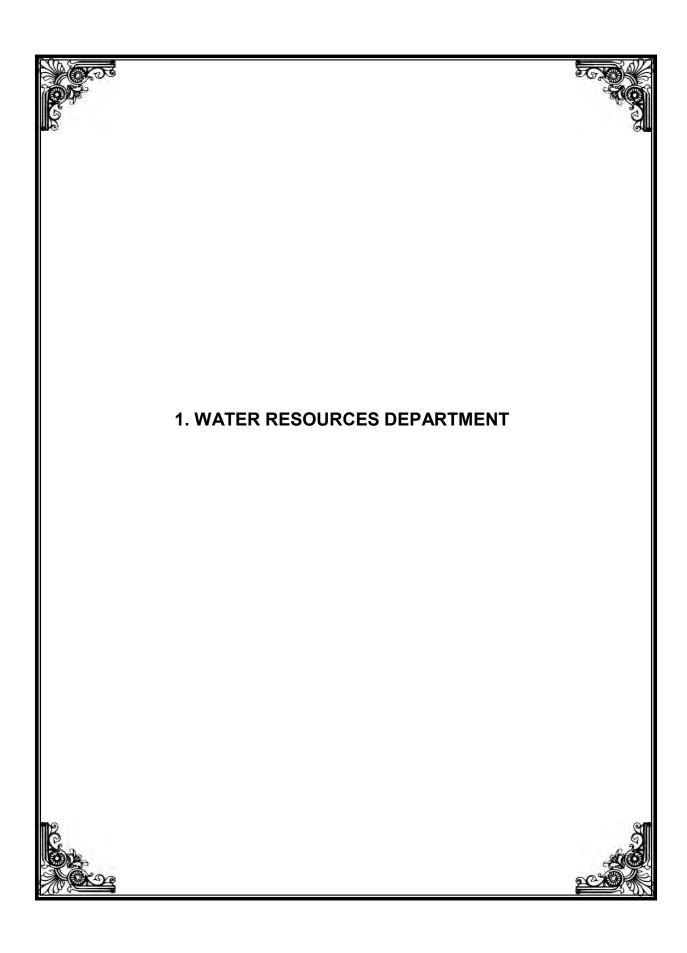
TN - IAMWARM PROJECT


VAIPPAR MAIN RIVER SUB BASIN

WATER RESOURCE DEPARTMENT









1.1. INTRODUCTION

1.1 GENERAL:

Agriculture is the dominant sector in the Indian economy. Tamil Nadu, which is supposed to be the next state to Rajasthan in average annual rain fall depends largely on the surface water irrigation as well as ground water irrigation. The state has used the surface and ground water potential to the maximum limit and hence the future development and expansion depends only on the efficient and economical use of water potential and resources available.

To achieve the water use efficiency it is necessary to improve and upgrade the existing conveyance system and also to introduce modern irrigation methods.

With the above objectives a comprehensive programme has been proposed with Multi disciplinary approach.

1.2 DESCRIPTION OF THE VAIPPAR BASIN:

The Vaippar river Basin is one of the Major river basins in Tamil Nadu having a drainage area of 5423 Sqkm. It is bounded by Vaigai basin and western ghats on the western side, Tamarabarani and Kallar river basin on southern side and Gundar river basin on northern side. The basin area is covered in 4 districts namely Virudhunagar 68%, Thoothukudi 20% Madurai 7% and Thirunelveli 5%. The length of the Vaippar river is 112 kms finally it debouches in to Gulf of Mannar.

This basin has been divided into 13 sub-basins namely as follows:

- 1. Nichabhanadhi
- Kalinkalar
- 3. Deviar
- 4. Nagariyar
- 5. Sevalperiyar
- 6. Kayalkudiyar
- 7. Vallampatti odai
- 8. Sindaplli Uppodai
- 9. Arjunanadhi

- 10. Gowshiganadhi
- 11. Uppathurar
- 12. Senkottaiyar
- 13. Vaippar Main

1.3.DESCRIPTION VAIPPAR MAIN RIVER SUB BASIN

The Main river Vaippar Sub Basin includes the Tanks and Tank group entering in to Vaippar (or) Surplus flows into Vaippar river. The river attains the name Vaippar only after the confluence of Deviar with Nichabanadhi. After this confluence and joining of Kayalkudiyar Vembakottai reservoir and Irukkankudi Reservoir has been constructed from where the river has got a well defined course. It traverses in Sathur taluk of Virudhunagar District, Ettayapuram and Vilathikulam taluk of Thoothukudi District. The basin area of the main river course also lies in the above taluks. Arjuanadhi and Senkottaiyar are the two tributaries which join in the left flank of the river. Similarly Vallampatti Odai and Uppathur join in the right flank of the river. The river finally confluences in Gulf of Mannar near Vaippar village in Thoothukudi District.

There are two reservoirs and three anicuts across this river. The Vembakottai reservoir is constructed in the head reach just above the confluence of Kayalkudiyar of this river with a capacity 22.5 MCM (797 Mcft) to feed 3280 ha of dry land and Irukkankudi reservoir is under construction across Vaippar just after the confluence of Arjuanadhi with Vaippar. The capacity of the reservoir is 14.14 MCM (500 Mcft) and its command area is 3787 ha of irrigated dry crops.

Sankaranatham anicut is the next cross masonry work across this river after Vembakottai reservoir. This anicut is constructed after the confluence of Vallampatty Odai with Vaippar. The registered ayacut under the anicut is 239.17 Ha.

There is one anicut called Nenmeni anicut, which is recently constructed across Vaippar. This anicut is situated just about 2 Km downstream of the Irukkankudi reservoir site having an ayacut of 169.57 Ha..

Athangarai anicut is the last anicut across Vaippar. It is constructed after the confluence of Senkottaiyar with Vaippar. The registered ayacut under this anicut is 910.15 Ha. Below Athangarai Anicut there are a number of small streams and surplus water of rainfed tanks falling on either side of Vaippar flows to the sea. The number of rainfed tanks

and registered ayacut in this portion is about 20 and 2689.54 ha respectively. Sathur and Vilathikulam are the major towns in this basin.

This sub basin consists only plain and the total drainage area of the main course is 797 Sq. km. This basin area is very flat especially from Athangarai anicut to the sea as the confluence point of the river to the sea lies in this portion. The system ayacut under 2 tanks is (Keelanattukurichi and Vadamalapuram Tank) 143.28 ha and rainfed ayacut (under non system 20 tanks) is 2689.54 ha and the total ayacut is 2832.82 Ha.

Kovilpatti, Vilathikulam, Sivakasi and Sathur are the four rainfall stations which have got influential effect on this basin. Out of these, the influential area of Vilathikulam rainfall stations in 83.6% of the total area of the sub basin.

Ayacut Details

Virudhunagar District:

Sivakasi Taluk : 180.91

Sattur Talk : 739.95

Sub Total : 920.86 Ha

Thoothukudi District:

Ettayapuram Taluk : 1114.68

Vilathikulam Taluk : 797.28

Sub Total 1911.96 Ha

Total 2832.82 Ha

CLUSTER WISE / INFRASTRUCTURE WISE / VILLAGE WISE

CONVERGENT TABLE

CLUSTER -1 VAIPPAR MAIN RIVER – SUB BASIN

	Name of the cluster/ Infrastructure/ Village	То	Total Ayacut (Ha)			Area (H	a)	WRO		
SI.No.		FI	PI	Gap	Wop	WP	Gap	Act	No	
1	Vembakkottai Tank	49.63	4.000	30.14	53.63.0			Bund RC/Slu Re/We	4420m 2No 1No	
2	Pandiyan Tank	9.65	7.88	31.82	17.530			Bund Re/Slu Re/We	2310m 3No 1No	
3	Alagapuri tank	0.00	26.840	20.95	26.840			Bund Rc/Slu Re/We	1463m 1No 1No	
		59.28	38.72	82.91	98.00			Bund Re/Slu RC/Slu Re/We	8193m 3No 3No 3No	

CLUSTER WISE / INFRASTRUCTURE WISE / VILLAGE WISE

CONVERGENT TABLE

CLUSTER -2 VAIPPAR MAIN RIVER – SUB BASIN

	Name of the	То	otal Ayacut (H	a)	Total	Area (H	a)	WRO	WRO		
SI.No.	cluster/ Infrastructure/ Village	FI	PI	Gap	Wop	WP	Gap	Act	No		
1	O.Mettupatti	1.01	38.98	15.28	39.99			Bund Re/Slu Re/We	1650m 2No 1No		
2	Pethureddiyapatti	1.560	31.160	15.04	32.720			Bund Re/Slu Re/We	1000m 2No 1No		
3	Subramaniyapuram	-	27.47	16.68	27.470			Bund Re/Slu Re/We	1650m 2No 1No		
4	Kollapatti Periyakulam	214.975	4.410	19.845	219.385			Bund Re/We Re/Ani	4650m 1No 1No		
5	Nenmeni	164.480	5.32	-	169.700			Bund RC/Slu Re/We Re/Ani	5500m 5No 1No 1No		
6	Mudithalai	10.020	28.765	7.35	38.790			Bund RC/Slu Re/We	3100m 1No 3No		
7	Ayyampatti	12.260	4.85	120.59	17.110			Bund Re/Slu Re/We	3400m 4No 1No		
		404.305	140.955	194.785	545.165			Bund Re/Slu RC/Slu Re/We Re/Ani	20950m 10No 6No 9No 2No		

CLUSTER WISE / INFRASTRUCTURE WISE / VILLAGE WISE CONVERGENT TABLE

CLUSTER -3 VAIPPAR MAIN RIVER – SUB BASIN

	Name of the	Total Ayacut (Ha)			Total Area (Ha)			WRO		
SI.No.	cluster/ Infrastructure/ Village	FI	PI	Gap	Wop	WP	Gap	Act	No	
1	Keelanattukurichi	17.34.5	25.62	78.46.50	42.965			Bund Re/Slu RC/Slu Re/We	3400m 1No 1No 1No	
2	Arunachalapuram	11.78.0	1	59.04.0	11.780			Bund Re/Slu Re/We	2200m 2No 1No	
3	Vadamalapuram	5.22.0	11.53	5.10.0	16.75			Bund Re/Slu Re/We	1150m 1No 1No	
4	Nambipuram	81.33.50	54.01	163.80.5	135.34.5			Bund Re/Slu RC/Slu Re/We Re/Sur Esc Re/Ani	4000m 4No 2No 1No 2No 1No	
5	Sindalakarai	0.49.0	11.88.5	90.00.5	12.37.5			Bund Re/Slu Re/We	1800m 3No 1No	
		116.17.0	103.04.5	396.41.5	219.21.50			Bund Re/Slu RC/Slu Re/We Re/Sur Esc Re/Ani	12550m 11No 4No 4No 2No 1No	

CLUSTER WISE / INFRASTRUCTURE WISE / VILLAGE WISE CONVERGENT TABLE

CLUSTER -4 VAIPPAR MAIN RIVER – SUB BASIN

	Name of the cluster/ Infrastructure/ Village	Total Ayacut (Ha)			Total Area (Ha)			WRO		
SI.No.		FI	PI	Gap	Wop	WP	Gap	Act	No	
1	Arunkulam	1.25.0	28.50.0	18.41	29.75.0			Bund Re/We	1500m 1No	
2	Padanthapuli	-	33.45.0	20.45	33.45.0			Bund Re/Slu RC/Slu Re/We	1180m 1No 1No 1No	
3	T.Pudupatti	-	379.44.50	65.70.50	379.44.50			Bund Re/Slu Re/We	2250m 2No 1No	
		1.25.0	441.39.5	104.56.50	442.64.50			Bund Re/Slu RC/Slu Re/We	4930m 5No 1No 3No	

CLUSTER WISE / INFRASTRUCTURE WISE / VILLAGE WISE

CONVERGENT TABLE


CLUSTER -5 VAIPPAR MAIN RIVER - SUB BASIN

	Name of the cluster/ Infrastructure/ Village	Total Ayacut (Ha)			Total Area (Ha)			WRO	
SI.No.		FI	PI	Gap	Wop	WP	Gap	Act	No
1	Vilathikulam	9.035	63.15.0	10.77.50	72.185			Bund Re/HeSlu Re/Ani	2650m 1No 1No
2	M.Jegaveerapuram	-	35.65.0	31.58.0	35.65.0			Bund Re/Slu Re/We	2150m 3No 1No
3	Thathaneri	5.03	125.83.0	273.82	130.86			Bund Re/Slu RC/HeSlu Re/We	5883m 5No 1No 1No
4	Melmandai	40.87.0	94.57.0	58.81	135.44			Bund RC/Slu Re/We	8168m 2No 2No
		54.93.5	319.20.0	374.98.5	374.13.5			Bund Re/Slu RC/Slu Re/We Re/HeSlu Re/Ani	18851m 5No 2No 3No 2No 1No

CONVERGENT TABLE- ABSTRACT (FOR EACH CLUSTER)

VAIPPAR MAIN RIVER – SUB BASIN

	Name of the	Total Ayacut (Ha)			Tota	l Area (l	Ha)	WRO		
SI.No.	cluster/ Infrastructure/ Village	FI	PI	Gap	Wop	WP	Gap	Act	No	
1	Cluster 1	59.28	38.72	82.91	98.00			Bund Re/Slu RC/Slu Re/We	8193m 3No 3No 3No	
2	Cluster 2	404.305	140.955	194.785	545.165			Bund Re/Slu RC/Slu Re/We Re/Ani	20950m 10No 6No 9No 2No	
3	Cluster 3	116.17.0	103.04.5	396.41.5	219.21.50			Bund Re/Slu RC/Slu Re/We Re/Sur Esc Re/Ani	12550m 11No 4No 4No 2No 1No	
4	Cluster 4	1.25.0	441.39.5	104.56.50	442.64.50			Bund Re/Slu RC/Slu Re/We	4930m 5No 1No 3No	
5	Cluster 5	54.93.50	319.20.0	374.98.50	374.13.50			Bund Re/Slu RC/Slu Re/We Re/HeSlu Re/Ani	18851m 5No 2No 3No 2No 1No	
	Total	635.940	1043.315	1153.660	1679.160			Bund Re/Slu RC/Slu Re/We Re/HeSlu Re/Sur Esc Re/Ani	65474m 34No 16No 23No 2No 2No 4No	



VAIPPAR MAIN RIVER BASIN

1.2. HYDROLOGY

1.2.1. CATCHMENT AREA:

The catchment area of this Sub Basin is 797 Sq km. This Sub Basin receives rain fall from North – East monsoon. During summer, the rain fall received is more or less equal to that of south – West monsoon. There are 20 No of non system tanks and 2 No of System tanks under the control of WRD with a total registered ayacut of 2832.82 Ha.

1.2.2. HYDROMETROLOGY:

The weather data observed at Kavalur water shed, maintained by the Chief Engineer, WRD, State Ground Water and Surface Water Resources Data Centre, Chennai is used for analysis, since long term data is available.

1.2.3 RAIN FALL:

There are four influencing rain fall station in this Sub Basin namely Sivakasi, Sattur, Kovilpatti, Vilathikulam,. The mean arial annual rainfall of this sub basin 708 mm. The south – West monsoon rainfall is 117mm and that of North- East monsoon rainfall is 373 mm. Remaining 218 mm of rainfall is in winter and summer seasons.

1.2.4 CLIMATE:

The annual temperature varies from 23.94°C to 34.89°C The average mean temperature is 29.41°C.

RELATIVE HUMIDITY:

The average relative humidity is 62.47%

WIND SPEED:

The average wind speed is 4.75km/hour. Increase in wind speed occurs during the cyclone which occurs mostly in November.

SUN SHINE:

The average sun shine hours is 7.29 hours per day.

1.2.5. SOIL CLASSIFICATION:

Soils classification maps have been prepared in 1996 by the National Bureau of Soil Survey and Land use Planning, Bangalore (NBSS) in co operation with the Department of Agriculture of Tamil Nadu. Based on this, the predominant soil order found in this Sub Basin, are Inceptisol, Alfisol, and vetisols.

1.2.6 LAND HOLDINGS:

More than 85.6 % of the land holdings are below 1 Ha followed by 9.5 % of land holding with 1 to 2 Ha size medium farmers having 2 to 5 ha are 3.8% and big farmers contributes to 1.10% only. The total Nos of land holdings is 13800.

Category	Size of Holdings	Numbers	% to total
Marginal	Below 1.00 ha	11813	85.6
Small	1.00 – 2.00 ha	1311	9.5
Medium	2.00 – 5.00 ha	3533	12.70
Big	5.00 ha & above	1086	3.90
	TOTAL	13800	100.00

1.2.7.DEMOGRAPHY:

There are five blocks lying partially in this Sub Basin. They are Sattur and Venbakkottai Blocks of Virudhunagar District and Pudur and Vilathikulam Blocks of Thoothukudi District. The population details were obtained from the Director of Statistics, Chennai are used for calculation of domestic water requirement.

Name of sub	Total	Total	Population				
basin	number of blocks	number of villages	2004	2010	2025		
Vaippar main river Sub Basin	4	24	215102	231976	280605		

1.2.8 WATER POTENTIAL:

Surface Water Potential : 59.41 M Cum
Ground Water Potential : 49.66 M Cum
Total : 109.07 M Cum

TANKS MAINTAINED BY PANCHAYAT UNION IN VAIPPAR MAIN RIVER SUB BASIN – VIRUDHUNAGAR DISTRICT

SI No	Name of village	Name of tank	Ayacut in Ha
1	Kottaipatti Kanmai	Kottaipatti	14.94
2	Panduvarpatti Kanmai	Panduvarpatti	21.04
3	Patandhal Kanmai	Patandhal	35.61
4	Soorankudi Kanmai	Nadusoorankudi	26.39
5	Soorankudi Kanmai	Kanmai Soorankudi	18.13
6	Chadrapatti Old Tank	Chadrapatti	18.03
7	Chadrapatti New Tank	Chadrapatti	17.4
8	Kosavankulam Tank	Nenmeni	2.04
9	Sinduvapatti Tank	Sinduvapatti	16.18
			169.76

Tanks Maintained by Panchayat Union in Vaippar Main River Sub Basin in Thoothukudi District.

SI.No	Name of Tank	Name of Village	Ayacut(in Ha)
1	Mottaiyanendal	M.Shummugapuram	38.87
2	Veppankulam	M.Shummugapuram	10.93
3	M.Senkulam	Melmandai	28.34
4	Pallakulam (West)	Pallakulam	31.17
5	Pallakulam (Eest)	Pallakulam	18.85
6	Kalaikuttam	Vaippar	23.74
7	V.Senkulam	Vaippar	7.69
8	Nochikulam	Melmandai	20.24
9	Poyyankulam	Melmandai	9.27
10	Sambakulam	Melmandai	38.87
11	Sippikulam	Vaippar	3.39
12	Thulukkankulam	Vaippar	14.57
13	Ariyanakipuram	Ariyanakipuram	38.77
14	Eswaravadiammal Tank	M.Karisalkulam	16.75
15	Bommaiyankulam Tank	Ayanbommaiyapuram	4.45
16	Vedapatti Kulam	Vedapatti	20.2
17	Arasankualm	Puliyankulam	6.17
18	Puliyankulam	Puliyankulam	13.38
19	Periakulam	Muthulapuram	8.39
20	Ayansengalpadai	Ayansengalpadai	21.54
21	Marthandanpatti Tank	Marthandanpatti	28.07
			403.65.00

Water requirement - 6 Acres / MCFT for wet crops Water requirement - 14 Acres / MCFT for dry crops

Water requirement for PWD Tanks – Wet crops (643.78 Ha or 1590.78 Ac)	:	265.13 Mcft or 7.52 Mcum
Water requirement for PWD Tanks – Dry crops (1035.39 Ha or 2558.45 Ac)	:	182.75 Mcft or 5.18 Mcum
Water requirement for PU Tanks – wet crops (30 tanks – 573.41 Ha or 1416.90 Ac)	:	101.21 Mcft or 2.87 Mcum
Total water requirement – Pre Project	:	549.09 Mcft or 15.56 Mcum

Vaippar Main River Sub Basin CROPPING PATTERN (Without Project and With Project)

Season	Crops	<u> </u>	Without	Project			With	h Project	
		FI	PI	GAP	Total	FI	PI	GAP	Total
Perennial	Coconut (Drip)								
crop	Sapotta (Drip)								
	Total								
Annual crop	Sugarcane								
	Banana								
	Total								
Crop I Sep-	Paddy	635.950			635.95	622.00			622.00
Jan	Cholam		87.93		87.93				
	Cotton		72.75		72.75	50.00			50.00
	Cumbu		15.10		15.10				
	Maize		190.50		190.50	400.00	_		400.00
	Sun Flower		28.14		28.14	100.14			100.14
	Chillies		160.23		160.23	450.23			450.23
	Pulses		480.74		480.74	519.75			519.75
	Bhendi	7.830			7.83	74.00			74.00
	Senna	0.000				40.00			40.00
	Fodder cholam	0.000				10.00			10.00
	Tomoto	0.000							
	Prosopis			566.70				566.70	566.70
	Fallow/Gap			586.95					
	Total	643.780	1035.39	1153.65	2832.82	2266.12		566.70	2832.82
	Sub total								
Crop II Fep-	Cotton					20.00			20.00
Apr	Maize					170.00			170.00
	Pulses					250.00			250.00
	Sun Flower					20.00		566 70	20.00
O T-4 1	Total	643.780	102# 20	1150 (5	2832.82	460.00		566.70	
	Grand Total	043.700	1035.39	1153.65	2032.02	2726.12			3292.82
Cropping Intensity					59.28%				96.23%

1.2.12:LIVE STOCK- POPULATION:

Name Of Sub	White & Black	Sheep &	Pigs	Others	Poultry
Basin	cattle	Goats			
Vaippar main river Sub Basin	30068	98046	2458	3423	89060
Monthly Requirement.	99.22	52.94	3.69	18.56	0.53

1.2.13 INDUSTRIES & MONTHLY WATER DEMAND in Mcum:

Name of	Medium Ir	ndustries		Small Indi	ustries		Water Requirement					
sub basin	1994	2009	2024	1994	2009	2024	1994	2009	2024			
Vaippar												
main												
river				1770	5616	17815	0.27	0.84	2.66			
Sub												
Basin												

1.2.14 CROP WATER REQUIREMENT WITHOUT PROJECT:

Vaippar main river Sub Basin

Crop water requirement without Project.

Na	me of Crop	Area in Ha	Crop water requirement in mm	Total Crop water requirement in Mcum	Irrigation water requirement at source n=0.43	Total Irrigation requirement in Mcum
	Coconut					
	Bendy	7.83	500	0.04	0.09	0.09
	Sunflower	28.14	300	0.08	0.19	0.19
I Crop	Paddy	635.95	780	4.96	11.53	11.53
	Cholam	87.93	300	0.26	0.60	0.60
	Cumbu	15.1	300	0.05	0.12	0.12
	Maize	190.5	550	1.05	2.44	2.44
	Pulses	480.74	293	1.41	3.28	3.28
	Cotton	72.75	400	0.29	0.67	0.67
	Chillies	160.23	500	0.80	1.86	1.86
	Prosapis	586.95	-	-	-	
	Gap Area	566.70	-	-	-	
	Total	2832.82		8.94		20.78

Water Potential

Total Potential (Mcm)	=	109.07
Ground Water Potential (Mcm)	=	49.66
Surface Water Potential(Mcm)	=	59.41

Water Demand without Project

Domestic	(Mcm)	=	3.48
Livestock	(Mcm)	=	2.63
Industrial	(Mcm)	=	2.33
Irrigation	WRO	=	20.78
	PU & GW	=	3.41
Total Water	er Demand (Mcm)	=	32.63

Water Balance(Mcm) = 76.44

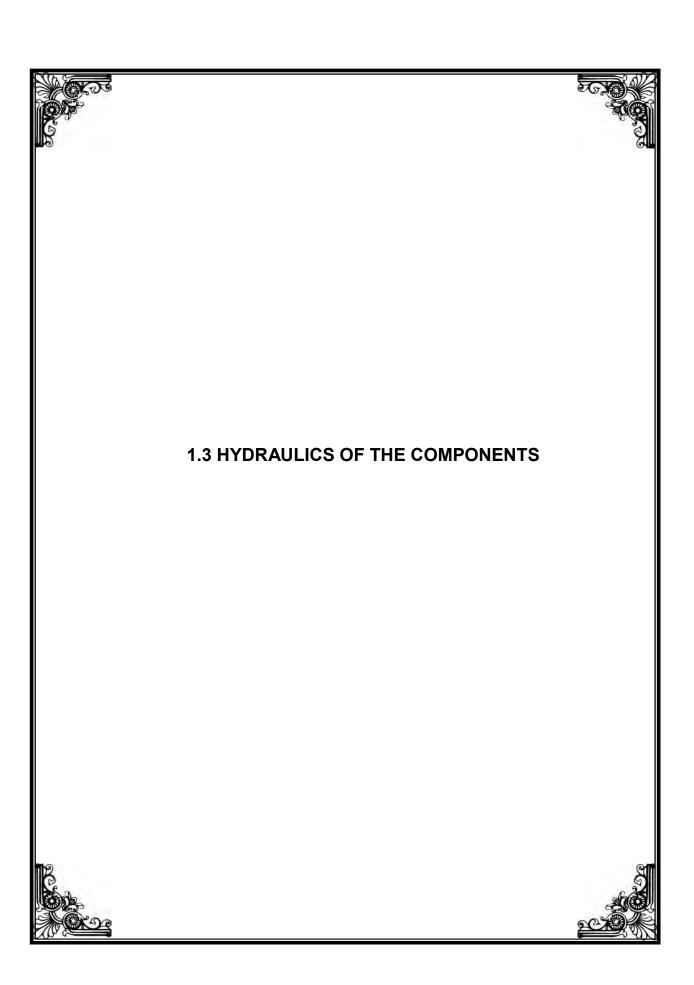
1.2.15 CROP WATER REQUIREMENT WITH PROJECT :

SI.No.	Name of	Cron	Extent in		Water irement	Irrigatio	n Water E	Efficiency	Total
31.110.	Name of	Стор	Ha.	mm	МСМ	Surface water 0.53	Drip 0.8	Sprinkler 0.7	MCM
I PERENNIA	AL CROPS								
1	Coconut	SFI							
	Total								
II ANNUAL	CROPS								
1	Banana	SFI							
	Total								
II	I Crop								
1	Paddy		622.00	780	4.85	9.15			9.15
2	Sunflower		100.14	300	0.3	0.57			0.57
3	Bhendy		74.00	500	0.37	0.70			0.70
4	Maize	SFI	400.00	550	2.20	4.15			4.15
5	Pulses	SFI	519.75	293	1.52	2.87			2.87
6	Cotton		50.00	400	0.2	0.38			0.38
7	Chillies	SFI	450.23	500	2.25	4.25			4.25
		DRIP							
8	Chenna	SFI	40.00	293	0.12	0.23			0.23
		SPRINKL ER							
9	Fodder		10.00	30	0.03	0.06			0.06
	Total		2266.12			22.36			22.36
III	II Crops								
1	cotton		20.00	400	0.08	0.15			0.20
2	Sunflower		20.00	300	0.06	0.11			0.26
3	Maize		170.00	550	0.94	1.77			0.42
4	Pulses		250.00	293	0.73	1.38			0.50
5	Bhendi	SFI							0.20
		SPRINKL ER							0.16
	Total		460.00			3.41			3.41
	Grand Total		2726.12			25.77			25.77

Water Potential

Surface Wa	ater		
Potential(M	cm)	=	59.41
Ground Wa	iter Potential		
(Mcm)		=	46.66
Total Poter	ntial (Mcm)	=	109.07
Water Dem	nand without Pr	oject	
Domestic	(Mcm)	=	3.48
Livestock	(Mcm)	=	2.63
Industrial	(Mcm)	=	2.33
Irrigation	WRO	=	25.77
	PU & GW	=	3.41
Total Wate	r Demand (Mcn	n) =	37.62

Water Balance(Mcm) = 71.45



HYDRAULIC PARTICULARS VAIPPAR MAIN RIVER – SUB BASIN

a) ANICUT

	w) 1 11	VICU I		1															
	cut			ıt(M)	nicut		_	Sq.km	od lecs/	ation		(M)	cumecs	3	Supp	ly Ch	annel		
SI.No	Name of Anicut	Village	Ayacut (Ha)	Length of Anicut(M)	Crest level of Anicut (M)	Front (M)	Free Sq.km	Combined Sq.	Maximum flood discharge Cumecs/ Cusecs	Head sluice Location	Vent(M)	Sill Level sluice	Discharge curr	Length (m)	Bed width (M)	FSD (M)	Bed slope	Sluice	Remarks
1	Sankara natham	Sankara natham	239.17	271.34	+55.080	+67.00	304.53	1757.77	49840 C/s	Right Bank of Anicut	4	64.00	9.34	7600	11	2	1in 1000	1	1
2	Nenmani	Periya Kollapatti	169.57	730	+30.000	+31.50	21.42	1728	51435 C/s	Right side	2 vents	55.62	2.718	2750	6	2	1 in 1000	1	-
3	Athangarai Anicut	Athangarai	910.15	333.10m	+18.70	+21.64m	81.92	4561.92	91066 Cusecs	Athangarai LS '0' m	3 Nos 1.83x 1.22m	+17.31	7.08	7400	6.10	1.20	1.2000		
4	Nalli Uppodai Anicut	Tholmalai patti	121.11	60m	+38.60	+40.40	33.82	267.01	360 C/s	LS '0' m Tholmalaipat ti	2 No 1.85 X 1.90	37.30	200/ Cs	5200m	6.00 m	1m	1.2000		

b) TANKS (System Tanks)

SI. No	District	Taluk	Name of Tank	Ayacut in Ha	Capacity in Mcft	Number of Fillings	Free catchment in SqKm	Combined Catchment in Sq.Km	Water spread area(Sq.Km)	FTL in M	MWL in M	No.of Sluices	Le	os and ength of eir (m)	Discharge in Cusecs	Length of bund (M)	Length of Supply Channel (M)	Upper Tank	Lower Tank
1			Keelanattukurichi	121.43	23.38	2	18.25	18.25	24.83	20.000	20.910	3	2	33.00	1650	3400	-	-	Vadamalapuram
2			Vadamalapuram	21.85	4.70	2	10.82	10.82	0.21	30.000	30.600	1	1	38.00	1429	1150	-	Keelanattukuri chi	

b) TANKS (Non System Tanks)

v) 1			(11011 System																
Sl.	ict	ık		in Ha	in Mcft	Fillings	nt in SqKm	ment in Sq.Km	area(Sq.Km)	in M	in M	luices	Le	os and ngth of eir (m)	in Cusecs	(M) punc	y Channel (M)	Tank	Tank
No	District	Taluk	Name of Tank	Ayacut in Ha	Capacity in Mcft	Number of Fillings	Free catchment in SqKm	Combined Catchment in	Water spread a	FTL ii	MWL in M	No.of Sluices	Nos	Length in m	Discharge i	Length of bund (M)	Length of Supply Channel (M)	Upper Tank	Lower Tank
1			Vembakkottai Tank	83.77	30.90	1	5.2318	5.2318	1.02	90.98	91.74	2	1	30.02	1135	4420	1590	Nil	Pandiyan Tank
2		Sivakasi	Pandiyan Tank	49.35	44.55	1	15.36	23.22	1.056	89.98	90.59	3	1	69.65	1964	2310	850	Vembakkottai	Nil
3	nagar		Alagapuri tank	47.79	14.00	2	4.90	4.90	0.19	58.000	58.600	2	1	38.1	1462	1463	2600	Nil	Nil
4	Viruthunagar		O.Mettupatti Tank	55.27	6.37	1	1.94	1.94	0.19	97.100	97.700	2	1	21.00		1650	1850	Nil	Nil
5		Sattur	Pethureddipatti Tank	47.76	3.93	1	3.9	9.98	1.3	46.700	47.300	2	1	65.00	2477	1000	2800	Nil	Subramaniy apuram New Tank
6			Subramaniya puram New Tank	44.15	4.54	1	4.54	8.44	0.071	99.600	100.200	2	1	96.10	3690	1650	1100	Pethureddipatti Tank	Ayyampatti Tank

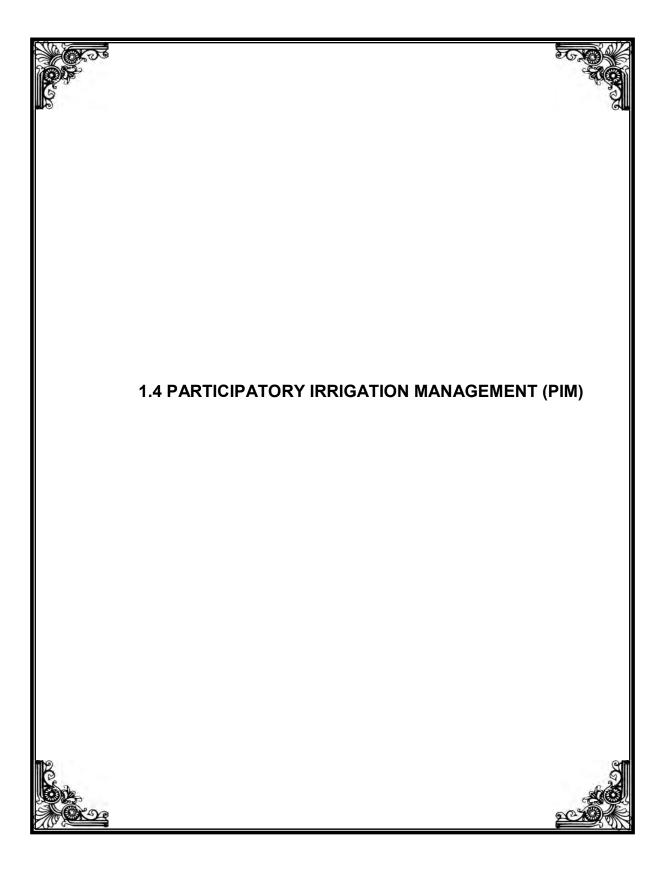
SI. No	District	Taluk	Name of Tank	Ayacut in Ha	Capacity in Mcft	Number of Fillings	Free catchment in SqKm	Combined Catchment in Sq.Km	Water spread area(Sq.Km)	FTL in M	MWL in M	No.of Sluices]	Nos and Length of weir (m) Length in m	Discharge in Cusecs	Length of bund (M)	Length of Supply Channel (M)	Upper Tank	Lower Tank
7.			Ayyampatti Tank	137.7	29	1	14.16	14.16	0.932	50.325	50.925	4	1	46.00	3049	3400	2400	Subramaniya puram New Tank	Nil
8.	ıagar	ı	Mudithalai Tank	46.14	35.4	2	2.3	4.6	1.07	48.930	49.530	1	3	44.34		3100	2500	Nenmani Tank	Nil
9.	Viruthunagar	Sattur	Kollapatti Big Tank	239.23	97.8	2	9.23	16.14	2.391	59.495	60.095	5	1	110.00	2834	4650	7600	Nil	Nenmani Tank
10			Nenmeni Tank	169.70	109.8	2	4	4.2	4.316	56.000	56.600	5	1	54	1040	5500	2750	Kollapatti Big Tank	Mudithalai Tank

				На	Mcft	Illings	in SqKm	nt in Sq.Km	a(Sq.Km)	Л	M	ces	Le	os and ngth of eir (m)	Cusecs	of bund (M)	Channel (M)		
SI. No	District	Taluk	Name of Tank	Ayacut in Ha	Capacity in Mcft	Number of Fillings	Free catchment in SqKm	Combined Catchment in Sq.Km	Water spread area(Sq.Km)	FTL in M	MWL in M	No.of Sluices	Nos	Length in m	Discharge in (Length of bur	Length of Supply Channel (M)	Upper Tank	Lower Tank
11		ıram	Padanthapuli puli	53.90	16.430	2	18.43	18.43	0.35	100.80	101.70	2	1	52.00	1906	1180	-	Nil	T.Pudupatti
12		Ettayapuram	T.Pudupatti	445.15	57.320	2	134.96	134.96	3.31	48.860	49.770	2	1	80.77	6015	2250	-	Sindalakarai Tank Padanthapuli tank	Vaippar river
13	Thoothukudi	Vilathikulam	Arunkulam	48.16	17.60	2	10.23	10.23	0.35	31.400	32.00	2	1	31.00	1.250	1500	-	Nil	Vaippar river
14	Thoo	Vilath	Melmandai	194.25	30.58	2	13.24	41.09	2.39	6.400	7.000	3	2	92.30	8725	8168	6450	Vilathikulam	M.
15			Thathaneri	404.68	79.39	2	27.85	27.85	3.95	13.720	14.320	5	1	79.30	2461	5883	9360	Vilathikulam tank	
16			M.Jegaveerapu ram	67.23	16.60	2	16.91	16.91		99.700	100.300	3	1	38.50		2150	-	Nil	Vaippar River

				la	1cft	lings	. SqKm	t in Sq.Km	area(Sq.Km)		-		Nos and Length of weir (m)		Cusecs	1 (M)	Channel (M)		
SI. No	+ + + + + + + + + + + + + + + + + + +	Taluk	Name of Tank	Ayacut in Ha	Capacity in Mcft	Number of Fillings	Free catchment in	Combined Catchment	Water spread area	FTL in M	MWL in M	No.of Sluices	Nos	Length in m	Discharge in C	Length of bund (M)	Length of Supply Ch	Upper Tank	Lower Tank
17			Vilathikulam	82.96	24.58	2	18.18	18.18	1.43	15.140	15.740	3	3	101.50	2192	3650	7400	Nil	Thathaneri
18	ukudi	Ettayapuram	Arunachalapuram	70.82	15.62	2	39.35	39.35	0.51	25.900	26.500	2	1	62.00	2505	2200	-		Vaippar river
19	Thoothukudi		Nambipuram	299.15	99.49	2	44.21	44.21	1.87	37.745	38.345	6	1	22.40	1835	4000	5200	-	Vaippar river
20		Et	Sindalakarai	102.38	25.30	2	37.30	37.30	0.55	104.70	105.61	3	1	83.50	2960	1800	-	-	T.Pudupatti

C) SUPPLY CHANNELS HAVING DIRECT AYACUT VAIPPAR MAIN RIVER – SUB BASIN

SI. No.	Name of supply channel	Start Point		End Point		Length in metres	Bed width	Bed slope	Side slope	MFD	Depth of flow	Remarks
		Location	Sill level	Location	Sill level							
						NIL						



1.4.Participatory Irrigation Management (PIM) Under IAM WARM Project in VAIPPAR MAIN RIVER Sub basin

The Sub-Basin: This is one of the Thirteen sub-basins of the Vaippar River Basin. Totally 22 irrigation tanks are under the control of Water Resources Department (WRD) in this sub-basin. The list of Tanks covered with more details are furnished in the Annexure-1. These 22 tanks are located within the sub-basin's hydraulic boundary spread over 24 villages of Sattur, Sivakasi Taluks in Virudhunagar District and Ettayapuram and Vilathikulam Taluks of Thoothukudi District. The total Command area under these 22 tanks works out to 2832.82 Ha. (Annexure 1)

2. Command Area:

i) Under system tanks(2 tanks) :143.28 Ha ii) Under Non-system tanks (20 tanks) : 2689.54 Ha

Total (22 Tanks) 2832.82 Ha

3. An assessment of number of WUAs

i)	Associations already formed under WRCP	Nil		
ii)	Associations proposed to be formed under IAMWARM Project covering 22	19 Nos.		
	tanks	(2832.82 Ha)		
iii)	The total command area covered	2832.82 Ha		

4. An account of "Awareness creation" among the farming community:

Activities undertaken and "Walkthrough Surveys" carried out:

- i) There are 22 tanks in the sub-basin spread over 24 village, as detailed out in Annexure 01. All these villages were visited by the WRO officials and awareness about various activities, contemplated under IAMWARM project has been created.
- ii) Details of villages covered, walkthrough surveys conducted, farmers attended, and list of works suggested by the farmers, list of works analysed and finalized by WRO officials, are all furnished in the Annexure 02 and Annexure 03.

5. Schedule for completion of delineation and preparation for WUA documents, comprising of:

- i) Form I: Details to be notified by District Collectors (End of March 09)
- ii) Form II: WUA document to be notified by District Collectors (End of April 09)
- iii) Completion of preparatory works for the conduct of Elections for WUAs (End of May 09)

6. Schedule for Conduct of Elections in the sub-basin for forming Management Committees (End of July 2009)

7. Support Organisations (SOs):

- i) Initiating and completing the process of publishing EOI to hire Support Organisation at Sub-basin level (End of Feb 2009)
- ii) Short listing and providing Request for Proposals (RFPs) to all the short listed agencies and obtaining Technical and Cost Proposals (Middle of April, 2009)
- iii) Selection and deployment of Support Organisation to the sub-basin (End of May, 2009)

8. Appointment and the Role of Competent Authorities:

- i) Section 26 of the Tamil Nadu Farmer's Management of Irrigation Systems (TNFMIS) Act provides for the appointment of "Competent Authorities" to assist the respective farmers organizations (WUA, Distributory Committee and Project Committee), in the Implementation and execution of all decisions taken by such farmers organization. Similarly, every farmer's organization shall extend such cooperation or assistance, as may be required by the Competent Authority, for
- ii) carrying out all the tasks related to implementation of TNFMIS Act.
- iii) Appointment of Competent Authorities for the WUAs proposed to be formed under IAMWARM project is based on the "WRO Section officer wise" distribution as indicated below.

Name of the WRO Sub Divisional Officers working in the Vaippar Main River Sub Basin

Virudhunagar District

Er.R.SORNAKUMAR, B.E. Assistant Executive Engineer, WRD., Vaippar Basin Sub Division, Virudhunagar

Thoothukudi District

Er..P.RAJENDRAN, B.E. Assistant Executive Engineer, WRD., , Vaippar Basin Sub Division, Vilathikulam.

List of Competent Authorities:

a.	Section Officer, WRD,	WUAs 1
	Vaippar Basin Section,	
	Sivakasi	
b	Section Officer, WRD,	WUAs 2,3,4, 5,6
	Vaippar Basin Section,	
	Sattur	
C.	Section Officer, WRD,	WUAs
	Vaippar Basin Section,	7,8,9,14,15,16
	Ettayapuram	
d.	Section Officer, WRD,	WUA -
	Vaippar Basin Section,	10,11,12,13
	Vilathikulam	
e.	Section Officer, WRD,	WUAs 17
	Vaippar Basin Section,	
	Pudur	

9. Involvement of farmers in the preparation "Scheme Modernisation Plans".

- i) Based on the outcome of the "Awareness Creation Programme" and Walkthrough survey carried out with the involvement of farmers, a list of tasks proposed to be taken up for "Modernisation" under IAMWARM project was discussed with Nos of farmers from 24 villages. The final list of tasks was also prepared and exhibited in the Notice Board of the Village Administrative Officers Office and Panchayat Office. These details were also discussed with the farmers and the tasks to be taken up under scheme modernisation finalized on
- ii) During the meeting, the farmers present were also informed that soon after finalization of contract for carrying out "Modernization of Irrigation Systems" a 'Notice Board' with the details about the nature of works, its cost, period of contract and Name of the contractor will all be fixed at the site of the work, as well as in the Panchayat Office of the Villages concerned for information of the farmers. They have also been informed that they are free to supervise the work by the contractor and any lapse in the quality of work may be reported to the field officers of WRO, as well as the Executive Engineer of WRO, who has been designated as the Nodal Officer for the sub-basin concerned.
- iii) The field officers of WRO are all aware of the problems in handing over the operation and maintenance responsibilities to the farmers concerned, if the tasks as desired by the farmers in the command area are not included in the

- modernization of the system and also in case, some of the tasks already included and planned are not implemented due to some reasons or other.
- iv) The WRO officers were also informed that they are personally responsible for handing over the irrigation systems after completing the tasks related to modernization of Irrigation systems, under IAMWARM Project.

10. Current status of Recovery of water charges :

- i) An enquiry conducted with the 'Village Administrative Officers' (VAOs) of randomly selected villages (10 numbers out of 24 villages) located with in the sub-basin the normal water charges recovery as informed by the VAO, works out to 50-60% only, about the expected percentage of 80-90%.
- ii) With the proposal to form new WUAs under IAMWARM in 'Vaippar Main River sub-basin', the Managing Committee will be trained to take up the responsibility of improving the Water charges recovery percentage. These will be followed up, after completing the modernization tasks and handing over of the O & M responsibilities to WUAs.

11. "Capacity Building" of the WUA farmers:

- i) The "Support Organisation Group" will prepare "Training Modules" required for building the capacity of the WUA farmers, based on a "Training Needs" Analysis. They will also organize various "Capacity building" programmes at suitable locations within the sub-basin command area, to benefit the farmers of the WUAs in the sub-basin.
- ii) The "Support Organisation" will also arrange for organizing the "Study Tours" both within and outside the state to enhance their knowledge and experiences which will help them to improve the crop productivity and there by the farmer's income.
- iii) The support organisation will also conduct necessary "awareness programme" and impart training to educate the farmers of the WUAs in all aspects of the TNFMIS Act, TNFMS Rules and Election procedures for constituting the "Managing Committees" of the WUAs.
- **12.** The "Competent Authorities" appointed for the sub-basin will also be trained to effectively to interact with WUA farmers and maintain good report and relationship with the farming community in the sub-basin.

Annexure – 1
An Assessment of Command Area and WUAs under the control of WRD in VAIPPAR MAIN RIVER Sub-basin

SI. No	Name of Irrigation System and Tanks	Command area in (ha)	Location of the Command Area			Comr unde	Coverage of Command Area under different projects (ha)		Status of Formation of WUAs in the sub-basin	
			Village	Taluk	District	WRCP and others	IAMWARM	Formed under WRCP (Code)	To be formed under IAMWARM (Code)	
1	2	3	4	5	6	7	8	9	10	
	Rain Fed Tanks									
1	Vembakkottai Tank	83.77	Vembakkottai	Sivakasi		Nil	83.77	Nil	VAI - VNR 1	
2.	Pandiyan Tank	49.35	Vijayakarisalkulam	Sivakasi		Nil	49.35	Nil	VAI - VNR 2	
3.	Alagapuri Tank	47.79	Sankaranatham	Sivakasi		Nil	47.79	Nil	VAI - VNR 3	
4.	O.Mettupatti Tank	55.27	O.Mettupatti	Sattur		Nil	55.27	Nil	VAI - VNR 4	
5.	Pethureddipatti Tank	47.76	Pethureddipatti	Sattur		Nil	47.76	Nil	1	
6.	Subramaniyapuram New Tank	44.15	Mulliseval	Sattur		Nil	44.15	Nil	VAI – VNR -5	
7	Ayyampatti Tank	137.70	Ayyampatti	Sattur	Virudhunagar	Nil	137.70		VAI – VNR -6	
8		46.14			— Japan	Nil	46.14		VAI –VNR -7	
	Mudithalai Tank		M.Nagalapuram	Sattur	Viru					
9	Nenmeni Tank	169.70	Nenmeni	Sattur		Nil	169.70	Nil	-	
10	Kollapatti Big Tank	239.23	Periyakollapatti	Sattur		Nil	239.23		VAI –VNR 8	

SI.	Name of Irrigation System	Command area in	Location of t	the Command Area		Comn unde	Coverage of Command Area under different projects (ha) Status of Formation of WUAs in the sub-basin		
No	and Tanks	(ha)	Village	Taluk	District	WRCP and others	IAMWARM	Formed under WRCP (Code)	To be formed under IAMWARM (Code)
1	2	3	4	5	6	7	8	9	10
11	Padanthapuli	53.90	Padanthapuli	Ettayapuram		Nil	53.90	Nil	VAI –THOO 9
12	T.Pudupatti	445.15	T.Pudupatti	Ettayapuram		Nil	445.15	Nil	VAI –THOO -10
13	Arunkulam	48.16	Arunkulam	Vilathikulam		Nil	48.16	Nil	VAI –THOO- 11
14	Melmandai	194.25	Melmandai	Vilathikulam		Nil	194.25	Nil	VAI –THOO -12
15	Thathaneri	404.68	Thathaneri	Vilathikulam		Nil	404.68	Nil	VAI –THOO -13
16	M.Jegaveerapuram	67.23	Meenakshipuram	Vilathikulam		Nil	67.23	Nil	VAI –THOO -14
17	Vilathikulam	82.96	Vilathikulam	Vilathikulam		Nil	82.96	Nil	VAI –THOO -15
18	Arunachalapuram	70.82	Arunachalapuram	Ettayapuram		Nil	70.82	Nil	VAI –THOO -16
19	Nambipuram	299.15	Nambipuram	Ettayapuram		Nil	299.15	Nil	VAI –THOO -17
20	Sindalakkarai	192.38	Sindalakkarai	Ettayapuram		Nil	102.38	Nil	VAI –THOO -18

SI.			Location of the	Location of the Command Area			erage of nand Area r different ects (ha	rmation of WUAs in sub-basin	
			Village	Taluk	District	WRCP and others	IAMWARM	Formed under WRCP (Code)	To be formed under IAMWARM (Code)
1	2	3	4	5	6	7	8	9	10
21	Keelanattukurichi	121.43	Keelanattukurichi	Ettayapuram		Nil	121.43	Nil	VAI –THOO -19
22	Vadamalapuram	21.85	Ayanvadamalapuram	Ettayapuram		Nil	21.85	Nil	

ABSTRACT

1. Command Area already covered under WRCP and other projects / schemes. : Nil

2. Command Area Proposed to be covered under IAMWARM project (Grand total of Column-8)
 3. Total Command area controlled by WRO PWD in the sub basin (Sl.No 1+2 as above)
 2832.82 Ha

4. Total No. of WUAs already formed under WRCP : Nil

5. Total No. of WUAs proposed to be formed under IAMWARM : 19 Nos

Total No. of WUAs that will cover the entire sub-basin : 19Nos

Annexure – 2
Details of "Awareness Creation Activities and Walk-through Surveys".

SI. No	Date of Visit	Names of the Villages Visited	Awareness Programme (No. of farmers attended)	Walk-Through Survey (No. of farmers Participated)	Remarks
1.	29.01.09	Vembakkottai Tank		6	
2.	29.01.09	Pandiyan Tank		10	
3.	29.01.09	Alagapuri Tank		4	
4.	30.12.08	O.Mettupatti Tank		5	
5.	30.12.08	Pethureddipatti Tank		11	
6.	30.12.08	Subramaniyapuram New Tank		6	
7	30.12.08	Ayyampatti Tank		8	
8	30.12.08	Mudithalai Tank		7	
9	30.12.08	Kollapatti Big Tank		8	
	10.02.09			25	
10	30.12.08	Nenmeni Tank		11	
	10.02.09			28	
11	02.12.08	Padanthapuli		4	
12	02.12.08	T.Pudupatti		5	
13	02.12.08	Arunkulam		20	
14	03.12.08	Melmandai		12	
15	03.12.08	Thathaneri		6	
16	03.12.08	M.Jegaveerapuram		2	
17	03.12.08	Vilathikulam		6	
18	04.12.08	Arunachalapuram		15	
19	04.12.08	Nambipuram		6	
20	04.12.08	Sindalakarai	48	12	
21	04.12.08	Keelanattukurichi		10	
22	04.12.08	Vadamalapuram		15	

ANNEXURE – 03 Details of Modernisation works as suggested by the Farmers and as finalized by the officials of WRO

SI			Out come of walk through	gh survey and discussions with farmers
No	Date of visit	Name of the villages visited	Works suggested by the farmers	Works finalized by WRO Officials
1	29.1.2009	Vembakkottai Tank	Bund strengthening Sluice repairs & Lining of field channel Weir repair	Standardisation of bund for the entire length of 4420m Repairs to sluices Repairs to weir apron and body wall Supply channel sand vent Repairs and repairs to head sluice.
2	29.1.2009	Pandian tank	Bund strengthening Sluice repairs & Lining of field channel Weir repair	Standardisation of bund for the length of 2310m Repairs to sluices & sand vent Repairs to weir apron and body wall Desilting the supply channel for a length of 850 m
3	29.1.2009	Alagapuri tank	Sluice repairs & Lining of field channel Weir repair	Raising the top bund level 1463m Repairs to sluices Repairs to weir apron and body wall
4	30.12.2008	O.Mettupatti tank	Bund strengthening Sluice repairs Weir repair Water out flanks in supply channel and enters into fields	Standardisation of bund for the entire length of 1650m Repairs to Sluice 1 & 2 Repairs to weir apron and body wall
5	30.12.2008	Pethureddiapatti tank	Bund strengthening Sluice reconstruction & Lining of field channel Weir repair	Standardisation of bund for the entire length of 1000m Repairs to sluices 1&2 Repairs to weir apron and body wall
6	30.12.2008	Subramaniyapuram tank	Bund strengthening Sluice reconstruction & Lining of field channel Weir repair	Standardisation of bund for the entire length of 1650 m Repairs to sluices 1 & 2 Repairs to weir apron and body wall
7	30.12.2008	Ayyampatti tank	Sluice reconstruction Weir repair Lining of field channel	Standardisation of bund for the length of 900M. Repairs to sluices, Repairs to weir second apron and & wings and return walls &

				Repairs to SG shutters
8	30.12.2008	Mudithalai tank	Bund strengthening Sluice repairs & Lining of field channel Weir repair	Standardisation of bund for the entire length of 3100m Repairs of sluice 1 Repairs to weir apron and body wall
9	30.12.2008 10.02.2009	Periyakollapatti tank	Bund strengthening Sluice repairs & Lining of field channel Weir repair	Standardisation of bund for the entire length of 4560m Repairs to sluices 1 & 2 Repairs to weir apron and body Wall
10	30.12.2008 10.02.2009	Nenmeni tank	Bund strengthening Sluice repairs & Lining of field channel Weir repair	Standardisation of bund for the entire length of 5500m Repairs to sluice Repairs to weir apron and body wall
11	2.12.2008	Padanthapuli tank	1) To desilt the water spread area. 2) To avoid leakage in weir and sluice. 3) To provide sand vent to avoid further silt deposition. 4) To clear the jungle inside the water spread area and bund and strengthen the bund	Standardisation of bund for the length of 1180m Repairs to sluice and fixing S.G. Plug shutter to arrest leakages Repairs to weir apron and body wall
12	2.12.2008	T.Pudupatti tank	1) To desilt the water spread area. 2) To avoid leakage in weir and sluice. 3) To provide sand vent to avoid further silt deposition. 4) To clear the jungle inside the water spread area and bund and strengthen the bund	Standardisation of bund for the length of 2250m Repairs to sluice and fixing S.G. Plug shutter to arrest leakages Repairs to weir apron and body wall
13	2.12.2008	Arunkulam tank	 To desilt the water spread area. To avoid leakage in weir. To clear the jungle inside the water spread area and bund and strengthen the 	Standardisation of bund for the length of 1500m Repairs to weir apron and body wall .

			bund	
14	3.12.2008	Melmandai tank	1) To desilt the water spread area. 2) To avoid leakage in weir and sluice. 3) To clear the jungle inside the water spread area and bund and strengthen the bund	Standardisation of bund for the length of 8168m Repairs to sluice and fixing S.G. Plug shutter to arrest leakages Repairs to weir apron and body wall
15	3.12.2008	Thathaneri tank	1) To desilt the water spread area. 2) To avoid leakage in weir and sluice. 3) To clear the jungle inside the water spread area and bund and strengthen the bund	Standardisation of bund for the length of 5883m Repairs to sluice. Repairs to weir apron and body wall
16	3.12.2008	M.Jegaveerapuram tank	1) To desilt the water spread area. 2) To avoid leakage in weir and sluice. 3) To clear the jungle inside the water spread area and bund and strengthen the bund	Standardisation of bund for the length of 2150m Repairs to sluice and fixing S.G. Plug shutter to arrest leakages Repairs to weir apron and body wall
17	3.12.2008	Vilathikulam tank	1) To desilt the water spread area. 2) To avoid leakage in weir and sluice. 3) To clear the jungle inside the water spread area and bund and strengthen the bund	Standardisation of bund for the length of 2650m Repairs to head sluice Repairs to weir apron and body wall
18	4.12.2008	Arunachalapuram tank	1) To desilt the water spread area. 2) To avoid leakage in weir and sluice. 3) To clear the jungle inside the water spread area and bund and strengthen the bund	Standardisation of bund for the length of 2200m Repairs to sluice and fixing S.G. Plug shutter to arrest leakages Repairs to weir apron and body wall

19	4.12.2008	Nambipuram tank	1) To desilt the water spread area. 2) To avoid leakage in weir and sluice. 3) To clear the jungle inside the water spread area and bund and strengthen the bund	Standardisation of bund for the length of 4000m Repairs to sluice and fixing S.G. Plug shutter to arrest leakages Repairs to weir apron and body wall
20	4.12.2008	Sindalakarai tank	1) To desilt the water spread area. 2) To avoid leakage in weir and sluice. 3) To clear the jungle inside the water spread area and bund and strengthen the bund	Strengthening of the tank bund Repairs to sluices. Repairs to weir apron and body wall
21	4.12.2008	Keelanattukurichi tank	1) To desilt the water spread area. 2) To avoid leakage in weir and sluice. 3) To clear the jungle inside the water spread area and bund and strengthen the bund	Standardisation of bund for the length of 3400m Repairs to sluice and fixing S.G. Plug shutter to arrest leakages Repairs to weir apron and body wall
22	4.12.2008	Ayan vadamalapuram tank	1) To desilt the water spread area. 2) To avoid leakage in weir and sluice. 3) To clear the jungle inside the water spread area and bund and strengthen the bund	Standardisation of bund for the length of 1150m Repairs to sluice and fixing S.G. Plug shutter to arrest leakages Repairs to weir apron and body wall

DETAILS OF WUAS PROPOSED IN VAIPPAR MAIN RIVER SUB BASIN.

SI.No	WUA No.	Name of Tank	Name of Villages	Name of WUA	Ayacut in Ha
1	I	Vembakkottai Tank	Vembakkottai	Vembakkottai Tank Water Users Association.	83.77
2		Pandiyan Tank	Vijayakarisalkulam	PandiyanTank Water Users Association.	49.35
3	II	Alagapuri Tank	Sankaranatham	Alagapuri Tank Water Users Association.	47.79
4	III	O.Mettupatti Tank	O.Mettupatti	O.Mettupatti Tank and Pelthurediapatti tank Water Users	103.03
5		Pelthurediapatti Tank	Pelthurediapatti	Association	
6	IV	Subramaniyapuram New Tank	Mulliseval	Subramaniyapuram tank Water Users Association	44.15
7		Ayyampatti Tank	Ayyampatti	Ayyampatti Tank Water Users Association	137.70
8	V	Kollapatti Tank	Periyakollapatti	Kollapatti Tank Water Users Association.	239.23
9	VI	Nenmeni Tank	Nenmeni	Nenmeni Tank and Mudithalai Tank	215.84
10		Mudithalai Tank	N.Nagalapuram	Water Users Association	
11	VII	Padarndapuli Tank	Padarndapuli	Padarndapuli Tank Water Users Association	53.90
12	VIII	T.Pudupatti Tank	T.Pudupatti	T.Pudupatti Tank Water Users Association	445.15
13	IX	Arunkulam Tank	Arunkulam	Arunkulam Tank Water Users Association	48.16
14	Х	Melmandai Tank	Melmandai	MelmandaiTank Water Users Association	194.25

15	XI	Thathaneri Tank	Thathaneri	Thathaneri Tank Water Users Association	404.68
16	XII	M.Jegaveerapuram Tank	Meenachipuram	M.Jegaveerapuram Tank Water Users Association	67.23
17	XIII	Vilathikulam Tank	Vilathikulam	Vilathikulam Tank Water Users Association	82.96
18	XIV	Arunachalapuram Tank	Arunachalapuram	Arunchalapuram Tank Water Users Association	70.82
19	XV	Nambipuram Tank	Nambipuram	Nambipuram Tank Water Users Association	299.15
20	XVI	Sindalakarai Tank	Sindalakarai	Sindalakarai Tank Water Users Association	102.38
21	XVII	Keelnattukurichi Tank	Keelnattukurichi	Keelnattukurichi Tank and Vadamalapuram Tank Water Users	143.28
22		Vadamalapuram Tank	Ayanvadamalapuram	Association	

PARTICULARS OF WALK THROUGH SURVEY

SI No	Date of walk through survey	Location	Name of the depart ment	Farmers request	Technical solution	Proposal made
1	30.12.2008	O.Mettupatti Tank	WRD	Bund strengthening Sluice repairs Weir repair Water out flanks in supply channel and enters into fields	Strengthening of the tank bund Repairs to sluice and fixing S.G. plug shutter to arrest leakages Repairs to weir apron and body wall	Standardisation of bund for the entire length of 1650m Repairs to Sluice 1 & 2 Repairs to weir apron and body wall
2	30.12.2008	Pethureddipatti Tank	WRD	Bund strengthening Sluice reconstruction & Lining of field channel Weir repair	Strengthening of the tank bund and construction of retaining wall in weaker portion Repairs to sluice and fixing S.G. plug shutter to arrest leakages Repairs to weir apron and body wall	Standardisation of bund for the entire length of 1000m Repairs to sluices 1&2 Repairs to weir apron and body wall
3	30.12.2008	Subramaniyapuram New Tank	WRD	Bund strengthening Sluice reconstruction & Lining of field channel Weir repair	Strengthening of the tank bund and construction of retaining wall in weaker portion Repairs to sluice and fixing S.G. plug shutter to arrest leakages Repairs to weir apron and body wall	Standardisation of bund for the entire length of 1650 m Repairs to sluices 1 & 2 Repairs to weir apron and body wall

1	2	3		4	5	6
4	30.12.2008	Ayyampatti Tank	WRD	Sluice reconstruction Weir repair Lining of field channel	Strengthening of the tank bund. Repairs to sluice and fixing S.G. plug shutter to arrest leakages Repairs to weir apron and body wall	Standardisation of bund for the length of 900M. Repairs to sluices, Repairs to weir second apron and & wings and return walls & Repairs to SG shutters
5	30.12.2008	Mudithalai Tank	WRD	Bund strengthening Sluice repairs & Lining of field channel Weir repair	Strengthening of the tank bund Repairs to sluices and fixing S.G. plug shutter to arrest leakages Repairs to weir apron and body wall	Standardisation of bund for the entire length of 3100m Repairs of sluice 1 Repairs to weir apron and body wall
6	30.12.2008	Kollapatti Big Tank	WRD	Bund strengthening Sluice repairs & Lining of field channel Weir repair	Strengthening of the tank bund Repairs to sluices 1 & 2 Repairs to weir apron and body wall	Standardisation of bund for the entire length of 4560m Repairs to sluices 1 & 2 Repairs to weir apron and body wall


7	30.12.2008	Nenmeni Tank	WRD	Bund strengthening Sluice repairs & Lining of field channel Weir repair	Strengthening of the tank bund Repairs to sluices and fixing S.G. plug shutter to arrest leakages Repairs to weir apron and body wall	Standardisation of bund for the entire length of 5500m Repairs to sluice Repairs to weir apron and body wall
8	02.01.2009	Alagapuri Tank	WRD	Sluice repairs & Lining of field channel Weir repair	Strengthening of the tank bund for raising the top bund level Repairs to sluices and fixing S.G. plug shutter to arrest leakages Repairs to weir apron and body wall	Raising the top bund level 1463m Repairs to sluices Repairs to weir apron and body wall
9	02.01.2009	VembakkottaiTank	WRD	Bund strengthening Sluice repairs & Lining of field channel Weir repair	Strengthening of the tank bund Repairs to sluices and fixing S.G. plug shutter to arrest leakages Repairs to weir apron and body wall sand vent Standardisation of bund for the entire length of 3100m Supply channel sand vent Repairs and repairs to head sluice	Standardisation of bund for the entire length of 4420m Repairs to sluices Repairs to weir apron and body wall Supply channel sand vent Repairs and repairs to head sluice

10	2.01.2009	Pandiyan Tank	k WRD Bund strengthening Sluice repairs & Lining of field channel Weir repair		Strengthening of the tank bund Repairs to sluices and fixing S.G. plug shutter to arrest leakages Reconstruction of sand vent Repairs to weir apron and body wall Desilting the supply channel	Standardisation of bund for the length of 2310m Repairs to sluices Repairs to sand vent Repairs to weir apron and body wall Desilting the supply channel for a length of 850 m		
11	2.12.2008	Padarnthapuli	WRD	1) To desilt the water spread area. 2) To avoid leakage in weir and sluice. 3) To provide sand vent to avoid further silt deposition. 4) To clear the jungle inside the water spread area and bund and strengthen the bund	Strengthening of the tank bund Repairs to sluice and fixing S.G. Plug shutter to arrest leakages. Repairs to weir apron and body wall	Standardisation of bund for the length of 1180m Repairs to sluice and fixing S.G. Plug shutter to arrest leakages Repairs to weir apron and body wall		

12	2.12.2008	T.Pudupatti	WRD	 To desilt the water spread area. To avoid leakage in weir and sluice. To provide sand vent to avoid further silt deposition. To clear the jungle inside the water spread area and bund and strengthen the bund 	Strengthening of the tank bund Repairs to sluice and fixing S.G. Plug shutter to arrest leakages Repairs to weir apron and body wall	Standardisation of bund for the length of 2250m Repairs to sluice and fixing S.G. Plug shutter to arrest leakages Repairs to weir apron and body wall
13	2.12.2008	Arunkulam	WRD	 To desilt the water spread area. To avoid leakage in weir. To clear the jungle inside the water spread area and bund and strengthen the bund 	Strengthening of the tank bund Repairs to weir apron and body wall	Standardisation of bund for the length of 1500m Repairs to weir apron and body wall
14	3.12.2008	Melmandai	WRD	 To desilt the water spread area. To avoid leakage in weir and sluice. To clear the jungle inside the water spread area and bund and strengthen the bund 	Strengthening of the tank bund Repairs to sluice and fixing S.G. Plug shutter to arrest leakages Repairs to weir apron and body wall	Standardisation of bund for the length of 8168m Repairs to sluice and fixing S.G. Plug shutter to arrest leakages Repairs to weir apron and body wall
15	3.12.2008	Thathaneri	WRD	 To desilt the water spread area. To avoid leakage in weir and sluice. To clear the jungle inside the water spread area and bund and strengthen the bund 	Strengthening of the tank bund Repairs to sluice Repairs to weir apron and body wall	Standardisation of bund for the length of 5883m Repairs to sluice . Repairs to weir apron and body wall

16	3.12.2008	M.Jegaveerapuram	WRD	 To desilt the water spread area. To avoid leakage in weir and sluice. To clear the jungle inside the water spread area and bund and strengthen the bund 	Strengthening of the tank bund Repairs to sluice and fixing S.G. Plug shutter to arrest leakages Repairs to weir apron and body wall	Standardisation of bund for the length of 2150m Repairs to sluice and fixing S.G. Plug shutter to arrest leakages Repairs to weir apron and body wall
17	3.12.2008	Vilathikulam	WRD	 To desilt the water spread area. To avoid leakage in weir and sluice. To clear the jungle inside the water spread area and bund and strengthen the bund 	Strengthening of the tank bund Repairs to Head sluice. Repairs to weir apron and body wall	Standardisation of bund for the length of 2650m Repairs to head sluice Repairs to weir apron and body wall
18	4.12.2008	Arunachalapuram	WRD	 To desilt the water spread area. To avoid leakage in weir and sluice. To clear the jungle inside the water spread area and bund and strengthen the bund 	Strengthening of the tank bund Repairs to sluice and fixing S.G. Plug shutter to arrest leakages Repairs to weir apron and body wall	Standardisation of bund for the length of 2200m Repairs to sluice and fixing S.G. Plug shutter to arrest leakages Repairs to weir apron and body wall
19	4.12.2008	Keelanattukurichi	WRD	 To desilt the water spread area. To avoid leakage in weir and sluice. To clear the jungle inside the water spread area and bund and strengthen the bund 	Strengthening of the tank bund Repairs to sluice and fixing S.G. Plug shutter to arrest leakages Repairs to weir apron and body wall	Standardisation of bund for the length of 3400m Repairs to sluice and fixing S.G. Plug shutter to arrest leakages Repairs to weir apron and body wall

20	4.12.2008	Vadamalapuram	WRD	 To desilt the water spread area. To avoid leakage in weir and sluice. To clear the jungle inside the water spread area and bund and strengthen the bund 	Strengthening of the tank bund Repairs to sluice and fixing S.G. Plug shutter to arrest leakages Repairs to weir apron and body wall	Standardisation of bund for the length of 1150m Repairs to sluice and fixing S.G. Plug shutter to arrest leakages Repairs to weir apron and body wall
21	4.12.2008	Nambipuram	WRD	 To desilt the water spread area. To avoid leakage in weir and sluice. To clear the jungle inside the water spread area and bund and strengthen the bund 	Strengthening of the tank bund Repairs to sluice and fixing S.G. Plug shutter to arrest leakages Repairs to weir apron and body wall	Standardisation of bund for the length of 4000m Repairs to sluice and fixing S.G. Plug shutter to arrest leakages Repairs to weir apron and body wall
22	4.12.2008	Sindalakkarai	WRD	 To desilt the water spread area. To avoid leakage in weir and sluice. To clear the jungle inside the water spread area and bund and strengthen the bund 	Strengthening of the tank bund Repairs to sluices. Repairs to weir apron and body wall	Standardisation of bund for the length of 1800m Repairs to sluices . Repairs to weir apron and body wall



1.5.1 LIST OF ANICUTS

Sl. No	Anicuts	Village	Block	Taluk	District	Direct Ayacut Area in Ha	Capacity
1	Sankaranatham	Sankaranatham	Sattur	Sattur	Virudhunagar	Nil	Nil
2	Nenmeni	Periya Kollapatti.	Sattur	Sattur	Virudhunagar	Nil	Nil
3	Athangarai	Athangarai	Vilathikulam	Vilathikulam	Thoothukudi	Nil	Nil
4	Nalli Uppodai	Tholmalaipatti	Pudur	Pudur	Thoothukudi	Nil	Nil

1.5.2.List of system tank

SI.No	Name of Tank	Village	Block	Taluk	District	Direct Ayacut Area in 'Ha'	Capacity in m.Cft
1	Keelanattukurichi	Keelanattukurichi	Pudur	Ettayapuram	Thoothukudi	121.43	23.38
2	Vadamalapuram	alapuram Ayanvadamalapuram		Pudur Ettayapuram		21.85	4.70
					Total	143.28	

1.5.3.List of Non--system tank

SI.No	Name of Tank	Village	Block	Taluk	District	Ayacut(in Ha)	Capacity in M.Cft
1	Vembakkottai Tank	Vembakkottai	Vembakkottai	Sivakasi	Virudhunagar	83.77	30.90
2	Pandiyan Tank	Vijayakarisalkulam	Vembakkottai	Sivakasi	"	49.35	44.55
3	Alagapuri Tank	ank Sankaranatham Satt		Sivakasi	"	47.79	14.00
4	O.Mettupatti Tank	O.Mettupatti	Sattur	Sattur	"	55.27	6.37
5	Pelthurediapatti Tank	Pelthureddiapatti	Sattur	Sattur	"	47.76	3.93
6	Sabramaniyapuram New Tank	Mulliseval	Sattur	Sattur	"	44.15	4.54
7	Ayyampatti Tank	Ayyampatti	Sattur	Sattur	"	137.70	29.00
8	Mudithalai Tank	M.Nagalapuram	Sattur	Sattur	"	46.14	35.40
9	Kollapatti Big Tank	Periyakollapatti	Sattur	Sattur	"	239.23	97.80
10	Nenmeni Tank			Sattur	II .	169.70	109.80
11	Padarndapuli			Ettayapuram	Thoothukudi	53.90	16.43
12	T.Pudupatti	T.Pudupatti	Vilathikulam	VilathikulamEttayapuramVilathikulamVilathikulam		445.15	57.32
13	Arunkulam	Arunkulam	Vilathikulam			48.16	17.60
14	Melmandai	Melmandai	Vilathikulam	/ilathikulam Vilathikulam		194.25	30.58
15	Thathaneri	Thathaneri	Vilathikulam	Vilathikulam	Thoothukudi	404.68	79.39
16	M.Jegaveerapuram	Meenachipuram	Vilathikulam	Vilathikulam	Thoothukudi	67.23	16.60
17	Vilathikulam	Vilathikulam	Vilathikulam	Vilathikulam	Thoothukudi	82.96	24.58
18	Arunachalapuram	Arunachalapuram	Pudur	Ettayapuram	Thoothukudi	70.82	15.62
19	Nambipuram	Nambipuram	Pudur	Ettayapuram	Thoothukudi	299.15	99.49
20	Sindalakarai	Sindalakarai	Kovilpatti	Ettayapuram	Thoothukudi	102.38	25.30
					Total	2689.54	

List of Supply Channel

SI. No	Name of Supply Channel	Village	Block	Taluk	District	Ayacut in Ha	Capacity in cusecs	
1	Thathaneri tank supply channel	Thathaneri	Vilathikulam	Vilathikulam	i .	404.68	250	
2	Melmandai tank supply channel	Melmandai	Vilathikulam	Vilathikulam	Thuthukudi	194.25	250	
3	Nambipuram tank supply channel	Nambipuram	Pudur	Ettayapuram	F	299.15	200	

List of tanks/Anicuts executed under various schemes (Viz, Part II Scheme, NABARD, WRCP I etc.,) since 2003.

SI.No.	Name of Anicut / Tank	Ayacut in Ha Scheme in which executed		Amount in Lakhs	Details of components executed	Remarks
1	Kollapatti big Tank	oig Tank 239.23 NABARD RIDF IX		38.66	Reconstruction of sluices 5nos, Bund standardisation 4650m, and weir repair 20m	Work completed on 3/2008
2	Ayyampatti Tank	137.70	Desilting Two Tanks in MLA constituency	10.00	Bund standardisation 2500m, and weir repair.	Work completed on 9/2008
3	Sindalakarai Tank	102.38.	NABARD RIDF IX	30.24	Field Channels lining 1000m, Bund standardisation 1800m, Desilting Supply channel 2000m & Sluice improvements.	Work completed on 3/2006
4	Arunkulam Tank	48.16.	NABARD RIDF X	12.02	Field channels lining 550m, Sluice improvements & Thrashing floor	Work completed on 4/2007
5	Vilathikulam Tank	82.96.	NABARD RIDF X	20.74	Field Channels lining 950m.	Work completed on 4/2007
6	Thathaneri Tank	404.68	Desilting Two Tanks in MLA constituency	10.00	Bund standardisation 1050m , Desilting Supply channel 660m and Field channels lining 75m.	Work completed on 9/2008
		1015.11				

List of tanks/Anicuts executed under various schemes (Viz, Part II Scheme, NABARD, WRCP I etc.,) since 2003.

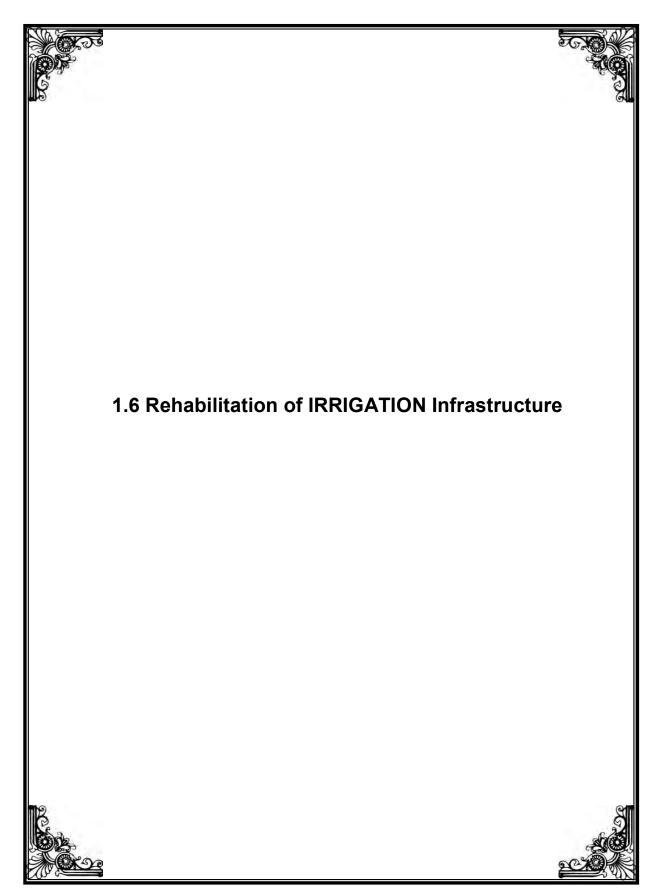
SL NO	NAME OF TANK	Details of components executed in various scheme since 2003	Works taken up under IAMWARM Project	REMARKS
1	kollapatti big tank	Reconstruction of sluices 5nos, Bund standardisation 4650m, and weir repair 20m	Raising the TBL of bund for the entire length of 4650m Repairs to weir, apron and body wall for remaining length of 90m.	
2	Ayyampatti tank	Bund standardisation 2500m, and weir repair.	Repairs to sluices . Repairs to weir second apron and & wings and return walls Repairs to SG shutters	
3	Sindalakarai Tank	Field Channels lining 1000m, Bund standardisation 1800m, Desilting Supply channel 2000m & Sluice improvements.	Raising the TBL of bund for the length of 1800m Repairs to sluices. Repairs to weir apron and body wall	
4	Arunkulam Tank	Field channels lining 550m, Sluice improvements & Tharshing floor	Standardisation of bund for the length of 1500m Repairs to weir apron and body wall	
5	Vilathikulam Tank	Field Channels lining 950m.	Standardisation of bund for the length of 2650m Repairs to head sluice Repairs to weir apron and body wall	
6	Thathaneri Tank	Bund standardisation 1050m , Desilting Supply channel 660m and Field channels lining 75m.	Raising the TBL of bund for the length of 5883m Repairs to sluice Repairs to weir apron and body wall	

ABSTRACT ON THE DETAILS OF IRRIGATION INFRASTRUCTURE AVAILABLE AND WORKS TAKEUP UNDER IAMWARM PROJECT

Name of Sub Basin: Vaippar Main River

	Name of Sub Basin. Valppar Main Mee												
0.			ANICUT			SYSTEM TAN	IK	N	ION- SYSTEM	TANK	ANY OTHER SUPPLY CHANNEL		REMARKS
SL.NO.	DETAILS	NOS	SUPPLY CHANNEL IN KM	DIRECT AYACUT	NOS	SUPPLY CHANNEL IN KM	AYACUT	NOS	SUPPLY CHANNEL IN KM	AYACUT HEC	LENGTH	DIRECT AYACUT	
1	Available Infrastructure in sub basin	4	-	-	2	-	143.28	20	28.41	2689.54	-	-	-
2	Infrastructure excluded in iamwarm project since works carried out under various schemes from 2000	-	-	-	-	-	-		2.66		-	-	-
3	Infrastructures that does not require any rehabilitation works	-	-	-	-	-	-	-	25.75	-	-	-	-
4	Works taken up in iamwarm project	4	-	-	2	-	143.28	20	NIL	2689.54	-	-	Component of works that are not taken up in various schemes alone proposed in IAMWARM Project for 6 tanks.

- 1. Certified that the Panchayat Union Tanks are not considered in this project.
- 2. Certified that the components of the works in the tanks which were executed under various schemes (Viz, WRCP I, NABARD, PART II schemes etc.,) since 2003 are not proposed in this project.



A. REHABILITATION OF IRRIGATION INFRASTRUCTURE OF THE SUB BASIN STRUCTURAL STATUS & DEFICIENIES IN THE SYSTEM:

Necessary walk through surveys in these tanks and its ayacut were performed with line departments on 2.12.2008, 3.12.2008,4.12.2008 28.12.2008, 29.1.2009,and10.2.2009. Based on the observations made, the following are the present structural condition of the Vaippar main river Sub -Basin system.

- This system is a good old system existing for more than 100 Years as such requires Rehabilitation.
- No scheme works were done during the Past years results non effective Irrigation systems.
- The damaged or dilapidated condition of the existing anicuts, diversion head works etc., and supply channels causes to poor standard of the entire conveyor system.
- This Vaippar main river Sub -Basin totally consists of Non system tanks and no reservoir in the sub basin area. Hence the sub basin requires restoration.

In order to improve the conveyance and Operational Efficiency proposed to improve and modernise the Irrigation Infrastructures in Vaippar main river Sub -Basin .

- Repairs to the damaged anicuts.
- Providing revetments and Retaining walls in selective locations of tanks and supply channels.
- Providing model sections to maintain the top of the bund, front and rear slopes of the tank bund.
- Providing steps in the tank bund for easy approach to the fields by the farmers wherever necessary.
- Restoring the capacity of the tanks, supply channels by desilting.
- Strengthening the bunds of the tanks and channels wherever necessary for effective storing of water and conveying it to the entire command area and also for conveying agricultural inputs to the field.
- Repairs to the damaged weirs
- Reconstruction of Collapsed Sluices.
- Repairs to the damaged Sluices.
- Providing S.G. Shutter / Plug arrangements to Sluices, Head sluices, Scour vents of weir etc..

 Removing, Repairing and refixing in position of the existing S.G. shuttering arrangements and providing locking arrangements etc.,

Out come of the Project:

- 1. Increase in conveyance efficiency by %
- 2. The present Gap area of 566.70 Ha is to be converted as a fully irrigated area.

The following irrigation infrastructures development works are proposed in the sub basin.

Rehabilitation works for 4 anicuts.

Rehabilitation works for 22 tanks.

Rehabilitation of Supply channels (Construction of Retaining wall)

	Bund					Sluice				We	air		ı	pairs to		opiy nnel	Meas Dev	uring	
		Ьu	IIu	 	I_ I	Siuice			_	7 7 7			-	ancut	Cila	IIIICI	Dev	l	Amount
SI.	Name of tank/ Anicut/		A 4	Total		۸ 4	Reco	۸	Reco	۸ ۱	Repa		NI.	A 4	DW	۸ ۱	Naa	۸	in lakhs
No	Reservoir	Length	Amt	nos	air	Amt	n	Amt	n	Amt	ir	Amt	No	Amt	RW	Amt	Nos	Amt	45.55
1	Vembakottai Tank	2310	0 15.97	3	0	2.12	2 0	10.19			0	5.02	0	0	0	0	2	0.34	15.55 18.57
2	Pandian Tank	2310	15.97	3	I	2.12	U				U		0	U	U	U	3	0.48	
3	Alagapuri Tank	0	0		0			2.73			1	5.58	0	0	0	0	1	0.16	
4	O.Mettupatti Tank	0	0	2	2	2.11	0	0			1	7.05	0	0	0	0	2	0.32	9.48
5	Pethureddipatti Tank	0	0	2	1	0.79	0	0			1	6.55	0	0	0	0	2	0.32	7.66
6	Subramaniyapuram	1650	9.16	2	2	2	0	0			1	6.66	0	0	0	0	2	0.32	18.14
7	Kollapatti Periyakulam Tank	0	0	5	2	2.6	0	0			1	15.9			0	0	5	0.82	19.32
8	Nenmeni tank	5500	30.33	5	0	0	5	17.44			1	7.94			0	0	5	0.82	56.53
9	Mudithalai Tank	3100	17.14	1	0	0	1	2.62			3	3.59	0	0	0	0	1	0.16	23.51
10	Ayyampatti Tank	0	0	4	4	8.3	0	0			1	4.93	0	0	0	0	4	0.68	13.91
	Sankaranatham anicut												1	44.49				0	44.49
	Nenmeni Anicut												1	19.37				0	19.37
	Package 1	12560	72.6	27	12	17.92	9	32.98			11	63.2	2	63.86	0	0	27	4.42	255.00
11	Arunachalapuram Tank	2200	11.8	2	2	4.65					1	8.02					2	0.66	25.13
12	Keelnattukurichi Tank	3400	26.03	3	-	2.33	1	4.29	1	10.80							2	0.66	44.11
13	Vadamalapuram tank	1150	5.61	1	1	2.33					1	4.01					1	0.33	12.28
14	Nambipuram Tank	4000	42.21	6	4	9.22	2	10.31			1	0.40			200	6.62	6	1.95	70.71
15	Sinthalakarai tank	1800	14.14	3	3	6.97					1	15.08					3	0.98	37.17
16	Padarnthapuli Tank	1180	7.33	2	2	4.77					1	6.58					2	0.67	19.35
17	T.Puthupattti Tank	2250	28.16	2	2	4.77					1	10.63					2	0.67	44.23
18	Arunkulam Tank	1500	9.84	2	2	4.43					1	4.16					2	0.67	19.10
19	M.Jegaveerapuram tank	2150	12.51	3		0	3	12.52			1	5.69					3	1.02	31.74
20	Vilathikulam Tank	3650	13.49	3	3	7.34									100	3.53	2	0.68	25.04
21	Thathaneri Tank	5883	26.12	5		0	2	6.77			0	0			200	7.03	3	1.02	40.94
22	Melmandai Tank	8168	36.66	3	0	0	2	8.34			1	0.4					2	0.68	46.08
	Package 2	37331	233.9	35	20	46.81	10	42.23	1	10.80	9	55	0	0	500	17.2	30		415.88
	Total	49891	306.5	62	32	64.73	19	75.21	1	10.8	20	118.19	2	63.86	500	17.18	57.00	14.41	670.88
											(2								
											62								

I - TANK COMPONENT

SIN	lo	Component	Qty		Amount in Lakhs
I		Tank Bund Improvement			
		Earthwork for bund, Retaining wall, Model Section, Steps	49891	m	306.50
II		Improvement to Sluices			
1		Reconstruction			
	а	Tower Head	11	nos	37.15
	b	Wing Wall	8	nos	30.79
2		Repair			
	а	Tower Head	6	nos	20.24
	b	Wing Wall	26	nos	41.79
3		Well syphon			
Ш		Improvements to Weir			
1		Reconstruction	1	no	9.90
2		Repair	18	nos	110.72
IV		Shutter Arrangement			
1		Sluice			
	а	SG Plug	41	nos	9.97
	b	SG Shutter	5	nos	1.70
2		Weir			
	а	SG Shutter in scour vents	9	Nos	6.67
3		Anicut			
		Anicut shutter			
		Head sluice shutter	13	Nos	9.12
V		Supply Channel Improvement			
1	а	Earthwork for bund			
2	b	Retaining Wall	500	m	17.18
VI		River Training			
1		Anicut			
	а	Repair	2	nos	54.74
VII		In Tank Bed			
		Measuring Devices	57	Nos	14.41
		Total cost of Civil Works			670.88
IX		Environmental Cell Activities			7.00
		Total Amount			677.88

II - NON TANK COMPONENT

NIL

(PACKAGE NO ;1) I – TANK COMPONENT

SI	No)	Component	Qty	1	Amount in Lakhs
I			Tank Bund Improvement			
			Earthwork for bund,Retaining wall,Model Section,Steps	12560	m	72.60
II			Improvement to Sluices			
	1		Reconstruction			
		а	Tower Head	9	nos	28.15
		b	Wing Wall			
	2		Repair			
		а	Tower Head	3	nos	9.65
		b	Wing Wall	9	nos	7.50
	3		Well syphon			
Ш			Improvements to Weir			
	1		Reconstruction	_	_	
	2		Repair	9	nos	56.55
IV			Shutter Arrangement			
	1		Sluice			
		а	SG Plug	18	Nos	5.60
		b	SG Shutter			
	2		Weir			
		а	SG Shutter in scour vents	9	nos	6.67
	3		Anicut			
			Anicut shutter			
			Head sluice shutter	13	nos	9.12
V			Supply Channel Improvement			
	1	а	Earthwork for bund	-	-	-
	2	b	Retaining Wall	-	-	-
VI			River Training			
	1		Anicut			
		а	Repair	2	nos	54.74
VII			In Tank Bed			
VIII		а	Add Provisions for Measuring devices such as V.notches (27nos)	27	Nos	4.42
			Total cost of Cilvil Works			255.00
			Total Amount			255.00

II - NON TANK COMPONENT

COST NIL

(PACKAGE 2) I – TANK COMPONENT

SI No	0	Component	Qty		Amount in Lakhs
		Tank Bund Improvement			
		Earthwork for bund, Retaining wall, Model Section, Steps	37331	m	233.90
II		Improvement to Sluices			
1		Reconstruction			
	а	Tower Head	2	Nos	9.00
	b	Wing Wall	8	nos	30.79
2		Repair			
	а	Tower Head	3	nos	10.59
	b	Wing Wall	17	nos	34.29
3		Well syphon			
III		Improvements to Weir			
1		Reconstruction	1	No	9.90
2		Repair	7	nos	54.17
IV		Shutter Arrangement			
1		Sluice			
	а	SG Plug	23	Nos	4.37
	b	SG Shutter			
2		Weir			
	а	SG Shutter in scour vents	5	Nos	1.70
3		Anicut			
		Anicut shutter			
		Head sluice shutter			
V		Supply Channel Improvement			
1	а	Earthwork for bund			
2	b	Retaining Wall	500	М	17.18
VI		River Training			
1		Anicut			
	а	Repair			
VII		In Tank Bed			
		Measuring devices			9.99
		Total cost of Cilvil Works			415.88
		Total Amount			415.88

II - NON TANK COMPONENT

NIL

B.WRO COST TABLE

SI.No	Description of Work	Description of Work Quantity Amount in Lakhs		
1. Tanl	Component			
1	Strengthening Tank bund	49891 M	306.50	
2	Repairs to sluices	51 Nos	154.35	
3	Repairs to Weir	19 Nos	128.99	
4	Repairs to Anicut	2 Nos	63.86	
5	Rehabilitation of Supply	500M	17.18	
	channels (Returning wall)			
	Sub total		670.88	
2.	Non Tank Component		NIL	
	Environment cell		7.00	
	Ground water		Nil	
	Total		677.88	

C. (PHYSICAL AND FINANCIAL PROGRAM)

SI.	Description	ΙY	ear	ΠY	ear	Total		
No		Quantity	Amount in Lakhs	Quantity	Amount in Lakhs	Quantity	Amoun t in Lakhs	
1	Strengthening	34925	215.00	14966	91.50	49891	306.50	
	Tank bund							
2	Repairs to	36	110.00	15	44.35	51	154.35	
	sluices							
3	Repairs to Weir	19	128.99	-	-	19 Nos	128.99	
4	Repairs to	2	63.86	-	-	2 Nos	63.86	
	Anicut							
5	Rehabilitation	500	17.18	-	-	500m	17.18	
	of Supply							
	channels							
	Total		535.03		135.85		670.88	

VAIPPAR MAIN RIVER SUB BASIN- PACKAGE 1 Calculation of machineries Requirement

Hydraulic excavator &

4 Tippers / Lorries 6 Hours / Day

 $(4 No x 2 loads/ hour x 6 Hr x 4 m³/ trip) \\ For 1 month (20 Working days) \\ 20 x 192 m³ \\ 3840 m³/ month$

Total quantity of earth work 122590 m³

Working period for earth work 9 months +3 Months rainy season

Machinaries required for earth work:

1. Hydraulic excavator
2. Tippers / Lorries
3. Power roller
4. Vibrated compactor
5. Water lorries
- 4 nos

Mixer machine 2 m³ / hour For 6 hours / day 12 m³ / day

Total quantity of concrete 4280 m³

Mixer machine required 7 Nos for 11 days / month -- 9 months

Material conveyence Tippers / Lorries

Cement 10 mt / Trip 1 trip / day 10 mt / day

Sand 5.66 m³ / Trip 2 trips / day 11.32m³ /day

Metal / stone 5.66 m³ / Trip 3 trips / day 16.98 m³ /day

Total quantity of cement 942 mt

Lorry required for conveyence 942 / 10 94 Lorries

Total quantity of sand 2429 m³

Lorry required for conveyence 2429 / 11.32 m³ 215 Lorries

Total quantity of metal 3852 m³

Lorry required for conveyence 3852 /16.98 m³ 227 Lorries

Total quantity of stone 1048 m³

Lorry required for conveyence 1048 /16.98 m³ 62 Lorries

Total quantity of Gravel 29 m³

Lorry required for conveyence 29 /16.98 m³ 2 Lorries

Total quantity of Steel 39.73 mt

Lorry required for conveyence 39.73 / 10 mt 4 Lorries
Total 604 Lorries

Tipper / Lorries for conveyance of materials 4 Nos for 10 days for 15 months

VAIPPAR MAIN RIVER SUB BASIN - PACKAGE 1 Construction Methodology

										- u.u.u.g.j				
SI	Descriptio n of Item					Wor	king Mon	ths			Ra	Rainy season	on	Total
No	II OI ItOIII	1	2	3	4	5	6	7	8	9	10	11	12	
	Earth work excavation													
1	Channel	-	-	-	-	-	-	-	-	-	-	-	-	
2	Bund	-	15323	15323	15323	15323	15323	15323	15323	15329	-	-	-	122590
3	Gravel	-	-	10	10	9	-	-	-	-	-	-	-	29
4	Foundation	789	789	789	789	789	789	789	789	793	-	-	-	7105
	Concrete													
5	M 7.5 grade	122	122	122	122	122	122	122	122	119	-	-	-	1095
6	M 10 grade	143	143	143	143	143	143	143	143	146	-	-	-	1290
7	M 15 grade	158	158	158	158	158	158	158	158	162	-	-	-	1426
8	M 20 grade	52	52	52	52	52	52	52	52	53	-	-	-	469
9	RR masonry	-	-	-	129	129	129	129	129	128	-	-	-	773
10	Rough stone	-	-	-	90	90	90	90	90	90	-	-	-	540
11	Plastering	-	-	-	177	177	177	177	177	177	-			1062
12	Pointing	-	-	-	ı	-	938	938	938	941	-	-	-	3755
13	Trimming	-	-	2568	2568	2568	2568	2568	2568	2570	-	-	-	17978

VAIPPAR MAIN RIVER SUB BASIN - PACKAGE NO 1

REQUIREMENT OF EQUIPMENTS AND MATERIALS															
		EQU	JIPMENTS	REQU	JIRED IN	NUMBERS	3			MAT	ERIAL R	EQUIRE	D		
PACKAGE NUMBER	HYDRAULIC EXCAVATOR	POWER ROLLER	VIBRATED COMPACTOR	TIPPER / LORRY	WATER LORRY	CONCRETE MIXER MACHINE	CONCRETE VIBRATOR	CEMENT IN M.T.	SAND IN m3	STEEL IN M.T.	METAL 40MM IN m3	METAL 20MM IN m3	RR IN m3	GRAVEL IN m3	FUEL
	4	4	4	15	4	7	4	942	2429	39.73	2321	1531	1048	29	

VAIPPAR MAIN RIVER SUB BASIN- PACKAGE 2 Calculation of machineries Requirement

Hydraulic excavator &

4 Tippers / Lorries 6 Hours / Day

(4 No x 2 loads/ hour x 6 Hr x 4 m³/ trip)

For 1 month (20 Working days)

20 x 192 m³

3840 m³/ month

Total quantity of earth work 311626 m³

Working period for earth work 15 mon ths + 3 Months rainy season

Machinaries required for earth work :

1. Hydraulic excavator 2. Tippers / Lorries 2. Power roller - 6 nos - 6 nos

4. Vibrated compactor - 6 nos
5. Water lorries - 6 nos

 $\begin{tabular}{lll} \textbf{Mixer machine} & 2 \ m^3 \ / \ hour & For 6 \ hours \ / \ day & 12 \ m^3 \ / \ day & \\ \end{tabular}$

Total quantity of concrete 5026 m³

Mixer machine required 3 Nos for 11 days / month -- 15 months

Material conveyence Tippers/ Lorries

Cement 10 mt / Trip 1 trip / day 10 mt / day

Sand $5.66 \, \text{m}^3 \, / \, \text{Trip}$ $2 \, \text{trips} \, / \, \text{day}$ $11.32 \, \text{m}^3 \, / \, \text{day}$

Metal / stone 5.66 m³ / Trip 3 trips / day 16.98 m³ /day

Total quantity of cement 2460 mt

Lorry required for conveyence 2460 / 10 mt 246 Lorries

Total quantity of sand 2959 m³

Lorry required for conveyence 2959 / 11.32 m³ 261 Lorries

Total quantity of metal 4523.4 m³

Lorry required for conveyence 4523.4 /16.98 m³ 266 Lorries

Total quantity of stone 490 m³

Lorry required for conveyence 490 /16.98 m³ 29 Lorries

Total quantity of Gravel 261 m³

Lorry required for conveyence 261 / 16.98 m³ 16 Lorries

Total quantity of Steel 32.5 mt

Lorry required for conveyence 32.5 / 10 mt 3 Lorries
Total 821 Lorries

Tipper / Lorries for conveyance of materials 6 Nos for 10 days for 15 months

VAIPPAR MAIN RIVER SUB BASIN - PACKAGE 2

Construction Methodology

	Description								king Mo		<u> </u>						Ra	iny seas	on	
SI	of Item	1	2	3	4	5	6	7	8	9	10	11	12	13	14	15	16	17	18	Total
No	Earth work excavation																			
1	Channel	-	-	-	-	-	-	-	-	-	-	-	-	-	-	-	-	-	-	-
2	Bund	20600	20600	20600	20600	20600	20600	20600	20600	20600	20600	20600	20600	13400	9826	-	-	-	-	311626
3	Gravel	-	-	20	20	20	20	20	20	20	20	20	20	20	20	21	-	-	-	261
4	Foundation	1100	1100	1100	1100	1100	1100	1100	1100	1100	1100	1100	933	-	-	-	-	-	-	13033
	Concrete																			
5	M 7.5 grade	95	95	95	95	95	95	95	95	95	95	95	95	95	95	100	-	-	-	1430
6	M 10 grade	205	205	205	205	205	205	205	205	205	205	205	205	205	205	211	-	-	-	3081
7	M 20 grade	34	34	34	34	34	34	34	34	34	34	34	34	34	34	39	-	-	-	515
8	Random rubble masonry	-	-	74	74	74	74	74	74	74	74	74	74	74	74	76	-	•	-	964
9	Rough stone	-	-	55	55	55	55	55	55	55	55	55	55	55	55	50	-	-	-	710
10	Plastering	-	-	137	137	137	137	137	137	137	137	137	137	137	137	128	-	-	-	1772
11	Turfing	-	16400	16400	16400	16400	16400	16400	16400	16400	16400	16400	16400	16400	16400	16360	-	-	-	229560
12	Trimming	-	9400	9400	9400	9400	9400	9400	9400	9400	9400	9400	9400	9400	9400	8917	-	-	-	131117

VAIPPAR MAIN RIVER SUB BASIN - PACKAGE NO 2

REQUIREMENT OF EQUIPMENTS AND MATERIALS

		EQUIPMENTS REQUIRED IN NUMBERS					MATERIAL REQUIRED								
PACKAGE NUMBER	HYDRAULIC EXCAVATOR	POWER ROLLER	VIBRATED COMPACTOR	TIPPER / LORRY	WATER LORRY	CONCRETE MIXER MACHINE	CONCRETE VIBRATOR	CEMENT IN M.T.	SAND IN m3	STEEL IN M.T.	METAL 40MM IN m3	METAL 20MM IN m3	RR IN m3	GRAVEL IN m3	FUEL
	6	6	6	24	6	3	3	2460	2959	32.5	2930	2525	964	261	

TANK DETAILS WITH FREE BOARD PROVIDED VAIPPAR MAIN RIVER – SUB BASIN

ISI.	Name of the Tork	Maximum	Free	Board	Length of
No.	Name of the Tank	Height of Bund	Provided previously	Provided now	Bund (m)
1	Vembakottai Tank	3.94	1.00	1.5	4420
2	Pandian Tank	4.19	0.91	1.5	2310
3	Alagapuri Tank	2.8	1.00	1.25	1463
4	O.Mettupatti Tank	2.4	1.00	1.25	1650
5	Pethureddipatti Tank	1.9	1.00	1.25	1000
6	Subramaniyapuram Tank	2.1	1.00	1.25	1650
7	Kollapatti Periyakulam	3.95	1.00	1.5	4650
8	Nenmeni tank	4.25	1.00	1.5	5500
9	Mudithalai Tank	3.65	1.00	1.5	3100
10	Ayyampatti Tank	3.2	1.00	1.5	3400
11	Padarthapuli	3.00m	0.90	1.25	1180
12	T.Pudupatti	4.20m	1.30	1.50	2250
13	Arunkulam	3.50m	1.00	1.50	1500
14	Melmandai	2.60	0.90	1.25	8168
15	Thathaneri	3.63	1.50	1.50	5883
16	M.Jegaveerapuram	2.70	1.00	1.25	2150
17	Vilathikulam	3.75	0.90	1.50	3650
18	Arunachalapuram	3.40	0.90	1.50	2200
19	Nambipuram	6.355	1.25	1.50	4000
20	Sindhalakkarai	4.260	0.95	1.50	1800
21	Keelnattukurichi	3.710	0.60	1.50	3400
22	Vadamalapuram	2.500	0.90	1.25	1150

Note:-

- 1) For height of bund up to 3.0 m Free board is 1.25m
- 2) For height of bund more than 3.0m Free board is $1.50\ m$

AWARENESS CREATION PROGRAMME IN SINDALAKARAI VILLAGE ON $26.01.09\,$



VAIPPAR MAIN RIVER SUB BASIN --- WALKTHROUGH SURVEY

AYYAMPATTI TANK - DISCUSSION WITH FARMERS -- 30.12.2008



NENMENI TANK - DISCUSSION WITH FARMERS --- 30.12.2008




MUDITHALAI TANK --DISCUSSION WITH FARMERS -- 30.12.2008



PETHUREDDIPATTI TANK DISCUSSION WITH FARMERS -- 30.12.2008







VILATHIKULAM TANK - DISCUSSION WITH FARMERS 3.12.2008



PADARNDHAPULI TANK-- DISCUSSION WITH FARMERS-- 2.12.2008



ARUNKULAMI TANK-- DISCUSSION WITH FARMERS—2.12.2008



M.JEGAVERAPURAM TANK - DISCUSSION WITH FARMERS—3.12.2008



NAMBIPURAM TANK - DISCUSSION WITH FARMERS - 4.12.2008




KEELANATTUKURICHI VILLAGE - DISCUSSION WITH FARMERS-4.12.2008



T.PUDUPATTI VILLAGE – DISCUSSION WITH FARMERS-2.12.2008



SINDALAKARAI TANK - DISCUSSION WITH FARMERS-4.12.2008



AYAN VADAMALAPURAM TANK - DISCUSSION WITH FARMERS-4.12.2008



THATHANERI VILLAGE - DISCUSSION WITH FARMERS—3.12.2008



ARUNACHALAPURAM TANK - DISCUSSION WITH FARMERS-4.12.2008










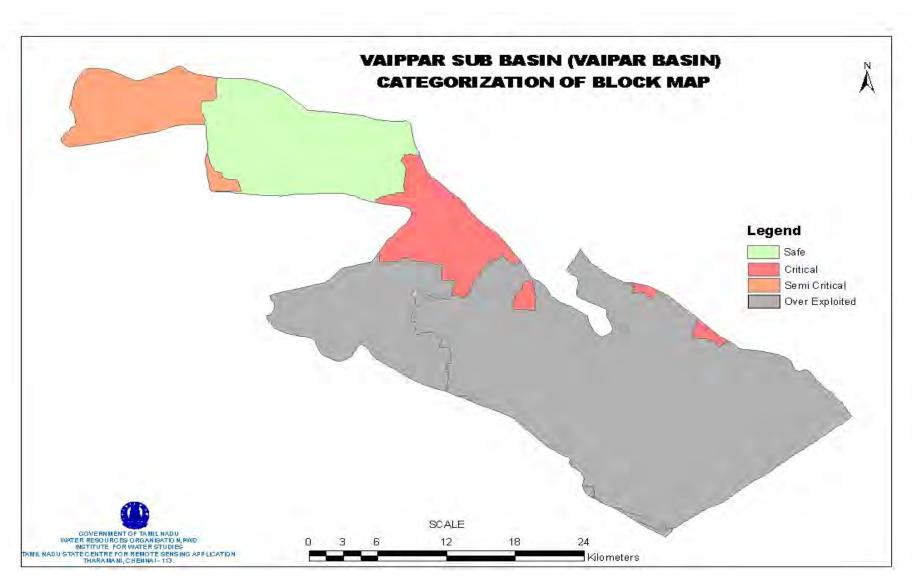


VILATHIKULAM TANK—HEAD SLUICE

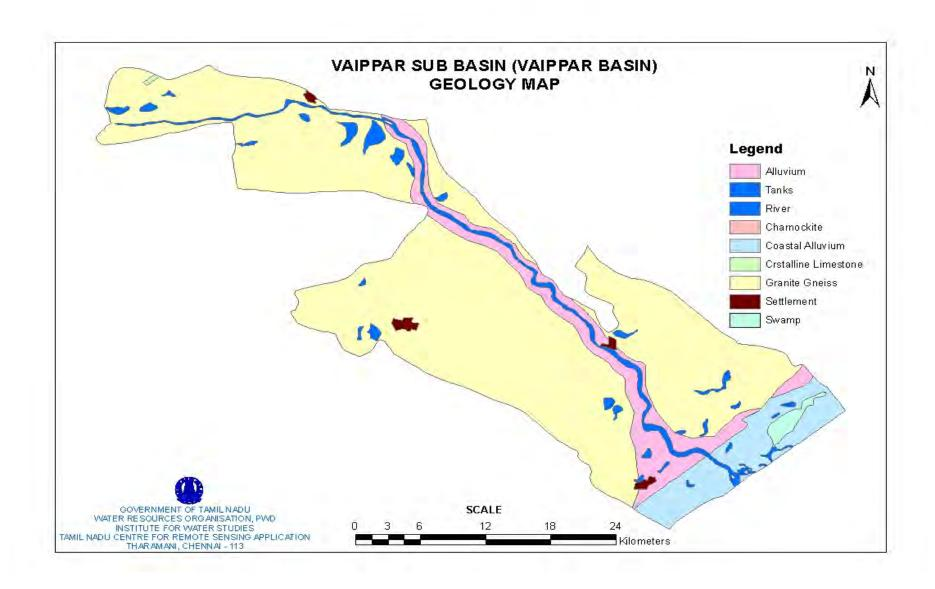


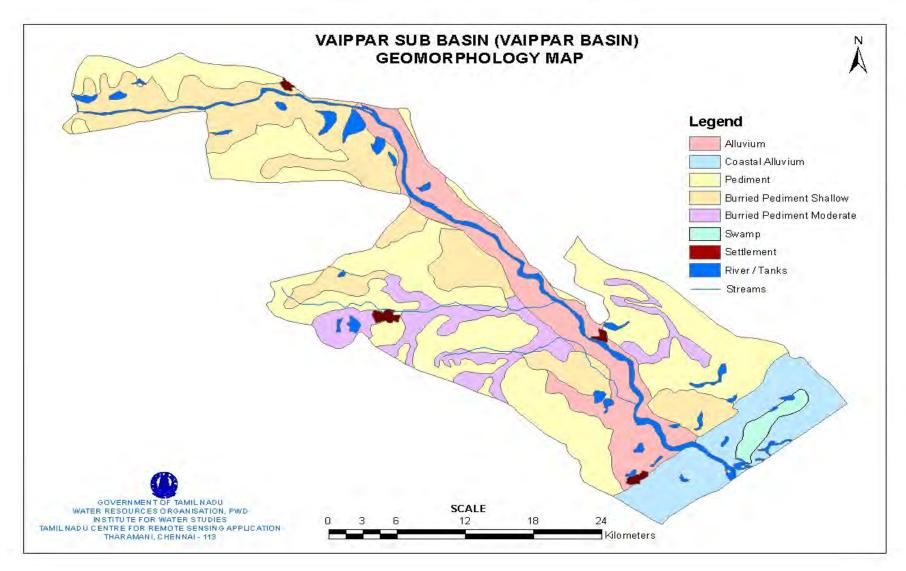


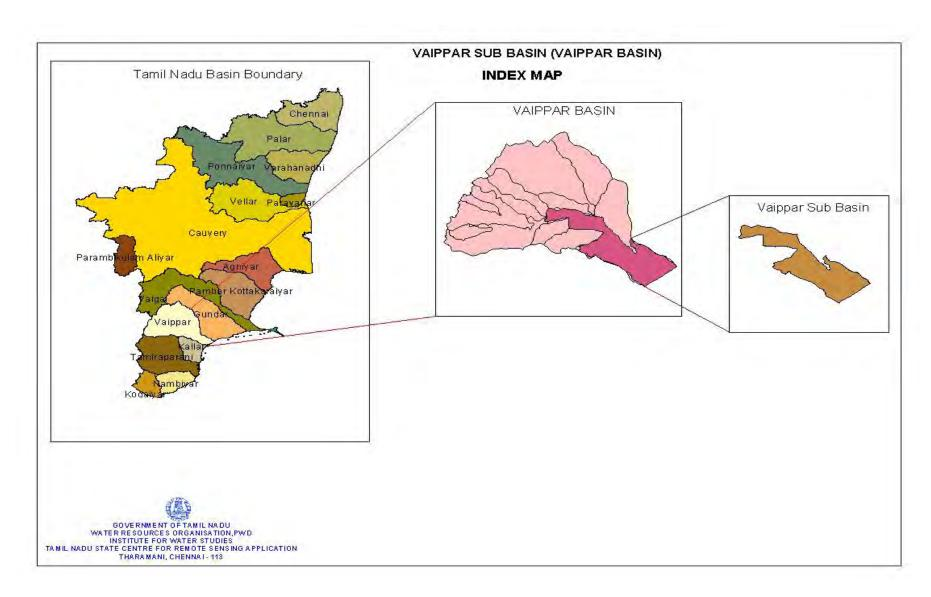


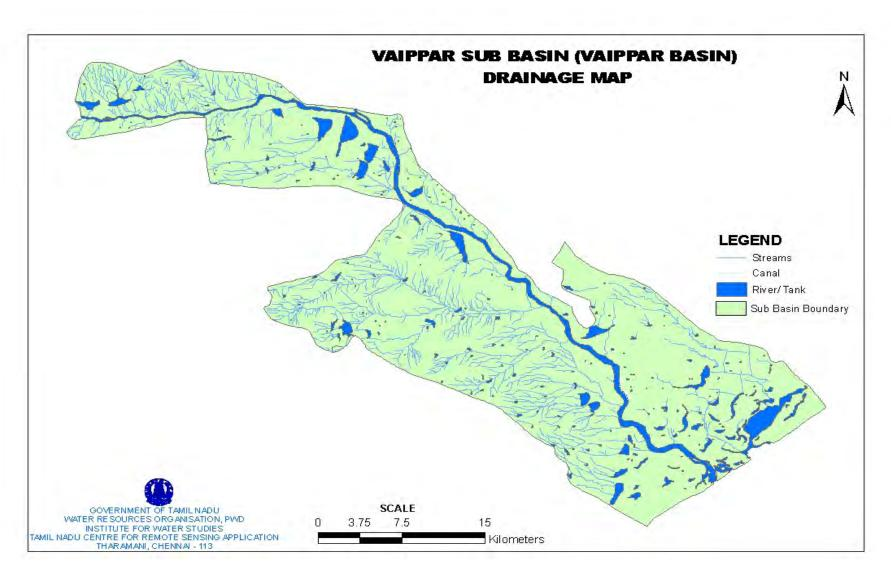


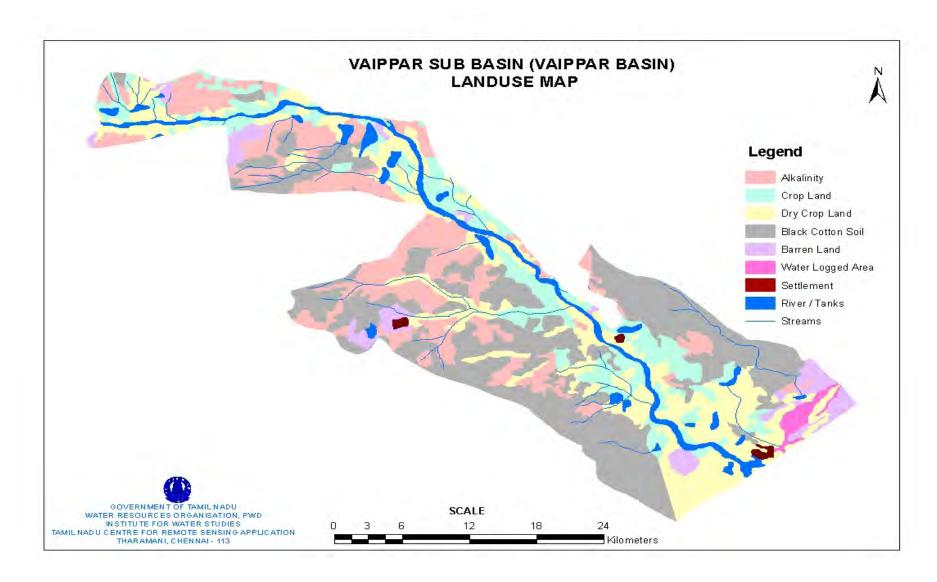


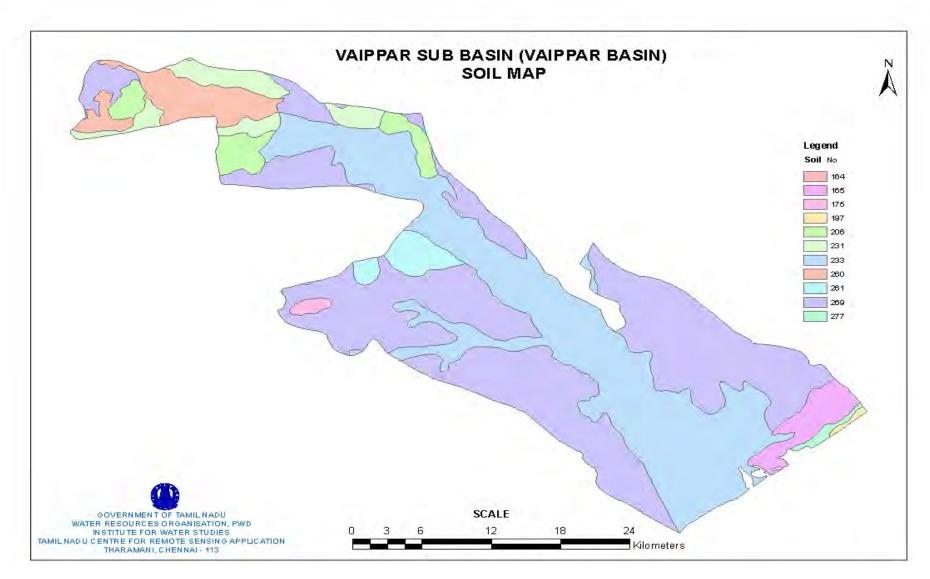


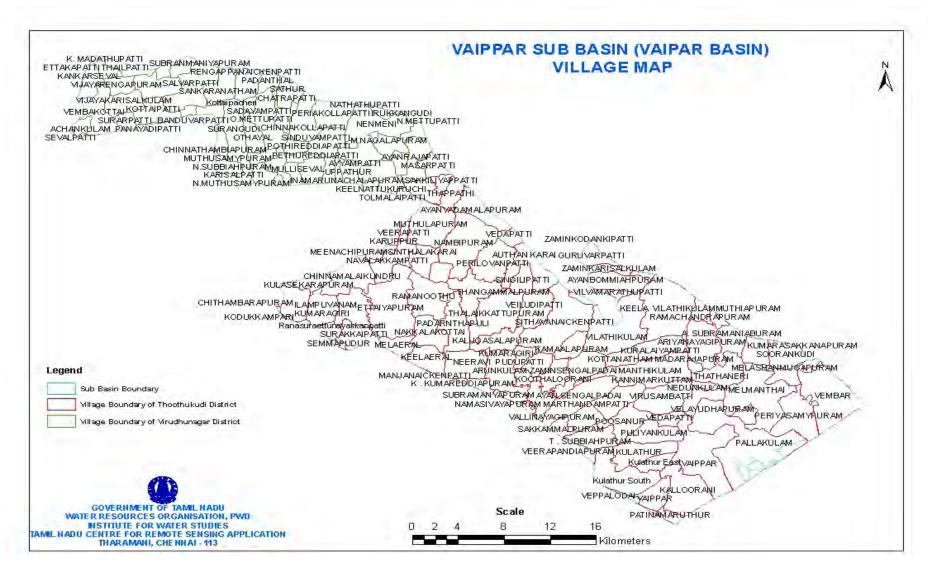















INDEX

S1. No	Details	Sheet no
1	Environmental Component in Vaippar sub basin	
2	Tanks affected by Aquatic weeds (Annexure-I)	
3	Domestic sewage inlet (Annexure-II)	
4	List of industries (Annexure-III)	
5	Estimate report	
6	Detailed estimate	
7	Abstract estimate	
8	Baseline data collection Proforma	
9	Vaippar sub basin map	

IAMWARM Project

(Environmental Component in Vaippar Sub basin)

Name of the River Basin	Vaippar River Basin
Name of Sub basin	Vaippar Sub basin
Name of WUA	To be formed
Name of Division	The Executive Engineer, PWD-WRO., Vaippar Basin division, Virudhunagar.
Name of Sub division	 The Assistant Executive Engineer, PWD-WRO., Vaippar Basin Sub division, Virudhunagar. The Assistant Executive Engineer, PWD-WRO., Vaippar Basin Sub division, Vilathikulam.
District	1.Virudhunagar District 2.Thoothukudi District
Taluk	Virudhunagar District 1. Sivakasi Taluk 2. Sattur Taluk Thoothukudi District 3. Kovilpatti Taluk 3. Ettayapuram Taluk
Block	Virudhunagar District 1.Vembakottai Block 2.Sattur Block Thoothukudi District 3. Kovilpatti Block 4.Pudur Block
I) Name of tank severely affected by Aquatic weeds	Enclosed Annexure - I
II) Domestic Sewage	Enclosed Annexure - II
III) Municipal solid Waste	
IV) Industries	Enclosed Annexure - III
V) Water quality status	The surface water samples were collected and tested periodically by the Environmental Cell Division, Madurai The surface water quality is generally good in this sub basin, low in TDS (< 0.5gms/cm), chloride is medium to hard (temporary) and alkaline in nature. All the streams and tanks are complied with drinking and irrigation quality standards.

ii) Ground water

The ground water samples were collected from open walls and bore wells located at Vembakottai, Meenakshipuram, Chelliahpuram, Sattur, N.Mettupatti, Subramaniapuram, Ettayapuram, Kulathur, Marthandampati, Kalugachalapuram, Melakaranthai, Nagalapuram, T.Muthulapuram, T.Duraisamypuram, Arungulam, Kulathur therku, Padarnthapuli, Vilathilkuam and tested periodically by the Geo chemical laboratory, Madurai. The water analysis data indicate that the shallow ground water quality in the Vaippar sub basin is moderately suitable for drinking and irrigation purposes as the parameters like electrical conductivity, chloride, sulphate, hardness and fluorides values are all found to be with in the permissible limits. The excess nitrate content is present in 1 or 2 places. As excessive nitrate values are not persistently present in the ground water, the nitrate pollution has not taken place in this sub basin.

ANNEXURE – I

Tanks affected by Aquatic weeds

Sl.	Name of tank	Name of village	Ayacut	Type of weed
No			in Ha	
1	Vembakottai tank	Vembakottai	85.89	Prosopis Julie flora
2	Pandiyan tank	Vijayakarisalkulam	49.35	Prosopis Julie flora
3	Alagapuri tank	Alagapuri	47.79	Prosopis Julie flora
4	O.Mettupatti tank	O.Mettupatti	55.27	Prosopis Julie flora
5	Pethureddiyapatti tank	Pethureddiyapatti	47.88	Prosopis Julie flora
6	Subramaniyapuram tank	Subramaniyapuram	44.15	Prosopis Julie flora
7	Ayyampatti tank	Ayyampatti	137.70	Prosopis Julie flora
8	Mudithalai tank	Mudithalai	46.17	Prosopis Julie flora
9	Periyagollapatti big tank	Periyagollapatti	239.36	Prosopis Julie flora
10	Nenmeni tank	Nenmeni	169.70	Prosopis Julie flora
11	T.Pudupatti tank	T.Pudupatti	566.72	Prosopis Julie flora
12	Meenakshipuram tank	Meenakshipuram	55.66	Ipomoea cornea
13	Sindalakarai Tank	Sindalakarai	102.41	Water hyacinth& Ipomoea cornea
14	Arunachalapuram Tank	Arunachalapuram	70.84	Prosopis Julie flora
15	Arunkulam tank	Arunkulam	48.17	Prosopis Julie flora
16	Ayyan Karisalkulam Tank	Ayyan Karisalkulam	57.48	Prosopis Julie flora
17	Boothalapuram Tank	Boothalapuram	117.41	Prosopis Julie flora
18	M. Jagaveerapuram Tank	K.Kumarapuram	166.13	Prosopis Julie flora
19	Mavilodai Tank	Mavilodai	176.08	Prosopis Julie flora
20	Mavilpatti Tank	Mavilpatti	103.66	Prosopis Julie flora
21	Melmandai Tank	Melmandai	194.30	Prosopis Julie flora

22	Nambipuram Tank	Nambipuram	299.27	Prosopis Julie
23	Padarthapuli Tank	Padarthapuli	53.91	flora Prosopis Julie flora
24	Perayakudi Tank	Perayakudi	76.91	Prosopis Julie flora
25	Ramachandrapuram Tank	Ramachandrapuram	176.89	Prosopis Julie flora
26	Thatanaeri Tank	Thatanaeri	404.80	Prosopis Julie flora
27	Vilathikulam Peria Eri	Vilathikulam	83.38	Water hyacinth& Ipomoea cornea
			3677.23	•

ANNEXURE-II

Domestic Sewage Inlet

Sl.	Name of Town / Village	Name of water bodies in to which the sewage is
No		discharged
1	Sattur	Part of untreated sewage of Sattur municipality is let in to the Vaippar river.
2	Vilathikulam	Part of untreated sewage of Vilathikulam town panchayat is let in to the Vaippar river.
3	Vilathikulam	Part of untreated sewage of Vilathikulam panchayat is let in to the Vilathikulam tank

ANNEXURE – III List of Industries

Sl. No	Name and Address of the industries	Туре	Category
1	Sattur taluk Mercury Cloride (P) Ltd.,	Chemical	Red/Small
	69, Kovilpatti main Road, Sattur.		
2	Somasundaram Chemicals, 90, Patel Road, Chatrapatti.	Chemical	Red/Small
3	Yellow Chemicals (P) Ltd., 172, Vannankottai Road, Sattur.	Chemical.	Red/Small
4	Sri Thanga Vinayaga Industry, 90, Nataraja Theatre Road, Sattur.	Match	Red/Small
5	Aruna Match Industries,Padandal.	Match	Red/Small
6	Dhamayanthi Match Factory, Sattur.	Match	Red/Small
7	Crown Match Works, Othyl.	Match	Red/Small
8	The Pioneer Match Works, Vannarapet Road, Sattur.	Match	Red/Small
9	Sandard Fire Works (P) Ltd., Surarpatti.	Match	Red/Small
10	Vinobha Granites, RS.NO.270/3, 270/2, Chinnakollapatti.	Granites	Red/Small
11	Emerald Textiles P Ltd., Manipparaipatti.	Spinning	Orange/Medium
12	Sri Umayambigai Mills Ltd., Sattur.	Spinning	Orange/Small
13	TNSTC Ltd., Madurai Division, Sattur.	Engineering	Orange/Small
14	Venkateshwara Card Board, Sattur.	Pulp & Paper	Orange/Small
15	Alagiri Card Board, 31, Jothi Nagar 1st Street, Kovilpatti, Sattur.	Pulp & Paper	Orange/Small
16	Sri Ganesh Blue Metals, RS No. 100/1, Sevalpatti.	Stone crusher	Orange/Small
17	Sri Venkateshwara Paper Boards, Sattur.	Paper & Board	Orange/Small
18	Karuppusamy Quarry, Sattur.	Stone Crusher	Orange/Small
19	Chinna Karuppusamy Quarry, Nallmanickenpatti.	Stone Crusher	Orange/Small
20	Valli Garments (P) Ltd., N. Subbiahpuram.	Dry Garments	Green/Medium

	T		
21	Sivakasi Taluk	Fire Works.	Red/Small
	Sri Palanimurugan Fire Works,		
	Vembakottai		
22	Baby Fire Works, Salvarpatti.	Fire Works.	Red/Small
23	Meenambigai Match Industries,	Match	Red/Small
	104/2-A, Vadamalapuram		
24	Geetha Fire Works Factory,	Fire Works	Red/Small
	Vembakottai		
25	Vigneshwara Fire Works,	Fire Works	Red/Small
	Vembakottai.		
26	Hari Narayana Fire Works,	Fire Works	Red/Small
	Vembakottai.		
27	Sri Murugavel Fire Works Factory,	Fire Works	Red/Small
	Surarpatti.		
28	Anil Fire Works Factory,	Fire Works	Red/Small
-0	RS 1/2, Surapatti.		ALV WILLIAM
29	Kovilpatti Taluk	Match Units	Red/Small
2)	Antony Match Industries, Kadalayur	1 Tracei Onics	ixu/Sillali
20		M-4-1 II .*4	D - 1/C - 11
30	Mahesh Match Works, Kadalayur.	Match Units	Red/Small
31	Ettayapuram Taluk	Chemicals	Red/Small
	Kristal Chemicals, Ramanoothu.		
32	Prabhat Match Factory, W/13-27,	Match Unit	Red/Small
	Villathikulam Road, Ettayapuram.		
33	Kristal Chemical Industries, (Chrome	Chemicals	Red/Small
	Oxide Division) Ettayapuram .	Chemicais	rea sman
34		Hot mix	Red/Small
34	Mathucon Projects ltd,(Hot mix plant),	Hot mix	Ked/Sman
	Ettaiyapuram.		
35	Jeyam enterprises, Padarndapuli.	Match Unit	Red/Small
36	Bharathi Co.op Spinning Mills Ltd.,	Spinning	Orange/Large
	Ettayapuram.	Mills	- 3
37	SSD Spinning mills ltd,	Spinning	Orange/Large
"	Muthulapuram.	Mills	2 - m 8 v - 2 m - 8 v
38	Sri Murugan Blue metal, Ettayapuram.	Stone	Orange/Small
30	SIT MILL Ugan Diuc metal, Ettayapuram.	Crusher	Of ange/Small
20			0 10 11
39	Sri S.Subbiah & company, Ettayapuram.	Stone	Orange/Small
		Crusher	
40	Sugi blue metal, Ettayapuram.	Stone	Orange/Small
		Crusher	
41	Sri Murugan Industries, Muthulapuram,	Paper Board	Orange/Small
'.	~~~	I aper board	51 mig// 0 mini
42	Kovilnatti aa an mankating sasisty 14d	Manlast	Orango/Small
42	Kovilpatti co-op marketing society ltd,	Market	Orange/Small
	Ettaiayapuram		
43	Masanamoorthy textile mills,	Spinning	Orange/Small
	Ettayapuram.		
		l l	

44	Sri Murugan industries, Muthulapuram.	Spinning	Orange/Small	
45	Vilathikulam Taluk Prince Chemical Industry, Nagalapuram.	Chemicals	Red/Small	
46	Jeyashree Hospital, Vilathikulam.	Private Hospital	Red/Small	
47	RNS infrastructure ltd, Soorankudi.	Hot mix	Red/Small	
48	Pearl Chlorides Pvt. Ltd., Ramanoothu.	Chemicals	Red/Small	
49	Kristal chemical industries, Ramanoothu.	Chemicals	Red/Small	
50	Global Match Makers Pvt Ltd., Chithavanayaukaenpatty.	Match Unit	Red/Small	
51	Srinivasa Match Works, Nagalapuram.	Match Unit	Red/Small	
52	Saraswathi Match Works, Vilathikulam.	Match Unit	Red/Small	
53	Victory Match company, Vilathikulam.	Match Unit	Red/Small	
54	V.V minerals, Vaippar-I	Minerals	Red/Small	
55	V.V minerals, Vaippar-II	Minerals	Red/Small	
56	G.dos & co ltd (Premier salt works), Melmandai.	Salt Pan	Orange/ Large	
57	Aruppukkottai Shri Vijayalakshmi Textile, Sankaralingapuram,	Spinning	Orange/ Large	
58	Jegathambigai Mills Pvt Ltd., Sankaralingapuram.	Spinning	Orange/Large	
59	G.Doss & Co., (Premier Salt Works), Vaippar-I.	Salt Pan	Orange/Medium	
60	TNSTC (Madurai Division-II) Ltd., Vilathikulam.	Engineering	Orange/Small	
61	Sri Senthil Murugan Salt Works, Vaippar-I,	Salt Pan	Orange/Small	
62	Masanamoorthy Spinning Mill, Vilathikulam.	Spinning	Orange/Small	
63	Sri devi mills, Madhalapuram.	Spinning	Orange/Small	
64	RNS infrastructure ltd(Wet mix), Soorankudi	Wet mix	Orange/Small	
65	RNS infrastructure ltd, Soorankudi	Construction	Orange/Small	

Name of work :- Environmental Monitoring on Water and Soil quality and creating awareness & Updating of "Environmental and Social Assessment Report" for Vaippar Sub -Basin

Estimate Rs 7.00 Lakhs

ENVIRONMANTAL MANAGEMENT FRAME WORK

INRODUCTION

Under TNWRCP, with World Bank assistance, special emphasis was given for the first time in WRO, to assess the Environmental status and degradation caused for all River basins in Tamilnadu. An Environmental assessment study has been conducted by Environment Protection Training and Research Institute, Hyderabad and identifies the Environmental issues, social issues and remedial measures for Vaippar river basin as follows.

Environmental issues -Poor solid waste management

-Dye industry effluent

Social issues -Dry land agriculture

-Reduction in livestock

-Women empowerment-SHGs

-Prevalence of child labour

Remedial measures -Livestock services delivered and managed.

-Solid Waste management

The Environmental Cell of WRO assessed Environmental impact on the quality of Surface water, Ground water and Soil by collecting water & soil samples and testing them. Micro level Environmental Status Report for Vaippar River basin was prepared with the assistance of World Bank.

Also awareness programs and Workshops were conducted to create awareness on the Environmental issues and remedies among the Public, Farmers, Government Officials and NGO's. Seminars were conducted to find out new techniques and methods developed recently to solve Environmental problems.

Now under IAMWARM project, focus is at each sub basin level to identify and prioritize the requirements for improvements to storage structures, rehabilitation, new schemes for water harvest and diversification of crops. Any new schemes or rehabilitation of existing one, consideration of the Environmental issues pertaining to that area and remedial action to overcome the problems is must.

DESCRIPTION OF SUB BASIN

The basin is named after the major river Vaippar. But it is known as Nicabanadhi in the upper reaches. Only after the confluence of Deviar with Nichabanadhi the river is called as Vaippar. The river has got a well defined course below Vembakottai reservoir. It traverses through Sivakasi and Sattur taluks of Virudhunagar District, Ettayapuram and Vilathikulam taluks of Thoothukudi district. Arjunanadhi and Sinkottaiyar join on the left flank of the Vaippar river, while Vallampatti odai and Uppathur join on the right flank of the river. The river Vaippar finally empties into Gulf of Mannar near Vaippar village of Thoothukudi District.

At the confluence of Kayalkudiyar with Vaippar, Vembakottai reservoir has been constructed. The storage capacity of Vembakottai reservoir is 11.29 mcm to benefit an extent of 3279 ha of dry lands in Sivakasi and Sattur taluks. At the confluence of Arjunanadhi with Vaippar, Irukkankudi reservoir has been constructed. The capacity of this reservoir is 14.14 mcm to benefit an extent of 3787 ha of irrigated dry crops in Virudhunagar and Thoothukudi districts.

There are three anicuts across vaippar river. Sankaranatham anicut is the first anicut across Vaippar river just below Vembakottai reservoirs at the confluence of Vallampatti odai with Vaippar. The second anicut called Nenmeni anicut across this river near Nenmeni village in Sattur taluk is situated just about 2 km down stream of the Irrukkankudi reservoir. Athankarai anicut is the third and last anicut across Vaippar constructed below the confluence of Sinkottaiyar with Vaippar.

Sattur and Vilathikulam towns are located in this sub basin. This sub basin is a flat terrain with plain catchment area of 797 sq.km. The total ayacut is 3767.16 ha. Vilathikulam is the influencing rainfall station of this sub basin though Sivakasi, Sattur and Kovilpatti are the other rainfall stations.

ENVIRONMENTAL PROBLEMS:

The following environmental issues were identified in the Vaippar sub basin.

WATER WEEDS

Prosopis Julie flora, Ipomoea cornea and Water hyacinth were invaded the water bodies ie.tanks, channels and rivers. These plants are needed to be eliminated totally for conserving precious water resources. The details of tanks affected by water weeds are given in the annexure-I. The aquatic weed growth affect the carrying capacity of channel and storage capacity of tanks, damage the lining of the channel, decrease the water quality and increases the evapotranspiration.

INDUSTRIAL POLLUTION

The total number of industries located in the Vaippar sub basin is more than 80, which includes the industries like Spinning, Chemical, Paper, Hospital, Stone mining, Quarry, Engineering, Lime kiln, Stone crusher, etc, There is no highly polluting Red category Industries. Other important industries are listed out in the annexure – III.

All the industries have their own treatment plant and the treated effluent is used to irrigate their own farm land. Trade Effluent from these industries is being monitored periodically by TNPCB. Any improvement to minimize the effect of pollution will be dealt by the TNPCB.

SOLID WASTE DIPOSAL

The problem of Garbage collection and its disposal has assumed importance, in the context of rapid growth of population, Urbanization, industrial growth and development. There is no organized scientific method of disposal in all the Panchayats of this sub basin.

In Sattur municipality, about 7.50 MT of solid waste is collected and stored in heaps for manure conversion.

In Vilathikulam town panchayat, about 4.00 MT of solid waste is collected and dumped in the nearby open area without proper treatment.

In Ettayapuram town panchayat, about 3.52 MT of solid waste is collected and dumped in the nearby open area without proper treatment.

Under the Rural welfare funds a new scheme for Solid waster Management plan is under implementation. Under that scheme, collection tank for disposable and un-disposable garbage have been constructed. But in most of the Panchayats, recycling the waste and converting the solid waste into manure and production of energy is yet to come up.

SEWAGE DISPOSAL LET INTO WATER BODIES

During the field survey, it is found that in many locations, public sanitary complex have been constructed near riverbanks and banks of tanks. This leads to every possibility to contaminate the water sources. It is observed that the sewage is directly let into the Vaippar river at Sattur and Vilathikulam.

So creating awareness among the Presidents of the local bodies is must and to motivate them to adopt solid waste management and sewage management. Wherever required. Workshop including filed visits, exclusively for them is to be conducted under the IAM WARM project.

ACTIVITIES PROPOSED

To monitor the quality of water and soil and create database regarding the Environmental Status for this sub basin, this proposal has now been included with the following activities at sub basin level. The provisions and necessity are explained below.

I. MONITORING WATER AND SOIL QUALITY PROJECT WORKS

MONITORING

Water samples were collected at Vembakottai reservoir, Sattur, Irukkankudi, Athankarai anicut, Vilathikulam and Vaippar vilage and tested regularly from 2002. Continuance of collection and testing of water samples is essential as good and long range data will enable to understand the problem more precisely. Hence, now it is proposed to collect and test the water sample at the following points, for a period of three years so as to ascertain the Environmental impact on the quality of surface water of this sub basin. Water samples at the following five locations will be collected and tested once in 3 months for a period of three years so as to assess the environmental impact on the quality of surface water of this sub basin more precisely.

- 1. Sattur
- U/S of bridge bye-pass road.
- 2. Sattur
- D/S of Railway bridge.
- D/S of Irukkankudi.
- Irukkankudi
 Vilathikulam
- U/S of causeway in Vilathikulam-Thoothukudi road.
- Vilathikulam
- D/S of Vilathikulam.

In addition to the above identified locations, water samples will also be collected once in a year from tanks and nearby wells in three selected locations, where sewage is directly let into water bodies. These samples will be tested to asses the impact on the quality of surface and ground water.

Soil samples are also to be collected from one selected location to asses the impact on the quality of soil due various Environmental problems like use of chemical fertilizer and using the polluted water. Even from the same locations more number of samples at regular one-year interval has been collected and tested to determine precisely the impact on the degradation of the quality of the soil. Therefore testing of soil samples is essential. Soil samples thus collected will be tested in the Agricultural college.

Under this item following provisions have been made.

- 1. Testing charges for the water and soil samples.
- Provision for Conveyance, Purchase of Cans, bottles, chemicals, Documentation of water quality data, Driver salary and Computer operator

II.ENVIRONMENTAL AND SOCIAL KNOWLEDGE

Micro level Environmental Status Reports for Vaippar river basin have been prepared. In these reports Environmental problems and remedial measures have been documented at the basin level. Moreover Environmental and social assessment on river basins of Tamilnadu have been done by Environmental protection Training & Research Institute, Hydrabad. Based on these report and the data now proposed to be collected, Environmental and social assessment for each

sub basins are to be updated and documented in order to program further activities.

Under this item following provisions have been made.

- 1. Salary for supporting staff i.e. Technical assistant, Mazdoors,
- 2. Expert analysis and development reporting.

III.TRANSFER OF TECHNICAL KNOW HOW FOR SOLID WASTE AND WEED MANAGEMENT

Now new scheme for solid waste management is under implementation in all the Municipalities and Panchayats. Under this scheme, collection tank for disposable and non disposable garbage have been constructed in most of the local bodies. But, recycling the waste and converting the solid waste in to manure and production of energy from them are yet to come up.

Hence Demonstration and action programs are planned with user agencies are planned to transfer of technical know how for solid waste management and weed management.

IV.ENVIRONMENTAL AND SOCIAL AWARENESS CREATION

Awareness programs are necessary to create awareness among the public about environmental problems and the action to be taken by them to remove or reduce the impacts due to the environmental problems.

Hence, to create and motivate the people, awareness programs are to conducted in the villages where sewage is directly let in to the water bodies. It is also proposed to conduct awareness meeting in schools /institutions to cover the

following subjects in addition to placing stickers, tin sheets, and pamphlets containing message related to the following.

- Sanitation.
- Solid waste treatment.
- Sewage treatment and converting the same in to gas.
- Natural farming.
- Conversion of aquatic weeds in to manure etc.

As per the instructions of the environmental specialist Mr. Anupham Joshi, the following alterations are made in the proposal,

In addition to the above, pesticides test for water quality is added and test will be carried out for one location for once in a year.

Moreover, it is proposed to conduct field visits for environmental monitoring of project activities with respect to environmental safe guards.

It is proposed to study the impact due to project investments and hence, provisions for data collection and development reports have now been added.

Provision for preparing environmental atlas is now inserted in the context of marking all environmental and social issues with consultations of stake holders, line departments and NGOS.

MODE OF EXECUTION

All the works proposed are to be carried out by outsourcing through an educational institution / NGO's.

TOTAL COST

The total proposal cost works out to Rs. **7.00 Lakhs (Rupees Seven Lakhs only)**

Name of Work : - Environmental Monitoring on Water and Soil Quality and Creating Awareness & Updating of "Environmental and Social Assessment Report" for VAIPPAR SUBBASIN

Detailed Estimate

SI	Description of work	No	Measurements		Contents		
no			L	В	D		
I	Monitoring Water and Soil Quality, Project Works Monitoring						
	Water samples from river basins 5x3x3 =45 Nos						
	Water samples from tanks and wells collected once in six months 5x2x3 =30 Nos						
	Testing charges for water samples	75Nos				75 Nos	
2	Testing charges for water samples (pesticides) 2x3 =6 Nos	6 Nos				6 Nos	
3	Testing charges for Soil sample collected from polluted sites= 1 No / year x 3 years =3 Nos	3 Nos				3 Nos	
4	Hiring Jeep driver on service contract basis for the Department vehicle =2Manmonths/yearx3years=6 Man months	6 Man month s				6 Man months	
5	Conveyance, Purchase of Cans, bottles, chemicals and Documentation of water quality data, engaging Labour etc.,	3 years				3 years	
6	Provisions for field visits for environmental monitoring for project activities with respect to environmental safe guards	3 years				3years	
П	Environmental and Social knowledge base						
1	Village level data collection on Environmental and Social state regarding other impacts	30 Man months				30 Man month s	
2	Expert analysis and Development reporting on other impacts	LS				LS	
3	Impact studies due to project investments	15 Man Months				15 Man Months	
4	Expert analysis and Development reporting due to project investments	LS				LS	
III	Transfer of technical know how for Solid waste a	and Weed	manac	gemen	ıt		
1	Formation of Herbal gardens in Institutions	1 No				1 No	
2	Demonstration and Consultative meeting for eradication of weed by making manure	1 No				1 No	

IV	Environmental and Social Awareness creation		
1	Awareness propagation through Stickers, Tin sheets, Phamlets and Banners	3 years	3 years
2	Awarensss programe for public	2 Nos	2 Nos
3	Awareness meeting in Schools / Institutions	1 Nos	1Nos
4	Perparing and publishing Environmental atlas for the sub basin for the use of line departments\institutions for better management of sub basin.	L.S	L/S
5	Documentation of the entire activities, Up gradation of computer and accessories and purchase of Video films and stationeries	LS	LS
V	Variation in Rates and unforeseen items	LS	LS

Name of Work : - Environmental Monitoring on Water and Soil Quality and Creating Awareness & Updating of "Environmental and Social Assessment Report" for VAIPPAR SUBBASIN

Abstract Estimate

SI	Qty.	Description of work	Rate	Per	Amount	
no		(Rs)				
	Monitoring Water and Soil Quality Project Works Monitoring					
1	75 Nos	Testing charges for Water samples	1400	Each	105000	
2	6 Nos	Testing charges for Water samples (Pesticides)	12000	Each	72000	
3	3 Nos	Testing charges for Soil sample	7350	LS	22,050	
4	6 Man month s	Hiring Jeep driver on service contract basis	3500	1Man month	21,000	
5	3 Years	Conveyance, Purchase of Cans, bottles, chemicals and Documentation of water quality data	5000	Per year	15000	
6	3 Year	Provisions for field visits for environmental monitoring for project activities with respect to environmental safe guards	5000	Per Year	15000	
Ш	Environm	nental and Social knowledge base				
1	30 Man month s	Village level data collection on Environmental and Social state regarding other impacts	5000	1Man month s	150000	
2	LS	Expert analysis and Development reporting on other impacts	LS	LS	25,000	
3	15 Man month s	Impact studies due to project investments	5000	1Man month s	75000	
4	LS	Expert analysis and Development reporting due to project investments	LS	LS	15000	
Ш	Transfer	of technical know how for Solid waste a			ent	
1		Formation of Herbal gardens in Institutions	25000	1 Nos	25000	
2		Demonstration and Consultative meeting for eradication of weed by making manure	15000	1 Nos	15000	

SI	Qty.	Description of work	Rate	Per	Amount	
no		·	(Rs)			
IV	Environmental and Social Awareness creation					
1	3 years	Awareness propagation through Stickers, Tin sheets, Phamlets and Banners	1500	Per year	4500	
2	2 Nos	Awarensss programe for public	15000	Each	30,000	
3	1 No	Awareness meeting in Schools / Institutions	15000	Each	15000	
3	LS	Perparing and publishing Environmental atlas for the sub basin for the use of line departments\institutions for better management of sub basin	LS	LS	75000	
4	LS	Documentation of the entire activities, Up gradation of computer and accessories and purchase of Video films and stationeries	LS	LS	20,000	
V	LS	Variation in Rates and unforeseen items	LS	LS	450	
				Total	7,00,000	

(Rupees Seven Lakhs only)

